

ROCKWALL CITY COUNCIL REGULAR MEETING Monday, April 18, 2022 - 5:00 PM City Hall Council Chambers - 385 Goliad St., Rockwall, TX 75087

- I. Call Public Meeting to Order
- II. Executive Session.

The City of Rockwall City Council will Recess into Executive Session to discuss the following matter as authorized by Chapter 551 of the Texas Government Code:

- 1. Discussion regarding possible sale/purchase/lease of real property off of North Goliad Street pursuant to Section §551.072 (Real Property) and Section §551.071 (Consultation with Attorney)
- **2.** Discussion regarding possible abandonment of right-of-way in the vicinity of Downtown pursuant to Section §551.072 (Real Property) and Section §551.071 (Consultation with Attorney).
- **3.** Discussion regarding a 212 Development Agreement on land in the vicinity of Jeff Boyd Road and E. Cullins Road pursuant to Section §551.072 (Real Property) and Section §551.071 (Consultation with Attorney).
- **4.** Discussion regarding legal advice associated with The Shores on Lake Ray Hubbard homeowners association (HOA) regulations, pursuant to Section 551.071 (Consultation with Attorney)
- **5.** Discussion regarding legal advice associated with Construction Service Contract for IH30 Flag Pole project pursuant to Section 551.071 (Consultation with Attorney)
- **6.** Discussion regarding (re)appointments to city regulatory boards and commissions, pursuant to Section, §551.074 (Personnel Matters)
- **7.** Discussion regarding Economic Development prospects, projects, and/or incentives pursuant to Section 551.087 (Economic Development).
- III. Adjourn Executive Session
- IV. Reconvene Public Meeting (6:00 P.M.)
- V. Invocation and Pledge of Allegiance Mayor Fowler
- VI. Proclamations / Awards / Recognitions
 - 1. National Day of Prayer
- VII. Open Forum

This is a time for anyone to address the Council and public on any topic not already listed on the agenda or set for a public hearing. Per Council policy, public comments should be limited to three minutes out of respect for other citizens' time. If you have a topic that warrants longer time, please contact the City Secretary at kteague@rockwall.com to be placed on the Agenda during the "Appointment Items" portion of the meeting. This will allow your topic to be provided sufficient time for discussion and will permit proper notice to be given to the public. On topics raised during Open Forum, please know Council is not permitted to respond to your comments during the meeting since the topic has not been specifically listed on the agenda (the Texas Open Meetings Act requires that topics of discussion/deliberation be posted on an agenda not less than 72 hours in advance of the Council meeting). This, in part, is so that other citizens who may have the same concern may also be involved in the discussion.

- VIII. Take any Action as a Result of Executive Session
 - IX. Consent Agenda

These agenda items are routine/administrative in nature, have previously been discussed at a prior City Council meeting, and/or they do not warrant Council deliberation. If you would like to discuss one of these items, please let the City Secretary know before the meeting starts so that you may speak during "Open Forum."

- 1. Consider approval of the minutes from the April 4, 2022 regular City Council meeting, and take any action necessary.
- 2. Consider approval for the construction of the Fannin Street Light Replacement Project in the amount of \$76,750 performed by Riggins Moreland Engineering, Inc. to be funded from the Special Revenue Fund, and take any action necessary
- **3.** Consider a request by Bowen Hendrix of DuWest Realty, LLC for the approval of an *Alternative Tree Mitigation Settlement Agreement* in association with an approved site plan for two (2) *Restaurant/Retail Buildings* on an 8.63-acre portion of a larger 36.428-acre tract of land identified as Tract 3 of the S. King Survey, Abstract No. 131, City of Rockwall, Rockwall County, Texas, being zoned Planned Development District 70 (PD-70) for limited General Retail (GR) District land uses, situated within the North SH-205 Overlay (*N. SH-205 OV*) District, generally located at the northeast corner of the intersection of E. Quail Run Road and N. Goliad Street [\$H-205], and take any action necessary.
- **4.** Discuss and consider a bid award to Riverstone Fence for new fencing at Lakeview and Dalton Lift Station sites, and authorize the City Manager to execute the contract in an amount not to exceed \$72,400 to be funded out of the Water Sewer fund, and take any action necessary.
- 5. Discuss and consider a bid award for asphalt pavement micro-surfacing services and authorize the City Manager to execute a contract with Intermountain Slurry Seal Inc. in an amount not to exceed \$185,000 to be funded out of the General Fund, Streets and Drainage construction budget, and take any action necessary.
- **6.** Discuss and consider a bid award for concrete pavement repair services and authorize the City Manager to execute a contract with Medrano Enterprises in an amount not to exceed \$900,000 to be funded out of the General Fund, Streets and Drainage construction budget, and take any action necessary.
- 7. Consider approval of an emergency repair of the sanitary sewer line along Williams Street (State Highway 66) in the amount of \$127,002.30 performed by No-Digtec, LLC to be funded out of the Water and Sewer Fund, Wastewater Operations Budget, and take any action necessary.
- 8. **Z2022-010** Consider a request by Ryan Joyce on Michael Joyce Properties on behalf of Mike Peoples for the approval of an **ordinance** for a *Zoning Change* from an Agricultural (AG) District to a Planned Development District for Single-Family 10 (SF-10) District land uses on a 93.97-acre tract of land identified as Tract 4-01 of the M. B. Jones Survey, Abstract No. 122, City of Rockwall, Rockwall County, Texas, zoned Agricultural (AG) District, situated within the SH-66 Overlay (SH-66 OV) District, addressed as 1936 SH-66, and take any action necessary **(2nd Reading)**.

X. Appointment Items

- **1.** Appointment with Planning & Zoning Commission representative to discuss and answer any questions regarding planning-related cases on the agenda.
- 2. Appointment with Rockwall resident, Ellis Bentley to hear concerns related to the city's Utility (water/sewer) Billing (i.e. billing/payment systems, metering), and take any action necessary.

XI. Public Hearing Items

If you would like to speak regarding an item listed below, please turn in a (yellow) "Request to Address City Council" form to the City Secretary either before the meeting or as you approach the podium. The Mayor or Mayor Pro Tem will call upon you to come forth at the proper time. Please limit your comments to no more than three minutes.

Z2022-013 - Hold a public hearing to discuss and consider a request by Rodolfo Cardenas of CARES
Home Builder, Inc. for the approval of an ordinance for a Specific Use Permit (SUP) for Residential
Infill in an Established Subdivision on a 0.1650-acre parcel of land identified as Lot 985A of the
Rockwall Lake Estates #2 Addition, City of Rockwall, Rockwall County, Texas, zoned Planned
Development District 75 (PD-75) for Single-Family 7 (SF-7) District land uses, addressed as 130
Chris Drive, and take any action necessary (1st Reading).

- 2. Z2022-014 Hold a public hearing to discuss and consider a request by Robert Howman of Glenn Engineering Corp. on behalf of William Salee of the Rockwall Independent School District (RISD) for the approval of an ordinance for a Zoning Change from an Agricultural (AG) District to Planned Development District for limited Neighborhood Services (NS) District land uses for a 173.00-acre tract of land identified as Tract 7-1 of the W. H. Baird Survey, Abstract No. 25 and Lot 1, Block A, Rockwall CCA Addition, City of Rockwall, Rockwall County, Texas, zoned Agricultural (AG) District, situated within the SH-205 By-Pass Overlay (SH-205 BY-OV) District, addressed as 2301 John King Boulevard, and take any action necessary (1st Reading).
- 3. **Z2022-015** Hold a public hearing to discuss and consider a request by Robert Howman of Glenn Engineering Corp. on behalf of William Salee of the Rockwall Independent School District (RISD) for the approval of an **ordinance** for a *Zoning Change* from an Agricultural (AG) District to Planned Development District for limited Neighborhood Services (NS) District land uses for a 76.068-acre tract of land identified as Tracts 14-01 & 14-11 of the J. M. Glass Survey, Abstract No. 88, City of Rockwall, Rockwall County, Texas, zoned Agricultural (AG) District, generally located at the northwest corner of the intersection of FM-1141 and E. Quail Run Road, and take any action necessary (1st Reading).

XII. Action Items

If your comments are regarding an agenda item below, you are asked to wait until that particular agenda item is up for discussion, and the Mayor or Mayor Pro Tem will call you forth to the podium to hear your comments (please limit to 3 minutes or less). This allows for all public comments to be grouped with each specific agenda item for the Council to consider, and they are then easily referenced in meeting recordings.

- 1. Discuss and consider an extension of sewer services in Lake Rockwall Estates and authorize the City Manager to execute a contract with Birkhoff, Hendricks, & Carter in the amount of \$744,920.00 to be funded from state and local fiscal recovery funds, and take any action necessary.
- 2. Discuss and consider granting permission for an alcohol waiver associated with the city's May 21, 2022 Founders Day Festival at Harry Myers Park in accordance with Chapter 30, Sec. 30-2, "Regulated Activities in Parks" of the Code of Ordinances, and take any action necessary.
- **3.** Discuss and consider adoption of an official city seal for the City of Rockwall, and take any action necessary.

XIII. Executive Session.

The City of Rockwall City Council will Recess into Executive Session to discuss the following matter as authorized by Chapter 551 of the Texas Government Code:

- 1. Discussion regarding possible sale/purchase/lease of real property off of North Goliad Street pursuant to Section §551.072 (Real Property) and Section §551.071 (Consultation with Attorney)
- 2. Discussion regarding possible abandonment of right-of-way in the vicinity of Downtown pursuant to Section §551.072 (Real Property) and Section §551.071 (Consultation with Attorney).
- **3.** Discussion regarding a 212 Development Agreement on land in the vicinity of Jeff Boyd Road and E. Cullins Road pursuant to Section §551.072 (Real Property) and Section §551.071 (Consultation with Attorney).
- **4.** Discussion regarding legal advice associated with The Shores on Lake Ray Hubbard homeowners association (HOA) regulations, pursuant to Section 551.071 (Consultation with Attorney)
- **5.** Discussion regarding legal advice associated with Construction Service Contract for IH30 Flag Pole project pursuant to Section 551.071 (Consultation with Attorney)
- **6.** Discussion regarding (re)appointments to city regulatory boards and commissions, pursuant to Section, §551.074 (Personnel Matters)
- **7.** Discussion regarding Economic Development prospects, projects, and/or incentives pursuant to Section 551.087 (Economic Development).

XIV. Reconvene Public Meeting & Take Any Action as Result of Executive Session

XV. Adjournment

This facility is wheelchair accessible and accessible parking spaces are available. Request for accommodations or interpretive service
must be made 48 hours prior to this meeting. Please contact the City Secretary's Office at (972) 771-7700 or FAX (972) 771-7727 f
further information

The City of Rockwall City Council reserves the right to adjourn into executive session at any time to discuss any of the matters listed on the agenda above, as authorized by Texas Government Code ¶ 551.071 (Consultation with Attorney) ¶ 551.072 (Deliberations about Real Property) ¶ 551.074 (Personnel Matters) and ¶ 551.087 (Economic Development)

I, Kristy Teague, City Secretary for the City of Rockwall, Texas, do hereby certify that this Agenda was posted at City Hall, in a place readily accessible to the general public at all times, on the 14th day of April, 2022 at 4:00 PM and remained so posted for at least 72 continuous hours preceding the scheduled time of said meeting.

Kristy Teague, City Secretary or Margaret Delaney, Asst. to the City Sect.

Date Removed



Officeas, the first Continental Congress called for a national day of prayer in 1775, as did Abraham Lincoln in 1863; and

Whereas, Congress established the National Day of Prayer as an annual event in 1952 by a joint resolution signed by President Truman; and

Officially designating the first Thursday in May for its observance; and

Whereas, this year's theme is a call to praise in prayer and is based upon Colossians 2:6-7 which states, "Exalt the Lord, Who has established us;" and

Officeas, on Thursday, May 5th from 8:00 - 9:30 a.m., mayors from cities throughout Rockwall County will host the annual Mayors' Prayer Breakfast at The Center near Downtown Rockwall.

Now, Therefore, I, Kevin Fowler, Mayor of the City of Rockwall, do hereby proclaim May 5, 2022, as:

NATIONAL DAY OF PRAYER

in the City of Rockwall, and invite all citizens to join me on May 5th and every day to pray for our nation, our state and our city.

In Witness Whereof, I hereunto set my hand and official seal this 18th day of April, 2022.

Kevin Fowler, Mayor



ROCKWALL CITY COUNCIL REGULAR MEETING Monday, April 04, 2022 - 5:00 PM City Hall Council Chambers - 385 Goliad St., Rockwall, TX 75087

I. CALL PUBLIC MEETING TO ORDER

Mayor Fowler called the public meeting to order at 5:01 p.m. Present were Mayor Kevin Fowler, Mayor Pro Tem John Hohenshelt and Councilmembers Clarence Jorif, Dana Macalik, Trace Johannesen, Bennie Daniels and Anna Campbell. Also present were City Manager Mary Smith, Assistant City Manager Joey Boyd and City Attorney Frank Garza. Mayor Fowler read the below listed discussion items into the record before recessing the public meeting to go into Ex. Session at 5:02 p.m.

II. EXECUTIVE SESSION.

THE CITY OF ROCKWALL CITY COUNCIL WILL RECESS INTO EXECUTIVE SESSION TO DISCUSS THE FOLLOWING MATTER AS AUTHORIZED BY CHAPTER 551 OF THE TEXAS GOVERNMENT CODE:

- **1.**Discussion regarding legal advice associated with The Shores on Lake Ray Hubbard homeowners association (HOA) regulations, pursuant to Section 551.071 (Consultation with Attorney)
- **2.**Discussion regarding possible sale/purchase/lease of real property off of North Goliad Street pursuant to Section §551.072 (Real Property) and Section §551.071 (Consultation with Attorney)
- **3.**Discussion regarding legal advice associated with Construction Service Contract for IH30 Flag Pole project pursuant to Section 551.071 (Consultation with Attorney)

III. ADJOURN EXECUTIVE SESSION

Council adjourned from Ex. Session at 5:38 p.m.

IV. RECONVENE PUBLIC MEETING (6:00 P.M.)

Mayor Fowler reconvened the public meeting at 6:00 p.m. with all seven city councilmembers being present.

V. INVOCATION AND PLEDGE OF ALLEGIANCE - MAYOR PRO TEM HOHENSHELT

Mayor Pro Tem Hohenshelt delivered the invocation and led the Pledge of Allegiance.

VI. PROCLAMATIONS / AWARDS / RECOGNITIONS

1. Child Abuse Awareness & Prevention Month

Representatives from the local Child Advocacy Center, Lonestar CASA, the county District Attorney's Office (County DA, Kenda Culpepper), and local law enforcement were present for this proclamation. Each said brief words about the topic of child abuse and about their respective agency. Mayor Fowler then read and presented this proclamation.

2. Public Safety Telecommunicators Week

Mayor Fowler and Police Chief Max Geron came forth along with several 9-11 dispatch staff members. The Mayor then read and presented staff with this proclamation, thanking and honoring them for their service to our city's public safety officials and to the public.

VII. OPEN FORUM

Eric Chodun, Chairman of the city's Planning & Zoning Commission, came forth and briefed the Council on recommendations of the Commission relative to planning-related items on tonight's meeting agenda.

Alexander Stein 7508 Inwood Road Dallas, TX

Mr. Stein came forth and encouraged the Council to support McDonald's in light of that company recent closing of all of its stores in Russia in opposition to Vladamir Putin's recent invasion of Ukraine.

Liam Jefferson 1539 Madison Drive Rockwall, TX

Mr. Jefferson came forth and shared that he is a transgender person, and he is highly opposed to the Declaration of Independence and the Bill of Rights, as he believes they are discriminatory. He went on to cite his own, self-written clauses for these documents.

Marty Epstein 7101 Odell Avenue Rockwall, TX 75087

Mr. Epstein came forth and shared that he is metrosexual and is a proud member of the LBGTQ community. He went on to share ways that others can show support for the gay community.

There being no one else wishing to come forth and speak at this time, Mayor Fowler then closed Open Forum.

VIII. TAKE ANY ACTION AS A RESULT OF EXECUTIVE SESSION

No action was taken as a result of Ex. Session.

IX. CONSENT AGENDA

- **1.**Consider approval of the minutes from the March 21, 2022 regular City Council meeting, and take any action necessary.
- **2.**Consider approval of a contract for professional engineering services with Cardinal Strategies Engineering Services, LLC to perform the Buffalo Creek Watershed Hydrologic & Hydraulic Update Phase 1 in an amount not to exceed \$60,000 to be funded by the Engineering Consulting Budget, and take any action necessary.
- **3.**Consider approval of the purchase of additional equipment for two existing Police Department vehicles in the amount of \$51,500.00 to be funded from General Fund Reserves, approving an amendment to the Patrol Vehicle Budget, and authorizing the issuance of purchase orders to multiple vendors through purchasing cooperatives for the equipment procurement, and take any action necessary.

- **4.P2022-011** Consider a request by Dylan Adame, PE of Kimley-Horn and Associates, Inc. on behalf of Grayson Hughes of Stream 1515 Corporate Crossing, LP for the approval of a *Final Plat* for Lot 1, Block A, Stream 549 Addition being a 43.237-acre tract of land identified as Tract 11 of the J. Lockhart Survey, Abstract No. 134, City of Rockwall, Rockwall County, Texas, zoned Agricultural (AG) District, situated within the FM-549 Overlay (FM-549 OV) District, located east of the intersection of Corporate Crossing [FM-549] and Capital Boulevard, and take any action necessary.
- **5.Z2022-006** Consider a request by Matt Wavering of the Rockwall Economic Development Corporation for the approval of an **ordinance** for a *Zoning Change* from Planned Development District 73 (PD-73) to a Light Industrial (LI) District for a 8.008-acre parcel of land identified as Lot 8, Block A, Rockwall Technology Park Addition, City of Rockwall, Rockwall County, Texas, zoned Planned Development District 73 (PD-73) for Commercial (C) District land uses, situated within the FM-549 Overlay (FM-549 OV) District and the SH-276 Overlay (SH-276 OV) District, located at the northwest corner of the intersection of Corporate Crossing and SH-276, and take any action necessary (**2nd Reading**).
- **6.Z2022-007** Consider a request by Juan Aguilar on behalf of Jose A. Contreras of Black Toro Custom Homes, LLC for the approval of an **ordinance** for a <u>Specific Use Permit (SUP)</u> for <u>Residential Infill in an Established Subdivision</u> on a 0.1650-acre parcel of land identified as Lot 1096 of the Rockwall Lake Estates #2 Addition, City of Rockwall, Rockwall County, Texas, zoned Planned Development District 75 (PD-75) for Single-Family 7 (SF-7) District land uses, addressed as 514 Yvonne Drive, and take any action necessary **(2nd Reading).**
- **7.Z2022-008** Consider a request by Valerie Valdez of DDS Group on behalf of Blanca Canales of JCK Custom Homes, LLC for the approval of an **ordinance** for a <u>Specific Use Permit (SUP)</u> for <u>Residential Infill in an Established Subdivision</u> on a 0.3990-acre parcel of land identified as Lot 7, Block A, Heritage Heights Addition, City of Rockwall, Rockwall County, Texas, zoned Single-Family 10 (SF-10) District, addressed as 7106 Odell Avenue, and take any action necessary (**2nd Reading**)
- **8.Z2022-011** Consider a City initiated request for the approval of an **ordinance** for a **Zoning Change** from an Agricultural (AG) District to a General Retail (GR) District for a 5.812-acre tract of land identified as Tract 9 of the M. B. Jones Survey, Abstract No. 122, City of Rockwall, Rockwall County, Texas, zoned Agricultural (AG) District, situated within the SH-205 By-Pass Overlay (205 BY-OV) District, located at the southwest corner of the intersection of FM-1141 and N. John King Boulevard, and take any action necessary **(2nd Reading)**.
- **9.Z2022-012** Consider approval of an **ordinance** for a <u>Text Amendment</u> to Section 06, *Overlay Districts*, of Article 05, *District Development Standards*, of the Unified Development Code (UDC) [*Ordinance No. 20-02*] for the purpose of incorporating Airport Overlay (AP OV) District, and take any action necessary **(2nd Reading)**.

Mayor Pro Tem Hohenshelt moved to approve the entire Consent Agenda (#s 1, 2, 3, 4, 5, 6, 7, 8, and 9). Councilmember Campbell seconded the motion. The ordinance captions were read as follows:

CITY OF ROCKWALL ORDINANCE NO. 22-17

AN ORDINANCE OF THE CITY COUNCIL OF THE CITY OF ROCKWALL, TEXAS, AMENDING PLANNED DEVELOPMENT DISTRICT 73 (PD-73) [ORDINANCE NO. 09-09] AND THE UNIFIED DEVELOPMENT CODE [ORDINANCE NO. 20-02] OF THE CITY OF ROCKWALL, AS HERETOFORE AMENDED, SO AS TO APPROVE A CHANGE IN ZONING FROM PLANNED DEVELOPMENT DISTRICT 73 (PD-73) TO A LIGHT INDUSTRIAL (LI) DISTRICT FOR AN 8.008-ACRE PARCEL OF LAND IDENTIFIED AS LOT 8, BLOCK A, ROCKWALL TECHNOLOGY PARK ADDITION, CITY OF ROCKWALL, ROCKWALL COUNTY, TEXAS, AND BEING MORE SPECIFICALLY DESCRIBED IN EXHIBIT 'A' AND FURTHER DEPICTED IN EXHIBIT 'B' OF THIS ORDINANCE; PROVIDING FOR SPECIAL CONDITIONS; PROVIDING FOR A PENALTY OF FINE NOT TO EXCEED THE SUM OF TWO THOUSAND DOLLARS (\$2,000.00) FOR EACH OFFENSE; PROVIDING FOR A SEVERABILITY CLAUSE; PROVIDING FOR A REPEALER CLAUSE; PROVIDING FOR AN EFFECTIVE DATE.

CITY OF ROCKWALL ORDINANCE NO. 22-18 SPECIFIC USE PERMIT NO. S-273

AN ORDINANCE OF THE CITY COUNCIL OF THE CITY OF ROCKWALL, TEXAS, AMENDING THE UNIFIED DEVELOPMENT CODE (UDC) [ORDINANCE NO. 20-02] OF THE CITY OF ROCKWALL AND PLANNED DEVELOPMENT DISTRICT 75 (PD-75) [ORDINANCE NO. 16-01], ROCKWALL COUNTY, TEXAS, AS PREVIOUSLY AMENDED, SO AS TO GRANT A SPECIFIC USE PERMIT (SUP) FOR RESIDENTIAL INFILL IN AN ESTABLISHED SUBDIVISION TO ALLOW THE CONSTRUCTION OF A SINGLE-FAMILY HOME ON A 0.1650-ACRE PARCEL OF LAND, IDENTIFIED AS LOT 1096, ROCKWALL LAKE ESTATES #2 ADDITION, CITY OF ROCKWALL, ROCKWALL COUNTY, TEXAS; AND MORE SPECIFICALLY DESCRIBED AND DEPICTED IN EXHIBIT 'A' OF THIS ORDINANCE; PROVIDING FOR SPECIAL CONDITIONS; PROVIDING FOR A PENALTY OF FINE NOT TO EXCEED THE SUM OF TWO THOUSAND DOLLARS (\$2,000.00) FOR EACH OFFENSE; PROVIDING FOR A SEVERABILITY CLAUSE; PROVIDING FOR A REPEALER CLAUSE; PROVIDING FOR AN EFFECTIVE DATE.

CITY OF ROCKWALL ORDINANCE NO. <u>22-19</u> SPECIFIC USE PERMIT NO. S-274

AN ORDINANCE OF THE CITY COUNCIL OF THE CITY OF ROCKWALL, TEXAS, AMENDING THE UNIFIED DEVELOPMENT CODE (UDC) [ORDINANCE NO. 20-02] OF THE CITY OF ROCKWALL, ROCKWALL COUNTY, TEXAS, AS PREVIOUSLY AMENDED, SO AS TO GRANT A SPECIFIC USE PERMIT (SUP) FOR RESIDENTIAL INFILL IN AN ESTABLISHED SUBDIVISION TO ALLOW THE CONSTRUCTION OF A SINGLE-FAMILY HOME ON A 0.3990-ACRE PARCEL OF LAND, IDENTIFIED AS LOT 7, BLOCK A, HERITAGE HIEGHTS ADDITION, CITY OF ROCKWALL, ROCKWALL COUNTY, TEXAS, AND MORE SPECIFICALLY DESCRIBED AND DEPICTED IN EXHIBIT 'A' OF THIS ORDINANCE; PROVIDING FOR SPECIAL CONDITIONS; PROVIDING FOR A PENALTY OF FINE NOT TO EXCEED THE SUM OF TWO THOUSAND DOLLARS (\$2,000.00) FOR EACH OFFENSE; PROVIDING FOR A SEVERABILITY CLAUSE; PROVIDING FOR A REPEALER CLAUSE; PROVIDING FOR AN EFFECTIVE DATE.

CITY OF ROCKWALL ORDINANCE NO. 22-20

AN ORDINANCE OF THE CITY COUNCIL OF THE CITY OF ROCKWALL, TEXAS, AMENDING THE UNIFIED DEVELOPMENT CODE [ORDINANCE NO. 20-02] OF THE CITY OF ROCKWALL, AS HERETOFORE AMENDED, SO AS TO APPROVE A CHANGE IN ZONING FROM AN AGRICULTURAL (AG) DISTRICT TO A GENERAL RETAIL (GR) DISTRICT FOR A 5.812-ACRE TRACT OF LAND IDENTIFIED AS TRACT 9 OF THE M. B. JONES SURVEY, ABSTRACT NO. 122, CITY OF ROCKWALL, ROCKWALL COUNTY, TEXAS, AND BEING MORE SPECIFICALLY DESCRIBED IN EXHIBIT 'A' AND FURTHER DEPICTED IN EXHIBIT 'B' OF THIS ORDINANCE; PROVIDING FOR SPECIAL CONDITIONS; PROVIDING FOR A PENALTY OF FINE NOT TO EXCEED THE SUM OF TWO THOUSAND DOLLARS (\$2,000.00) FOR EACH OFFENSE; PROVIDING FOR A SEVERABILITY CLAUSE; PROVIDING FOR A REPEALER CLAUSE: PROVIDING FOR AN EFFECTIVE DATE.

CITY OF ROCKWALL ORDINANCE NO. 22-21

AN ORDINANCE OF THE CITY COUNCIL OF THE CITY OF ROCKWALL, TEXAS, AMENDING THE UNIFIED DEVELOPMENT CODE [ORDINANCE NO. 20-02] OF THE CITY OF ROCKWALL, AS HERETOFORE AMENDED, BY AMENDING ARTICLE 05, DISTRICT DEVELOPMENT STANDARDS, AS DEPCITED IN EXHIBIT 'A' OF THIS ORDINANCE; PROVIDING FOR A PENALTY OF FINE NOT TO EXCEED THE SUM OF TWO THOUSAND DOLLARS (\$2,000.00) FOR EACH OFFENSE; PROVIDING FOR A SEVERABILITY CLAUSE; PROVIDING FOR A REPEALER CLAUSE; PROVIDING FOR AN EFFECTIVE DATE.

The motion to approve passed by a vote of 7 ayes to 0 nays.

X. PUBLIC HEARING ITEMS

1.Z2022-009 - Hold a public hearing to discuss and consider a request by Jack Kurz of RSDGP, LLC on behalf of Allen Anderson of Adlor Enterprises, LLC for the approval of an **ordinance** for a <u>Specific Use Permit (SUP)</u> for a <u>Restaurant</u>, <u>Less Than 2,000 SF</u>, <u>with a Drive-Through/Drive-In</u> for the purpose of constructing a restaurant with drive-through on a 1.1308-acre parcel of land identified as Lot 1, Block B, Jack Canup Addition, City of Rockwall, Rockwall County, Texas, zoned Planned Development District 62 (PD-62) for General Retail (GR) District, addressed as 902 & 906 S. Goliad Street [SH-205], and take any action necessary **(1st Reading)**.

Mayor Fowler indicated that the applicant has requested to withdraw this case. Mr. Miller explained that the Council may either allow the applicant to withdraw the case, or the Council may opt to hold the public hearing and take action on the case.

Jack Kurz 15110 N. Dallas Parkway Dallas, TX 75248

The applicant came forth and explained the various reasons why he would like to withdraw this request at this time. He generally explained that there is a long list of concerns from the Planning & Zoning Commission and from nearby neighbors.

Mayor Pro Tem Hohenshelt moved to allow the applicant an opportunity to withdraw this request. Mayor Fowler seconded the motion.

City Attorney, Frank Garza clarified that – even though the applicant is requesting to withdraw and the Council is opting to not formally hold the public hearing – citizens who are present this evening still have a right to speak about this topic under the Open Meetings Act since it is a listed agenda item.

Justin Scroggs 1512 S. Alamo Rockwall, TX

Mr. Scroggs came forth and shared various personal concerns he has related to this applicant's proposal. He went on to encourage the Council to deny the applicant's request to withdraw and vote against it "with prejudice."

Mayor Pro Tem Hohenshelt engaged with Mr. (Justin) Scroggs concerning this topic, essentially explaining that there is a certain process that the city must allow to play out when a property owner

has land that he/she wants to develop. He encouraged Mr. Scroggs to trust the process and allow it to transpire.

Councilmember Jorif shared that members of Council have received residents' concerns by both phone and email and in person at the meetings. He too encouraged Mr. Scroggs and members of the public to allow the process to play out and the Council to take action accordingly.

Mayor Pro Tem Hohenshelt clarified with Mr. Miller that anything "general retail" or "office" could be placed at this location currently without seeking Council approval. "General retail" is more restrictive than "commercial" because of its adjacency to residential zoning.

Councilmember Campbell asked staff for clarification on what happened at the Planning & Zoning Commission. Mr. Miller shared that the P&Z denied the applicant's request to 'table' the case. Therefore, the case proceeded on and came before Council this evening. Mr. Miller again shared that the Council's options are to deny the request to withdraw, hold the public hearing and take action on the case – or – accept the applicant's request to withdraw.

The motion to allow the applicant to withdraw the case passed by a vote of 4 in favor with 3 voting against (Daniels, Campbell, Jorif).

2.Z2022-010 - Hold a public hearing to discuss and consider a request by Ryan Joyce on Michael Joyce Properties on behalf of Mike Peoples for the approval of an ordinance for a Zoning Change from an Agricultural (AG) District to a Planned Development District for Single-Family 10 (SF-10) District land uses on a 93.97-acre tract of land identified as Tract 4-01 of the M. B. Jones Survey, Abstract No. 122, City of Rockwall, Rockwall County, Texas, zoned Agricultural (AG) District, situated within the SH-66 Overlay (SH-66 OV) District, addressed as 1936 SH-66, and take any action necessary (1st Reading).

Planning Director Ryan Miller provided background information concerning this agenda item.

Mayor Fowler opened the public hearing, asking if anyone would like to speak at this time. There being no one indicating such, he then closed the public hearing.

The applicant, Ryan Joyce came forth. 767 Justin Road Rockwall, TX 75087

Mayor Pro Tem Hohenshelt clarified that the lot sizes were not changed at all – only the orientation of the garages and the garage-related percentages. Councilmember Campbell thanked the applicant for working to come back and present a proposal that does actually meet the city's standards and requirements. Following Councilmember Campbell's brief comments, Councilmember Jorif moved to approve Z2022-010. Councilmember Campbell seconded the motion. The ordinance caption was read as follows:

CITY OF ROCKWALL ORDINANCE NO. 22-XX

AN ORDINANCE OF THE CITY COUNCIL OF THE CITY OF ROCKWALL, TEXAS, AMENDING THE UNIFIED DEVELOPMENT CODE [ORDINANCE NO. 20-02] OF THE CITY OF ROCKWALL, AS HERETOFORE AMENDED, SO AS TO CHANGE THE ZONING FROM AN AGRICULTURAL (AG) DISTRICT TO PLANNED DEVELOPMENT DISTRICT XX (PD-XX) FOR SINGLE-FAMILY 10 (SF-10) DISTRICT

LAND USES ON THE SUBJECT PROPERTY, BEING A 93.97-ACRE TRACT OF LAND IDENTIFIED AS TRACT 4-01 OF THE M. B. JONES SURVEY, ABSTRACT NO. 122, CITY OF ROCKWALL, ROCKWALL COUNTY, TEXAS AND MORE FULLY DESCRIBED HEREIN BY *EXHIBIT 'A'* AND DEPICTED HEREIN BY *EXHIBIT 'B'*; PROVIDING FOR SPECIAL CONDITIONS; PROVIDING FOR A PENALTY OF FINE NOT TO EXCEED THE SUM OF TWO THOUSAND DOLLARS (\$2,000.00) FOR EACH OFFENSE; PROVIDING FOR A SEVERABILITY CLAUSE; PROVIDING FOR A REPEALER CLAUSE; PROVIDING FOR AN EFFECTIVE DATE.

The motion passed by a vote of 7 ayes to 0 nays.

XI. ACTION ITEMS

1.Discuss and consider a bid award for the new KidZone playground at Harry Myers Park, and authorize the City Manager to execute associated contract documents in an amount not to exceed \$800,000 to be funded out of the Recreational Development Fund, and take any action necessary.

Parks Director, Travis Sales came forth and briefed the Council on this agenda item. He spoke briefly about the history of this park, showing a photo of the original playground and comparing it to renderings that are representative of what the newly redesigned and reconstructed park will look like. He spoke about the amenities that will be included in the new, updated park, sharing that it will be accommodating to all 'abilities' (i.e. it is friendly to those who may have certain health-related challenges and/or disabilities). He spoke about the materials that the equipment, ground and surfaces will be made of, explaining that the city hopes to have this park reconstructed and reopened by sometime in August. He explained that "Child's Play, Inc." – the company whose bid is being considered for award - came to him just today and has offered to cover the costs of shipping and installation of two-additional amenities at the park and to sell those two additional amenities to the city "at cost." So, based on that development that arose today, Council may want to consider approving a cost not to exceed \$837,268.

Councilmember Macalik moved to approve \$837,268 for the reconstruction of the park, including the two additional pieces of equipment "at cost," as described this evening by Mr. Sales. Councilmember Daniels seconded the motion.

Mr. Daniels went on to share a nostalgic story about this piece of property. Following his brief comments, the motion passed by a vote of 7 ayes to 0 nays.

2.Discuss and consider IH-30 expansion aesthetic plan, and take any action necessary.

Assistant City Manager, Joey Boyd presented graphic depictions of options associated with the aesthetics of future 'murals' to be placed on the interstate along IH-30 when it is reconstructed through our city limits. There is no cost to the city, as the costs are included in the cost of the project.

Council generally indicated that they are in favor of the colored graphic options that are blue and green in color.

3. Discuss and consider Capital Improvement Planning associated with Fire Station #1, and take any action necessary.

Mayor Pro Tem Hohenshelt provided information on this agenda item, indicating that he placed this item on tonight's agenda for discussion. He generally indicated that he has had several discussions with

the city's fire chief concerning renovating the city's existing Fire Station #1 and locating and building a new, Fire Station #1 in the future. This will at least be a three or four year project. Action concerning this agenda item this evening will not financially obligate the city in any way. Council generally indicated that they are ok and in agreement with staff moving forward with studying this topic further and coming back to Council with recommendations at some point in the future.

- XII. CITY MANAGER'S REPORT, DEPARTMENTAL REPORTS AND RELATED DISCUSSIONS PERTAINING TO CURRENT CITY ACTIVITIES, UPCOMING MEETINGS, FUTURE LEGISLATIVE ACTIVITIES, AND OTHER RELATED MATTERS.
 - 1. Building Inspections Department Monthly Report February 2022
 - 2. Fire Department Monthly Report February 2022
 - 3. Parks & Rec Department Monthly Report February 2022
 - 4. Police Department Monthly Report February 2022

Mrs. Smith briefly spoke about the progress associated with renovations that are nearing completion at the police department's new space (at the Tech Park) as well as renovations currently underway at City Hall. Mayor Fowler went on to express his excitement that singer "Kevin Fowler" will be the headliner (singer) at the city's annual Founders Day Festival in May.

XIII. EXECUTIVE SESSION.

THE CITY OF ROCKWALL CITY COUNCIL WILL RECESS INTO EXECUTIVE SESSION TO DISCUSS THE FOLLOWING MATTER AS AUTHORIZED BY CHAPTER 551 OF THE TEXAS GOVERNMENT CODE:

- **1.**Discussion regarding legal advice associated with The Shores on Lake Ray Hubbard homeowners association (HOA) regulations, pursuant to Section 551.071 (Consultation with Attorney)
- **2.**Discussion regarding possible sale/purchase/lease of real property off of North Goliad Street pursuant to Section §551.072 (Real Property) and Section §551.071 (Consultation with Attorney)
- **3.**Discussion regarding legal advice associated with Construction Service Contract for IH30 Flag Pole project pursuant to Section 551.071 (Consultation with Attorney)
- XIV. RECONVENE PUBLIC MEETING & TAKE ANY ACTION AS RESULT OF EXECUTIVE SESSION

Council did not reconvene in Ex. Session following the close of the public meeting agenda.

XV. ADJOURNMENT

Mayor Fowler adjourned the public meeting at 7:15 p.m.

PASSED AND APPROVED BY THE CITY COUNCIL OF THE CITY OF ROCKWALL, TEXAS ON THIS <u>18th</u> DAY OF <u>APRIL</u>, <u>2022</u>.

	KEVIN FOWLER, MAYOR
ATTEST:	
KRISTY TEAGUE, CITY SECRETARY	



TO: Mary Smith, City Manager

CC: Honorable Mayor and City Council

FROM: Amy Williams, P.E., Director of Public Works/City Engineer

DATE: April 18, 2022

SUBJECT: CONSTRUCTION FOR THE FANNIN STREET LIGHTING REPLACEMENT

PROJECT

Attachments Quote

Summary/Background Information

In 2009, the City installed street lights along Fannin Street from Washington Street to Boydstun Avenue. These lights are currently obsolete, and the staff can no longer purchase replacement fixtures or parts.

Staff requested quotes from three companies to replace these lights. Riggins Moreland Engineering, Inc. had the lowest construction cost of the three companies. Based on this staff is requesting City Council consider approving the *Fannin Street Lighting Project* in the amount of \$76,750, which will be funded from the *Special Revenue Fund*.

Action Needed



April 12, 2022

Electrical quote for: City of Rockwall – Fannin Street Lighting - per the below listed exclusions, inclusions, and qualifications.

BASE ELECTRICAL BID: \$ 76,570.00

INCLUSIONS:

- 1. Streetlights to match street lighting installed in Downtown renovation.
- 2. Removal of 12 existing streetlights and installation of 12 new streetlights in same locations.

QUALIFICATIONS:

- 1. This proposal is valid for ten (10) days.
- 2. In the event of significant delay or price increase of material occurring during the performance of the contract through no fault of the contractor, the contract sum, time of performance, or contract requirements shall be equitably adjusted by change order in accordance with the procedures of the contract documents. A change in price of an item of material shall be considered significant when the price of an item increases 10 percent.

EXCLUSIONS:

- 1. Painting.
- 2. Any utility company charges.
- 3. <u>ALL</u> concrete work including saw-cutting, removal, replacement, and formed and non-formed encasement work and including dye for concrete coloring.
- 4. Overtime and premium time.
- 5. Performance and payment bonds.
- 6. Disposal of removed streetlights.
- 7. Sales tax.

Marty Cowart Sr. Estimator / Project Manager Riggins Moreland Engineering, Inc.



TO: Mary Smith, City Manager

CC: Honorable Mayor and City Council

FROM: Ryan Miller, Director of Planning and Zoning

DATE: April 18, 2022

SUBJECT: SP2022-012; ALTERNATIVE TREE MITIGATION SETTLEMENT

AGREEMENT FOR DUWEST


Attachments
Memorandum
Location Map
Applicant's Letter
Landscape Plan
Treescape Plan

Summary/Background Information

Consider a request by Bowen Hendrix of DuWest Realty, LLC for the approval of an Alternative Tree Mitigation Settlement Agreement in association with an approved site plan for two (2) Restaurant/Retail Buildings on an 8.63-acre portion of a larger 36.428-acre tract of land identified as Tract 3 of the S. King Survey, Abstract No. 131, City of Rockwall, Rockwall County, Texas, being zoned Planned Development District 70 (PD-70) for limited General Retail (GR) District land uses, situated within the North SH-205 Overlay (N. SH-205 OV) District, generally located at the northeast corner of the intersection of E. Quail Run Road and N. Goliad Street [SH-205], and take any action necessary.

Action Needed

The City Council is being asked to approve, approve with conditions, or deny the *Alternative Tree Mitigation Settlement Agreement*.



TO: Mayor and City Council
CC: Mary Smith, City Manager

Joey Boyd, Assistant City Manager

PHONE: (972) 771-7745 • EMAIL: PLANNING@ROCKWALL.COM

FROM: Ryan Miller, *Director of Planning and Zoning*

DATE: April 18, 2022

SUBJECT: SP2022-012; Alternative Tree Mitigation Settlement Agreement for DuWest

The applicant, Bowen Hendrix of the DuWest Realty, LLC, is requesting the approval of an *Alternative Tree Mitigation Settlement Agreement*. The subject property is located on an 8.63-acre portion of a larger 36.428-acre tract of land (*i.e. Tract 3 of the S. King Survey, Abstract No. 131*), which is located at the northeast corner of the intersection of E. Quail Run Road and N. Goliad Street [*SH-205*]. On April 12, 2022, the Planning and Zoning Commission approved a *Site Plan* [*Case No. SP2022-012*] and *Treescape Plan* for the development of two (2), ~10,000 SF retail/restaurant buildings on the subject property. As part of this approval, the Planning and Zoning Commission also recommended approval of an *Alternative Tree Mitigation Settlement Agreement*. The *Site Plan, Treescape Plan*, and *Alternative Tree Mitigation Settlement Agreement* was approved by the Planning and Zoning Commission by a vote of 6-0, with Commissioner Conway absent.

The approved *Treescape Plan* indicates that 885.50 caliper inches of trees will be removed from the subject property, and -through the landscape plan and a tree preservation credit -- that the remaining mitigation balance will be 280.40 caliper inches
of tree. Based on this, the applicant is requesting an *Alternative Tree Mitigation Settlement Agreement* in order to pay the
remaining tree mitigation balance in full. This equates to \$28,040.00 (i.e. \$100.00 x 280.40-inches = \$28,040.00). Staff should
note that the tree preservation credit reduces from \$200.00 per inch to \$100.00 per inch when trees are being added on-site,
and in this case the applicant is proposing to plant 107 additional trees on-site. The City Council is charged with acting upon
the proposed *Alternative Tree Mitigation Settlement Agreement*. Should the City Council have any questions concerning the
applicants request, staff will be available at the meeting on *April 18, 2022*.





City of Rockwall

Planning & Zoning Department 385 S. Goliad Street Rockwall, Texas 75032 (P): (972) 771-7745 (W): www.rockwall.com The City of Rockwall GIS maps are continually under development and therefore subject to change without notice. While we endeavor to provide timely and accurate information, we make no guarantees. The City of Rockwall makes no warranty, express or implied, including warranties of merchantability and fitness for a particular purpose. Use of the information is the sole responsibility of the user.



Miller, Ryan

From: Bowen Hendrix <bowen@duwestrealty.com>

Sent: Wednesday, April 13, 2022 3:47 PM

To: Miller, Ryan Cole Blocker

Subject: Rockwall - Quail Run and 205 Tree Mitigation

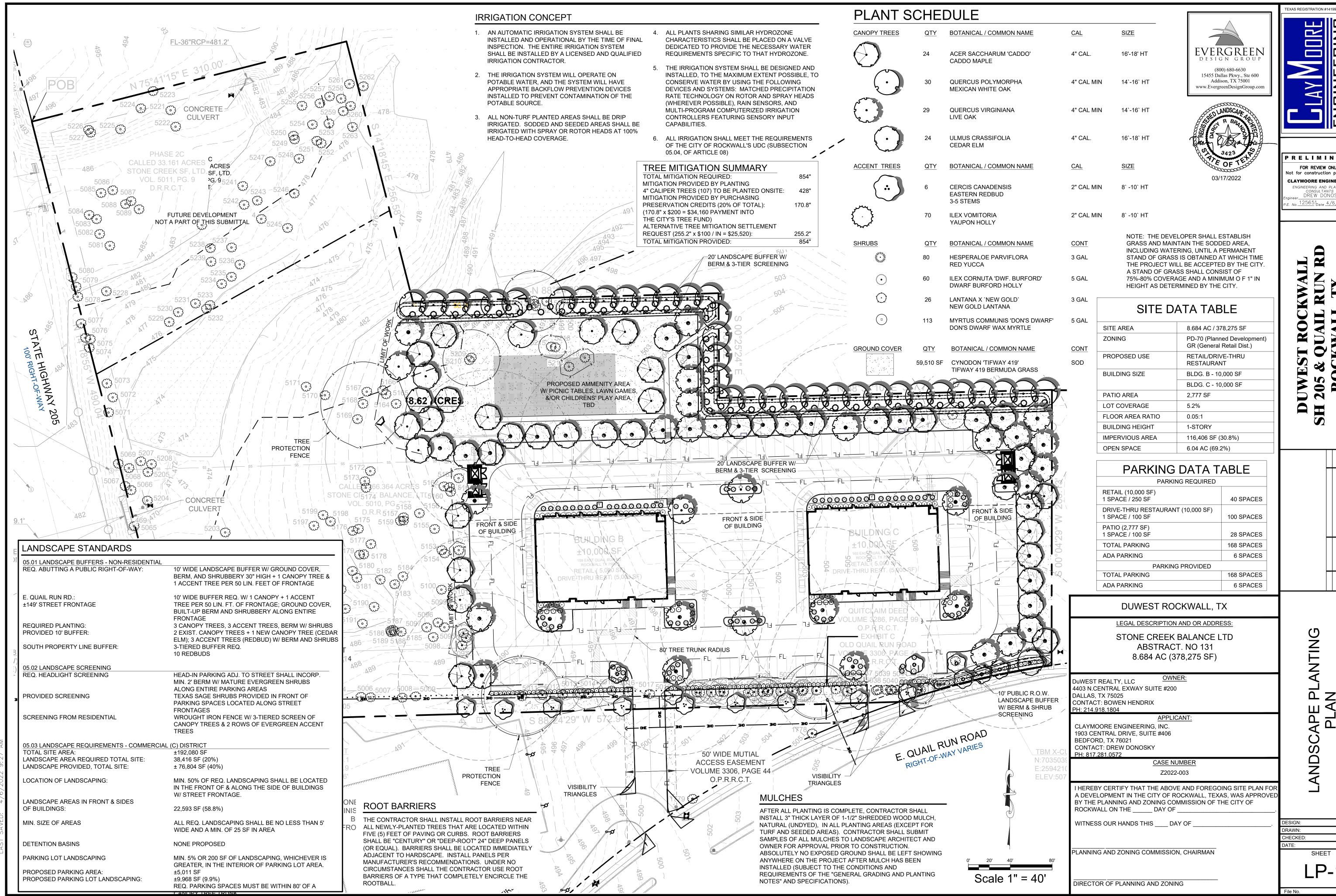
Ryan,

We would like to contribute to the tree mitigation fund in lieu of replacing everything we disturb on our development. We will agree pay \$100 per inch to the fund. Can you please see over the Alternative Tree Mitigation Agreement.

Bowen Hendrix | Director of Development 4403 N Central Expwy Ste. 200 | Dallas, TX 75205 T 214.918.1804 bowen@duwestrealty.com | duwestrealty.com

This email was scanned by Bitdefender

CAUTION: This email originated from outside of the organization. Do not click links or open attachments unless you recognize the sender and know the content is safe.



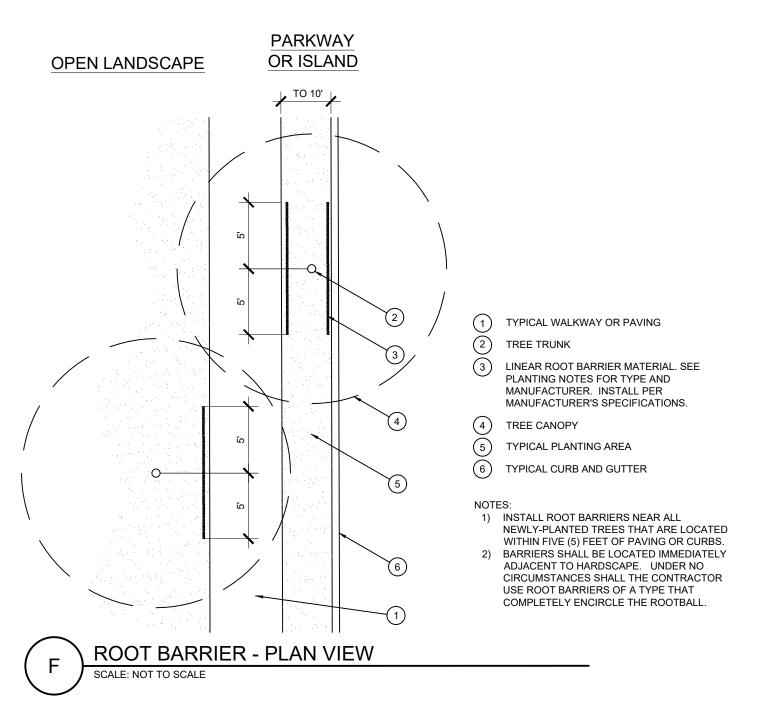
PRELIMINAR FOR REVIEW ONLY ot for construction purpose **CLAYMOORE ENGINEERING** NGINEERING AND PLANNING DREW DONOSKY o. 125651_{Date} 4/6/202

2

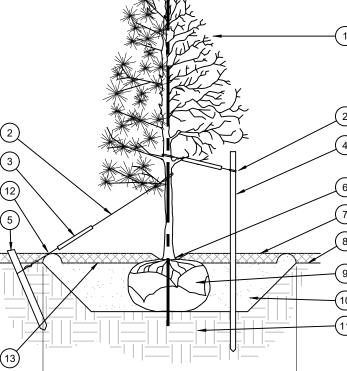
CASE # SP2022-012

SHEET

PLANTING AT PARKING AREA SCALE: NOT TO SCALE



NON-CONIFEROUS (1) TREE CANOPY. (4) GREEN STEEL T-POSTS. EXTEND POSTS 12" MIN. INTO



CONIFEROUS

STAKING EXAMPLES (PLAN VIEW) PREVAILING PREVAILING

3X ROOTBALL DIA.

TREE PLANTING

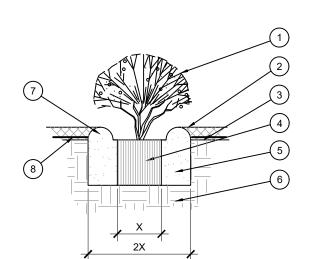
- (2) CINCH-TIES (24" BOX/2" CAL. TREES AND SMALLER) OR 12 GAUGE GALVANIZED WIRE WITH NYLON TREE STRAPS AT TREE AND STAKE (36" BOX/2.5" CAL. TREES AND LARGER). SECURE TIES OR STRAPS TO TRUNK JUST ABOVE LOWEST MAJOR BRANCHES.
- (3) 24" X 3/4" P.V.C. MARKERS OVER WIRES.

18" MIN. INTO UNDISTURBED SOIL.

- UNDISTURBED SOIL. (5) PRESSURE-TREATED WOOD DEADMAN, TWO PER TREE (MIN.). BURY OUTSIDE OF PLANTING PIT AND
- (6) TRUNK FLARE.
- (7) MULCH, TYPE AND DEPTH PER PLANS. DO NOT PLACE MULCH WITHIN 6" OF TRUNK.
- (8) FINISH GRADE.
- (9) ROOT BALL.
- (10) BACKFILL. AMEND AND FERTILIZE ONLY AS RECOMMENDED IN SOIL FERTILITY ANALYSIS.

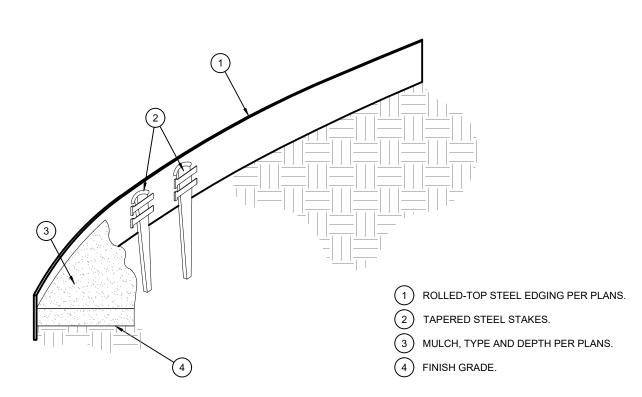
(11) UNDISTURBED NATIVE SOIL.

- (12) 4" HIGH EARTHEN WATERING BASIN.
- (13) FINISH GRADE.
- SCARIFY SIDES OF PLANTING PIT PRIOR TO SETTING TREE. 2. REMOVE EXCESS SOIL APPLIED ON TOP OF THE ROOTBALL THAT COVERS THE ROOT FLARE. THE PLANTING HOLE DEPTH SHALL BE SUCH THAT THE ROOTBALL RESTS ON UNDISTURBED SOIL, AND THE
- ROOT FLARE IS 2"-4" ABOVE FINISH GRADE. FOR B&B TREES, CUT OFF BOTTOM 1/3 OF WIRE BASKET BEFORE PLACING TREE IN HOLE, CUT OFF AND REMOVE REMAINDER OF BASKET AFTER TREE IS SET IN HOLE. REMOVE ALL NYLON TIES. TWINE, ROPE, AND OTHER PACKING MATERIAL. REMOVE AS MUCH BURLAP FROM AROUND ROOTBALL AS IS PRACTICAL . REMOVE ALL NURSERY STAKES AFTER PLANTING.
- FOR TREES 36" BOX/2.5" CAL. AND LARGER, USE THREE STAKES OR DEADMEN (AS APPROPRIATE), SPACED EVENLY AROUND TREE. 6. STAKING SHALL BE TIGHT ENOUGH TO PREVENT TRUNK FROM
- BENDING, BUT LOOSE ENOUGH TO ALLOW SOME TRUNK MOVEMENT



- (1) SHRUB, PERENNIAL, OR ORNAMENTAL GRASS.
- (2) MULCH, TYPE AND DEPTH PER PLANS. PLACE NO MORE THAN 1" OF MULCH WITHIN 6" OF PLANT CENTER.
- (3) FINISH GRADE.
- (4) ROOT BALL.
- (5) BACKFILL. AMEND AND FERTILIZE ONLY AS RECOMMENDED IN SOIL FERTILITY ANALYSIS.
- (6) UNDISTURBED NATIVE SOIL.
- (7) 3" HIGH EARTHEN WATERING BASIN.
- (8) WEED FABRIC UNDER MULCH.

SHRUB AND PERENNIAL PLANTING



1) INSTALL EDGING SO THAT STAKES WILL BE ON INSIDE OF PLANTING BED. 2) BOTTOM OF EDGING SHALL BE BURIED A MINIMUM OF 1" BELOW FINISH GRADE.
 3) TOP OF MULCH SHALL BE 1" LOWER THAN TOP OF EDGING.

STEEL EDGING





EVERGREEN (800) 680-6630 15455 Dallas Pkwy., Ste 600 Addison, TX 75001 www.EvergreenDesignGroup.com EXAS REGISTRATION #14199

PRELIMINARY

FOR REVIEW ONLY

ot for construction purpose

CLAYMOORE ENGINEERING

ENGINEERING AND PLANNING

consultants DREW DONOSKY

o. <u>12565</u>1_{Date} <u>4/6/2022</u>

M

GENERAL GRADING AND PLANTING NOTES

- 1. BY SUBMITTING A PROPOSAL FOR THE LANDSCAPE PLANTING SCOPE OF WORK, THE CONTRACTOR CONFIRMS THAT HE HAS READ, AND WILL COMPLY WITH, THE ASSOCIATED NOTES, SPECIFICATIONS, AND DETAILS WITH THIS PROJECT.
- THE GENERAL CONTRACTOR IS RESPONSIBLE FOR REMOVING ALL EXISTING VEGETATION (EXCEPT WHERE NOTED TO REMAIN). IN THE CONTEXT OF THESE PLANS, NOTES, AND SPECIFICATIONS, "FINISH GRADE"
- REFERS TO THE FINAL ELEVATION OF THE SOIL SURFACE (NOT TOP OF MULCH) AS INDICATED ON THE GRADING PLANS. a. BEFORE STARTING WORK, THE LANDSCAPE CONTRACTOR SHALL VERIFY THAT THE ROUGH GRADES OF ALL LANDSCAPE AREAS ARE WITHIN +/-0.1' OF FINISH
- AREA AND PLANTING BED PREPARATION. b. CONSTRUCT AND MAINTAIN FINISH GRADES AS SHOWN ON GRADING PLANS, AND CONSTRUCT AND MAINTAIN SLOPES AS RECOMMENDED BY THE GEOTECHNICAL REPORT. ALL LANDSCAPE AREAS SHALL HAVE POSITIVE DRAINAGE AWAY FROM STRUCTURES AT THE MINIMUM SLOPE SPECIFIED IN THE REPORT AND ON THE GRADING PLANS, AND AREAS OF POTENTIAL PONDING SHALL BE REGRADED TO BLEND IN WITH THE SURROUNDING GRADES AND ELIMINATE PONDING

GRADE. SEE SPECIFICATIONS FOR MORE DETAILED INSTRUCTION ON TURF

- POTENTIAL. THE LANDSCAPE CONTRACTOR SHALL DETERMINE WHETHER OR NOT THE EXPORT OF ANY SOIL WILL BE NEEDED, TAKING INTO ACCOUNT THE ROUGH GRADE PROVIDED, THE AMOUNT OF SOIL AMENDMENTS TO BE ADDED (BASED ON A SOIL TEST, PER SPECIFICATIONS), AND THE FINISH GRADES TO BE **ESTABLISHED**
- d. ENSURE THAT THE FINISH GRADE IN SHRUB AREAS IMMEDIATELY ADJACENT TO WALKS AND OTHER WALKING SURFACES, AFTER INSTALLING SOIL AMENDMENTS. IS 3" BELOW THE ADJACENT FINISH SURFACE IN ORDER TO ALLOW FOR PROPER MULCH DEPTH. TAPER THE SOIL SURFACE TO MEET FINISH GRADE, AS SPECIFIED ON THE GRADING PLANS, AT APPROXIMATELY 18" AWAY FROM THE
- ENSURE THAT THE FINISH GRADE IN TURF AREAS IMMEDIATELY ADJACENT TO WALKS AND OTHER WALKING SURFACES, AFTER INSTALLING SOIL AMENDMENTS, IS 1" BELOW THE FINISH SURFACE OF THE WALKS. TAPER THE SOIL SURFACE TO MEET FINISH GRADE, AS SPECIFIED ON THE GRADING PLANS, AT APPROXIMATELY 18" AWAY FROM THE WALKS.
- SHOULD ANY CONFLICTS AND/OR DISCREPANCIES ARISE BETWEEN THE GRADING PLANS, GEOTECHNICAL REPORT, THESE NOTES AND PLANS, AND ACTUAL CONDITIONS, THE CONTRACTOR SHALL IMMEDIATELY BRING SUCH ITEMS TO THE ATTENTION OF THE LANDSCAPE ARCHITECT, GENERAL CONTRACTOR, AND OWNER.
- 4. ALL PLANT LOCATIONS ARE DIAGRAMMATIC. ACTUAL LOCATIONS SHALL BE VERIFIED WITH THE LANDSCAPE ARCHITECT OR DESIGNER PRIOR TO PLANTING. THE LANDSCAPE CONTRACTOR SHALL ENSURE THAT ALL REQUIREMENTS OF THE PERMITTING AUTHORITY ARE MET (I.E., MINIMUM PLANT QUANTITIES, PLANTING METHODS, TREE PROTECTION METHODS, ETC.).
- a. THE LANDSCAPE CONTRACTOR IS RESPONSIBLE FOR DETERMINING PLANT QUANTITIES; PLANT QUANTITIES SHOWN ON LEGENDS AND CALLOUTS ARE FOR GENERAL INFORMATION ONLY. IN THE EVENT OF A DISCREPANCY BETWEEN THE PLAN AND THE PLANT LEGEND, THE PLANT QUANTITY AS SHOWN ON THE PLAN (FOR INDIVIDUAL SYMBOLS) OR CALLOUT (FOR GROUNDCOVER PATTERNS) SHALL TAKE PRECEDENCE.
- NO SUBSTITUTIONS OF PLANT MATERIALS SHALL BE ALLOWED WITHOUT THE WRITTEN PERMISSION OF THE LANDSCAPE ARCHITECT. IF SOME OF THE PLANTS ARE NOT AVAILABLE, THE LANDSCAPE CONTRACTOR SHALL NOTIFY THE
- LANDSCAPE ARCHITECT IN WRITING (VIA PROPER CHANNELS). THE CONTRACTOR SHALL, AT A MINIMUM, PROVIDE REPRESENTATIVE PHOTOS OF ALL PLANTS PROPOSED FOR THE PROJECT. THE CONTRACTOR SHALL ALLOW THE LANDSCAPE ARCHITECT AND THE OWNER/OWNER'S REPRESENTATIVE TO INSPECT, AND APPROVE OR REJECT, ALL PLANTS DELIVERED TO THE JOBSITE.
- REFER TO SPECIFICATIONS FOR ADDITIONAL REQUIREMENTS FOR SUBMITTALS. 5. THE CONTRACTOR SHALL MAINTAIN THE LANDSCAPE IN A HEALTHY CONDITION FOR 90 DAYS AFTER ACCEPTANCE BY THE OWNER. REFER TO SPECIFICATIONS FOR CONDITIONS OF ACCEPTANCE FOR THE START OF THE MAINTENANCE PERIOD, AND FOR FINAL ACCEPTANCE AT THE END
- MAINTENANCE PERIOD. 6. SEE SPECIFICATIONS AND DETAILS FOR FURTHER REQUIREMENTS.

DUWEST ROCKWALL, TX

LEGAL DESCRIPTION AND OR ADDRESS:

STONE CREEK BALANCE LTD ABSTRACT. NO 131 8.684 AC (378,275 SF)

OWNER: DuWEST REALTY, LLC 4403 N.CENTRAL EXWAY SUITE #200 DALLAS, TX 75025 CONTACT: BOWEN HENDRIX

PH: 214.918.1804

PH: 817.281.0572

APPLICANT:

CLAYMOORE ENGINEERING, INC. 1903 CENTRAL DRIVE, SUITE #406 BEDFORD, TX 76021 CONTACT: DREW DONOSKY

> CASE NUMBER Z2022-003

I HEREBY CERTIFY THAT THE ABOVE AND FOREGOING SITE PLAN FOR A DEVELOPMENT IN THE CITY OF ROCKWALL, TEXAS, WAS APPROVED BY THE PLANNING AND ZONING COMMISSION OF THE CITY OF ROCKWALL ON THE _____ DAY OF _

WITNESS OUR HANDS THIS ____ DAY OF

PLANNING AND ZONING COMMISSION, CHAIRMAN

DIRECTOR OF PLANNING AND ZONING

CASE # SP2022-012

PLANTING SPECIFICATIONS

A. QUALIFICATIONS OF LANDSCAPE CONTRACTOR ALL LANDSCAPE WORK SHOWN ON THESE PLANS SHALL BE PERFORMED BY A SINGLE FIRM SPECIALIZING IN LANDSCAPE PLANTING.

A LIST OF SUCCESSFULLY COMPLETED PROJECTS OF THIS TYPE, SIZE AND NATURE MAY BE

REQUESTED BY THE OWNER FOR FURTHER QUALIFICATION MEASURES. THE LANDSCAPE CONTRACTOR SHALL HOLD A VALID NURSERY AND FLORAL CERTIFICATE ISSUED BY THE TEXAS DEPARTMENT OF AGRICULTURE, AS WELL AS OPERATE UNDER A COMMERCIAL PESTICIDE APPLICATOR LICENSE ISSUED BY EITHER THE TEXAS DEPARTMENT OF AGRICULTURE OR THE TEXAS

WORK COVERED BY THESE SECTIONS INCLUDES THE FURNISHING AND PAYMENT OF ALL MATERIALS, LABOR, SERVICES, EQUIPMENT, LICENSES, TAXES AND ANY OTHER ITEMS THAT ARE NECESSARY FOR THE EXECUTION, INSTALLATION AND COMPLETION OF ALL WORK, SPECIFIED HEREIN AND / OR SHOWN ON THE LANDSCAPE PLANS, NOTES, AND DETAILS.

ALL WORK SHALL BE PERFORMED IN ACCORDANCE WITH ALL APPLICABLE LAWS, CODES AND REGULATIONS REQUIRED BY AUTHORITIES HAVING JURISDICTION OVER SUCH WORK, INCLUDING ALL INSPECTIONS AND PERMITS REQUIRED BY FEDERAL. STATE AND LOCAL AUTHORITIES IN SUPPLY. TRANSPORTATION AND INSTALLATION OF MATERIALS.

THE LANDSCAPE CONTRACTOR SHALL VERIFY THE LOCATION OF ALL UNDERGROUND UTILITY LINES (WATER, SEWER, ELECTRICAL, TELEPHONE, GAS, CABLE, TELEVISION, ETC.) PRIOR TO THE START OF

PRODUCTS

A. ALL MANUFACTURED PRODUCTS SHALL BE NEW.

B CONTAINER AND BALLED-AND-BURLAPPED PLANTS: FURNISH NURSERY-GROWN PLANTS COMPLYING WITH ANSI Z60.1-2014. PROVIDE WELL-SHAPED. FULLY BRANCHED. HEALTHY, VIGOROUS STOCK FREE OF DISEASE, INSECTS, EGGS, LARVAE, AND DEFECTS SUCH AS KNOTS SUN SCALD INJURIES ABRASIONS AND DISFIGUREMENT. ALL PLANTS WITHIN A SPECIES SHALL HAVE SIMILAR SIZE, AND SHALL BE OF A FORM TYPICAL FOR THE SPECIES. ALL TREES SHALL BE OBTAINED FROM SOURCES WITHIN 200 MILES OF THE PROJECT SITE. AND WITH SIMILAR

CLIMACTIC CONDITIONS. ROOT SYSTEMS SHALL BE HEALTHY, DENSELY BRANCHED ROOT SYSTEMS, NON-POT-BOUND, FREE FROM ENCIRCLING AND/OR GIRDLING ROOTS, AND FREE FROM ANY OTHER ROOT DEFECTS (SUCH AS

TREES MAY BE PLANTED FROM CONTAINERS OR BALLED-AND-BURLAPPED (B&B), UNLESS SPECIFIED ON THE PLANTING LEGEND. BARE-ROOT TREES ARE NOT ACCEPTABLE.

ANY PLANT DEEMED UNACCEPTABLE BY THE LANDSCAPE ARCHITECT OR OWNER SHALL BE IMMEDIATELY REMOVED FROM THE SITE AND SHALL BE REPLACED WITH AN ACCEPTBLE PLANT OF LIKE TYPE AND SIZE AT THE CONTRACTOR'S OWN EXPENSE. ANY PLANTS APPEARING TO BE UNHEALTHY, EVEN IF DETERMINED TO STILL BE ALIVE, SHALL NOT BE ACCEPTED. THE LANDSCAPE ARCHITECT AND OWNER SHALL BE THE SOLE JUDGES AS TO THE ACCEPTABILITY OF PLANT MATERIAL

ALL TREES SHALL BE STANDARD IN FORM, UNLESS OTHERWISE SPECIFIED. TREES WITH CENTRAL LEADERS WILL NOT BE ACCEPTED IF LEADER IS DAMAGED OR REMOVED. PRUNE ALL DAMAGED TWIGS

CALIPER MEASUREMENTS FOR STANDARD (SINGLE TRUNK) TREES SHALL BE AS FOLLOWS: SIX INCHES ABOVE THE ROOT FLARE FOR TREES UP TO AND INCLUDING FOUR INCHES IN CALIPER, AND TWELVE

INCHES ABOVE THE ROOT FLARE FOR TREES EXCEEDING FOUR INCHES IN CALIPER. MULTI-TRUNK TREES SHALL BE MEASURED BY THEIR OVERALL HEIGHT, MEASURED FROM THE TOP OF THE ROOT BALL. WHERE CALIPER MEASUREMENTS ARE USED, THE CALIPER SHALL BE CALCULATED AS ONE-HALF OF THE SUM OF THE CALIPER OF THE THREE LARGEST TRUNKS.

ANY TREE OR SHRUB SHOWN TO HAVE EXCESS SOIL PLACED ON TOP OF THE ROOT BALL, SO THAT THE ROOT FLARE HAS BEEN COMPLETELY COVERED, SHALL BE REJECTED. C. SOD: PROVIDE WELL-ROOTED SOD OF THE VARIETY NOTED ON THE PLANS. SOD SHALL BE CUT FROM HEALTHY, MATURE TURF WITH SOIL THICKNESS OF 3/4" TO 1". EACH PALLET OF SOD SHALL BE

ACCOMPANIED BY A CERTIFICATE FROM SUPPLIER STATING THE COMPOSITION OF THE SOD. D. TOPSOIL: SANDY TO CLAY LOAM TOPSOIL, FREE OF STONES LARGER THAN ½ INCH. FOREIGN MATTER

PLANTS ROOTS AND SEEDS COMPOST: WELL-COMPOSTED, STABLE, AND WEED-FREE ORGANIC MATTER, pH RANGE OF 5.5 TO 8; MOISTURE CONTENT 35 TO 55 PERCENT BY WEIGHT: 100 PERCENT PASSING THROUGH 3/4-INCH SIEVE SOLUBLE SALT CONTENT OF 5 TO 10 DECISIEMENS/M: NOT EXCEEDING 0.5 PERCENT INERT CONTAMINANTS AND FREE OF SUBSTANCES TOXIC TO PLANTINGS. NO MANURE OR ANIMAL-BASED PRODUCTS SHALL BE

F. FERTILIZER: GRANULAR FERTILIZER CONSISTING OF NITROGEN, PHOSPHORUS, POTASSIUM, AND OTHER NUTRIENTS IN PROPORTIONS, AMOUNTS, AND RELEASE RATES RECOMMENDED IN A SOIL REPORT FROM A QUALIFIED SOIL-TESTING AGENCY (SEE BELOW)

G. MULCH: SIZE AND TYPE AS INDICATED ON PLANS, FREE FROM DELETERIOUS MATERIALS AND SUITABLE AS A TOP DRESSING OF TREES AND SHRUBS. H. TREE STAKING AND GUYING

STAKES: 6' LONG GREEN METAL T-POSTS.

GUY AND TIE WIRE: ASTM A 641, CLASS 1, GALVANIZED-STEEL WIRE, 2-STRAND, TWISTED, 0.106 INCH

STRAP CHAFING GUARD: REINFORCED NYLON OR CANVAS AT LEAST 1-1/2 INCH WIDE, WITH GROMMETS TO PROTECT TREE TRUNKS FROM DAMAGE. STEEL EDGING: PROFESSIONAL STEEL EDGING, 14 GAUGE THICK X 4 INCHES WIDE, FACTORY PAINTED DARK

GREEN. ACCEPTABLE MANUFACTURERS INCLUDE COL-MET OR APPROVED EQUAL. PRE-EMERGENT HERBICIDES: ANY GRANULAR, NON-STAINING PRE-EMERGENT HERBICIDE THAT IS LABELED FOR THE SPECIFIC ORNAMENTALS OR TURF ON WHICH IT WILL BE UTILIZED. PRE-EMERGENT HERBICIDES SHALL BE APPLIED PER THE MANUFACTURER'S LABELED RATES.

BEFORE STARTING WORK, THE LANDSCAPE CONTRACTOR SHALL VERIFY THAT THE GRADE OF ALL LANDSCAPE AREAS ARE WITHIN +/-0.1' OF FINISH GRADE. THE CONTRACTOR SHALL NOTIFY THE SOIL TESTING:

a. AFTER FINISH GRADES HAVE BEEN ESTABLISHED, CONTRACTOR SHALL HAVE SOIL SAMPLES FROM THE PROJECT'S LANDSCAPE AREAS TESTED BY AN ESTABLISHED SOIL TESTING LABORATORY. EACH SAMPLE SUBMITTED TO THE LAB SHALL CONTAIN NO LESS THAN ONE QUART OF SOIL TAKEN FROM BETWEEN THE SOIL SURFACE AND 6" DEPTH. IF NO SAMPLE LOCATIONS ARE INDICATED ON THE PLANS, THE CONTRACTOR SHALL TAKE A MINIMUM OF THREE SAMPLES FROM VARIOUS REPRESENTATIVE LOCATIONS FOR TESTING.

THE CONTRACTOR SHALL HAVE THE SOIL TESTING LABORATORY PROVIDE RESULTS FOR THE FOLLOWING: SOIL TEXTURAL CLASS, GENERAL SOIL FERTILITY, pH, ORGANIC MATTER CONTENT, SALT (CEC), LIME, SODIUM ADSORPTION RATIO (SAR) AND BORON CONTENT.

THE CONTRACTOR SHALL ALSO SUBMIT THE PROJECT'S PLANT LIST TO THE LABORATORY ALONG WITH THE SOIL SAMPLES. THE SOIL REPORT PRODUCED BY THE LABORATORY SHALL CONTAIN RECOMMENDATIONS FOR THE FOLLOWING (AS APPROPRIATE): SEPARATE SOIL PREPARATION AND BACKFILL MIX RECOMMENDATIONS FOR GENERAL ORNAMENTAL PLANTS, XERIC PLANTS, TURF, AND NATIVE SEED, AS WELL AS PRE-PLANT FERTILIZER APPLICATIONS AND RECOMMENDATIONS FOR ANY

OTHER SOIL RELATED ISSUES. THE REPORT SHALL ALSO PROVIDE A FERTILIZER PROGRAM FOR THE ESTABLISHMENT PERIOD AND FOR LONG-TERM MAINTENANCE. THE CONTRACTOR SHALL INSTALL SOIL AMENDMENTS AND FERTILIZERS PER THE SOILS REPORT RECOMMENDATIONS. ANY CHANGE IN COST DUE TO THE SOIL REPORT RECOMMENDATIONS, EITHER NCREASE OR DECREASE, SHALL BE SUBMITTED TO THE OWNER WITH THE REPORT.

TURF: INCORPORATE THE FOLLOWING AMENDMENTS INTO THE TOP 8" OF SOIL BY MEANS OF ROTOTILLING AFTER CROSS-RIPPING:

FOR BIDDING PURPOSES ONLY, THE SOIL PREPARATION SHALL CONSIST OF THE FOLLOWING

NITROGEN STABILIZED ORGANIC AMENDMENT - 4 CU. YDS. PER 1,000 S.F. PREPLANT TURF FERTILIZER (10-20-10 OR SIMILAR, SLOW RELEASE, ORGANIC) - 15 LBS PER 1,000

"CLAY BUSTER" OR EQUAL - USE MANUFACTURER'S RECOMMENDED RATE TREES, SHRUBS, AND PERENNIALS: INCORPORATE THE FOLLOWING AMENDMENTS INTO THE TOP

8" OF SOIL BY MEANS OF ROTOTILLING AFTER CROSS-RIPPING: NITROGEN STABILIZED ORGANIC AMENDMENT - 4 CU. YDS. PER 1.000 S.F.

12-12-12 FERTILIZER (OR SIMILAR, ORGANIC, SLOW RELEASE) - 10 LBS. PER CU. YD. "CLAY BUSTER" OR EQUAL - USE MANUFACTURER'S RECOMMENDED RATE IRON SULPHATE - 2 LBS. PER CU. YD.

IN THE CONTEXT OF THESE PLANS, NOTES, AND SPECIFICATIONS, "FINISH GRADE" REFERS TO THE FINAL ELEVATION OF THE SOIL SURFACE (NOT TOP OF MULCH) AS INDICATED ON THE GRADING PLANS. a. BEFORE STARTING WORK, THE LANDSCAPE CONTRACTOR SHALL VERIFY THAT THE ROUGH GRADES OF ALL LANDSCAPE AREAS ARE WITHIN +/-0.1' OF FINISH GRADE. SEE SPECIFICATIONS

FOR MORE DETAILED INSTRUCTION ON TURF AREA AND PLANTING BED PREPARATION. CONSTRUCT AND MAINTAIN FINISH GRADES AS SHOWN ON GRADING PLANS, AND CONSTRUCT AND MAINTAIN SLOPES AS RECOMMENDED BY THE GEOTECHNICAL REPORT. ALL LANDSCAPE AREAS SHALL HAVE POSITIVE DRAINAGE AWAY FROM STRUCTURES AT THE MINIMUM SLOPE SPECIFIED IN THE REPORT AND ON THE GRADING PLANS, AND AREAS OF POTENTIAL PONDING SHALL BE REGRADED TO BLEND IN WITH THE SURROUNDING GRADES AND ELIMINATE PONDING

THE LANDSCAPE CONTRACTOR SHALL DETERMINE WHETHER OR NOT THE EXPORT OF ANY SOIL WILL BE NEEDED, TAKING INTO ACCOUNT THE ROUGH GRADE PROVIDED, THE AMOUNT OF SOIL AMENDMENTS TO BE ADDED (BASED ON A SOIL TEST, PER SPECIFICATIONS), AND THE FINISH

GRADES TO BE ESTABLISHED. ENSURE THAT THE FINISH GRADE IN SHRUB AREAS IMMEDIATELY ADJACENT TO WALKS AND OTHER WALKING SURFACES, AFTER INSTALLING SOIL AMENDMENTS, IS 3" BELOW THE ADJACENT FINISH SURFACE, IN ORDER TO ALLOW FOR PROPER MULCH DEPTH. TAPER THE SOIL SURFACE TO MEET FINISH GRADE, AS SPECIFIED ON THE GRADING PLANS, AT APPROXIMATELY 18" AWAY

ENSURE THAT THE FINISH GRADE IN TURF AREAS IMMEDIATELY ADJACENT TO WALKS AND OTHER WALKING SURFACES, AFTER INSTALLING SOIL AMENDMENTS, IS 1" BELOW THE FINISH SURFACE OF THE WALKS. TAPER THE SOIL SURFACE TO MEET FINISH GRADE, AS SPECIFIED ON THE GRADING PLANS, AT APPROXIMATELY 18" AWAY FROM THE WALKS.

SHOULD ANY CONFLICTS AND/OR DISCREPANCIES ARISE BETWEEN THE GRADING PLANS, GEOTECHNICAL REPORT, THESE NOTES AND PLANS, AND ACTUAL CONDITIONS, THE CONTRACTOR SHALL IMMEDIATELY BRING SUCH ITEMS TO THE ATTENTION OF THE LANDSCAPE ARCHITECT, GENERAL CONTRACTOR, AND OWNER.

ONCE SOIL PREPARATION IS COMPLETE, THE LANDSCAPE CONTRACTOR SHALL ENSURE THAT THERE ARE NO DEBRIS, TRASH, OR STONES LARGER THAN 1" REMAINING IN THE TOP 6" OF SOIL

B. SUBMITTALS

THE CONTRACTOR SHALL PROVIDE SUBMITTALS AND SAMPLES, IF REQUIRED, TO THE LANDSCAPE ARCHITECT, AND RECEIVE APPROVAL IN WRITING FOR SUCH SUBMITTALS BEFORE WORK COMMENCES. SUBMITTALS SHALL INCLUDE PHOTOS OF PLANTS WITH A RULER OR MEASURING STICK FOR SCALE. PHOTOS OR SAMPLES OF ANY REQUIRED MULCHES, AND SOIL TEST RESULTS AND PREPARATION RECOMMENDATIONS FROM THE TESTING LAB (INCLUDING COMPOST AND FERTILIZER RATES AND TYPES, AND OTHER AMENDMENTS FOR TREE/SHRUB, TURF, AND SEED AREAS AS MAY BE

SUBMITTALS SHALL ALSO INCLUDE MANUFACTURER CUT SHEETS FOR PLANTING ACCESSORIES SUCH AS TREE STAKES AND TIES, EDGING, AND LANDSCAPE FABRICS (IF ANY).

WHERE MULTIPLE ITEMS ARE SHOWN ON A PAGE, THE CONTRACTOR SHALL CLEARLY INDICATE THE C. GENERAL PLANTING

REMOVE ALL NURSERY TAGS AND STAKES FROM PLANTS. EXCEPT IN AREAS TO BE PLANTED WITH ORNAMENTAL GRASSES, APPLY PRE-EMERGENT HERBICIDES

AT THE MANUFACTURER'S RECOMMENDED RATE.

TRENCHING NEAR EXISTING TREES: CONTRACTOR SHALL NOT DISTURB ROOTS 1-1/2" AND LARGER IN DIAMETER WITHIN THE CRITICAL ROOT ZONE (CRZ) OF EXISTING TREES, AND SHALL EXERCISE ALL POSSIBLE CARE AND PRECAUTIONS TO AVOID INJURY TO TREE ROOTS, TRUNKS, AND BRANCHES. THE CRZ IS DEFINED AS A CIRCULAR AREA EXTENDING OUTWARD FROM THE TREE TRUNK, WITH A RADIUS EQUAL TO 1' FOR EVERY 1" OF TRUNK DIAMETER-AT-BREAST-HEIGHT (4.5' ABOVE THE AVERAGE GRADE AT THE TRUNK)

ALL EXCAVATION WITHIN THE CRZ SHALL BE PERFORMED USING HAND TOOLS. NO MACHINE EXCAVATION OR TRENCHING OF ANY KIND SHALL BE ALLOWED WITHIN THE CRZ. ALTER ALIGNMENT OF PIPE TO AVOID TREE ROOTS 1-1/2" AND LARGER IN DIAMETER. WHERE TREE ROOTS 1-1/2" AND LARGER IN DIAMETER ARE ENCOUNTERED IN THE FIELD, TUNNEL UNDER SUCH ROOTS. WRAP EXPOSED ROOTS WITH SEVERAL LAYERS OF BURLAP AND KEEP MOIST.

CLOSE ALL TRENCHES WITHIN THE CANOPY DRIP LINES WITHIN 24 HOURS. ALL SEVERED ROOTS SHALL BE HAND PRUNED WITH SHARP TOOLS AND ALLOWED TO AIR-DRY. DO NOT USE ANY SORT OF SEALERS OR WOUND PAINTS.

D. TREE PLANTING TREE PLANTING HOLES SHALL BE EXCAVATED TO MINIMUM WIDTH OF TWO TIMES THE WIDTH OF THE ROOTBALL, AND TO A DEPTH EQUAL TO THE DEPTH OF THE ROOTBALL LESS TWO TO FOUR INCHES. SCARIFY THE SIDES AND BOTTOM OF THE PLANTING HOLE PRIOR TO THE PLACEMENT OF THE TREE.

REMOVE ANY GLAZING THAT MAY HAVE BEEN CAUSED DURING THE EXCAVATION OF THE HOLE. FOR CONTAINER AND BOX TREES, TO REMOVE ANY POTENTIALLY GIRDLING ROOTS AND OTHER ROOT DEFECTS. THE CONTRACTOR SHALL SHAVE A 1" LAYER OFF OF THE SIDES AND BOTTOM OF THE ROOTBALL OF ALL TREES JUST BEFORE PLACING INTO THE PLANTING PIT. DO NOT "TEASE" ROOTS

OUT FROM THE ROOTBALL. INSTALL THE TREE ON UNDISTURBED SUBGRADE SO THAT THE TOP OF THE ROOTBALL IS TWO TO FOUR INCHES ABOVE THE SURROUNDING GRADE.

BACKFILL THE TREE HOLE UTILIZING THE EXISTING TOPSOIL FROM ON-SITE. ROCKS LARGER THAN 1" DIA. AND ALL OTHER DEBRIS SHALL BE REMOVED FROM THE SOIL PRIOR TO THE BACKFILL. SHOULD ADDITIONAL SOIL BE REQUIRED TO ACCOMPLISH THIS TASK, USE STORED TOPSOIL FROM ON-SITE OR IMPORT ADDITIONAL TOPSOIL FROM OFF-SITE AT NO ADDITIONAL COST TO THE OWNER. IMPORTED TOPSOIL SHALL BE OF SIMILAR TEXTURAL CLASS AND COMPOSITION IN THE ON-SITE SOIL.

TREES SHALL NOT BE STAKED UNLESS LOCAL CONDITIONS (SUCH AS HEAVY WINDS OR SLOPES) REQUIRE STAKES TO KEEP TREES UPRIGHT. SHOULD STAKING BE REQUIRED, THE TOTAL NUMBER OF TREE STAKES (BEYOND THE MINIMUMS LISTED BELOW) WILL BE LEFT TO THE LANDSCAPE CONTRACTOR'S DISCRETION. SHOULD ANY TREES FALL OR LEAN, THE LANDSCAPE CONTRACTOR SHALL STRAIGHTEN THE TREE, OR REPLACE IT SHOULD IT BECOME DAMAGED. TREE STAKING SHALL ADHERE TO THE FOLLOWING GUIDELINES:

TWO STAKES PER TREE a. 1"-2" TREES THREE STAKES PER TREE 2-1/2"-4" TREES

TREES OVER 4" CALIPER GUY AS NEEDED

THREE STAKES PER TREE MINIMUM, QUANTITY AND POSITIONS AS MUI TI-TRUNK TREES NEEDED TO STABILIZE THE TREE MULTI-TRUNK TREES THREE STAKES PER TREE MINIMUM, QUANTITY AND POSITIONS AS NEEDED TO STABILIZE THE TREE

UPON COMPLETION OF PLANTING, CONSTRUCT AN EARTH WATERING BASIN AROUND THE TRFF COVER THE INTERIOR OF THE TREE RING WITH THE WEED BARRIER CLOTH AND TOPDRESS WITH MULCH (TYPE AND DEPTH PER PLANS). E. SHRUB, PERENNIAL, AND GROUNDCOVER PLANTING

DIG THE PLANTING HOLES TWICE AS WIDE AND 2" LESS DEEP THAN EACH PLANT'S ROOTBALL. INSTALL THE PLANT IN THE HOLE. BACKFILL AROUND THE PLANT WITH SOIL AMENDED PER SOIL TEST

INSTALL THE WEED BARRIER CLOTH, OVERLAPPING IT AT THE ENDS. UTILIZE STEEL STAPLES TO KEEP THE WEED BARRIER CLOTH IN PLACE. WHEN PLANTING IS COMPLETE, INSTALL MULCH (TYPE AND DEPTH PER PLANS) OVER ALL PLANTING BEDS, COVERING THE ENTIRE PLANTING AREA.

SOD VARIETY TO BE AS SPECIFIED ON THE LANDSCAPE PLAN.

LAY SOD WITHIN 24 HOURS FROM THE TIME OF STRIPPING. DO NOT LAY IF THE GROUND IS FROZEN. LAY THE SOD TO FORM A SOLID MASS WITH TIGHTLY FITTED JOINTS. BUTT ENDS AND SIDES OF SOD STRIPS - DO NOT OVERLAP. STAGGER STRIPS TO OFFSET JOINTS IN ADJACENT COURSES.

ROLL THE SOD TO ENSURE GOOD CONTACT OF THE SOD'S ROOT SYSTEM WITH THE SOIL

WATER THE SOD THOROUGHLY WITH A FINE SPRAY IMMEDIATELY AFTER PLANTING TO OBTAIN AT LEAST SIX INCHES OF PENETRATION INTO THE SOIL BELOW THE SOD.

INSTALL MULCH TOPDRESSING, TYPE AND DEPTH PER MULCH NOTE, IN ALL PLANTING AREAS AND DO NOT INSTALL MULCH WITHIN 6" OF TREE ROOT FLARE AND WITHIN 24" OF HABITABLE STRUCTURES, EXCEPT AS MAY BE NOTED ON THESE PLANS. MULCH COVER WITHIN 6" OF CONCRETE WALKS AND

CURBS SHALL NOT PROTRUDE ABOVE THE FINISH SURFACE OF THE WALKS AND CURBS. MULCH COVER WITHIN 12" OF WALLS SHALL BE AT LEAST 3" LOWER THAN THE TOP OF WALL DURING LANDSCAPE PREPARATION AND PLANTING, KEEP ALL PAVEMENT CLEAN AND ALL WORK AREAS

IN A NEAT ORDERLY CONDITION DISPOSED LEGALLY OF ALL EXCAVATED MATERIALS OF THE PROJECT SITE INSPECTION AND ACCEPTANCE

UPON COMPLETION OF THE WORK, THE LANDSCAPE CONTRACTOR SHALL PROVIDE THE SITE CLEAN, FREE OF DEBRIS AND TRASH, AND SUITABLE FOR USE AS INTENDED. THE LANDSCAPE CONTRACTOR SHALL THEN REQUEST AN INSPECTION BY THE OWNER TO DETERMINE FINAL ACCEPTABILITY. WHEN THE INSPECTED PLANTING WORK DOES NOT COMPLY WITH THE CONTRACT DOCUMENTS. THE LANDSCAPE CONTRACTOR SHALL REPLACE AND/OR REPAIR THE REJECTED WORK TO THE OWNER'S

SATISFACTION WITHIN 24 HOURS. THE LANDSCAPE MAINTENANCE PERIOD WILL NOT COMMENCE UNTIL THE LANDSCAPE WORK HAS BEEN RE-INSPECTED BY THE OWNER AND FOUND TO BE ACCEPTABLE. AT THAT TIME, A WRITTEN NOTICE OF FINAL ACCEPTANCE WILL BE ISSUED BY THE OWNER, AND THE MAINTENANCE AND

LANDSCAPE MAINTENANCE

THE LANDSCAPE CONTRACTOR SHALL BE RESPONSIBLE FOR THE MAINTENANCE OF ALL WORK SHOWN ON THESE PLANS FOR 90 DAYS BEYOND FINAL ACCEPTANCE OF ALL LANDSCAPE WORK BY THE OWNER. LANDSCAPE MAINTENANCE SHALL INCLUDE WEEKLY SITE VISITS FOR THE FOLLOWING ACTIONS (AS APPROPRIATE): PROPER PRUNING, RESTAKING OF TREES, RESETTING OF PLANTS THAT HAVE SETTLED, MOWING AND AERATION OF LAWNS, WEEDING, TREATING FOR INSECTS AND DISEASES, REPLACEMENT OF MULCH, REMOVAL OF LITTER, REPAIRS TO THE IRRIGATION SYSTEM DUE TO FAULTY PARTS AND/OR WORKMANSHIP, AND THE APPROPRIATE WATERING OF ALL PLANTINGS. THE LANDSCAPE CONTRACTOR SHALL MAINTAIN THE IRRIGATION SYSTEM IN PROPER WORKING ORDER, WITH SCHEDULING ADJUSTMENTS BY SEASON TO MAXIMIZE WATER CONSERVATION. SHOULD SEEDED AND/OR SODDED AREAS NOT BE COVERED BY AN AUTOMATIC IRRIGATION SYSTEM.

THE LANDSCAPE CONTRACTOR SHALL BE RESPONSIBLE FOR WATERING THESE AREAS AND OBTAINING A FULL. HEALTHY STAND OF PLANTS AT NO ADDITIONAL COST TO THE OWNER. TO ACHIEVE FINAL ACCEPTANCE AT THE END OF THE MAINTENANCE PERIOD, ALL OF THE FOLLOWING

CONDITIONS MUST OCCUR: a. THE LANDSCAPE SHALL SHOW ACTIVE, HEALTHY GROWTH (WITH EXCEPTIONS MADE FOR SEASONAL DORMANCY). ALL PLANTS NOT MEETING THIS CONDITION SHALL BE REJECTED AND

REPLACED BY HEALTHY PLANT MATERIAL PRIOR TO FINAL ACCEPTANCE. ALL HARDSCAPE SHALL BE CLEANED PRIOR TO FINAL ACCEPTANCE. SODDED AREAS MUST BE ACTIVELY GROWING AND MUST REACH A MINIMUM HEIGHT OF 1 1/2 INCHES BEFORE FIRST MOWING. BARE AREAS LARGER THAN TWELVE SQUARE INCHES MUST BE RESODDED (AS APPROPRIATE) PRIOR TO FINAL ACCEPTANCE. ALL SODDED TURF SHALL BE

NEATLY MOWED K. WARRANTY PERIOD, PLANT GUARANTEE AND REPLACEMENTS THE LANDSCAPE CONTRACTOR SHALL GUARANTEE ALL TREES, SHRUBS, PERENNIALS, SOD, AND IRRIGATION SYSTEMS FOR A PERIOD OF <u>ONE YEAR</u> FROM THE DATE OF THE OWNER'S FINAL

ACCEPTANCE (90 DAYS FOR ANNUAL PLANTS). THE CONTRACTOR SHALL REPLACE, AT HIS OWN EXPENSE AND TO THE SATISFACTION OF THE OWNER, ANY PLANTS WHICH DIE IN THAT TIME, OR REPAIR ANY PORTIONS OF THE IRRIGATION SYSTEM WHICH OPERATE IMPROPERLY. AFTER THE INITIAL MAINTENANCE PERIOD AND DURING THE GUARANTEE PERIOD, THE LANDSCAPE

CONTRACTOR SHALL ONLY BE RESPONSIBLE FOR REPLACEMENT OF PLANTS WHEN PLANT DEATH CANNOT BE ATTRIBUTED DIRECTLY TO OVERWATERING OR OTHER DAMAGE BY HUMAN ACTIONS. PROVIDE A MINIMUM OF (2) COPIES OF RECORD DRAWINGS TO THE OWNER UPON COMPLETION OF WORK. A RECORD DRAWING IS A RECORD OF ALL CHANGES THAT OCCURRED IN THE FIELD AND THAT ARE DOCUMENTED THROUGH CHANGE ORDERS, ADDENDA, OR CONTRACTOR/CONSULTANT DRAWING MARKUPS.









EXAS REGISTRATION #14199

PRELIMINAR FOR REVIEW ONLY ot for construction purpose: **CLAYMOORE ENGINEERING** ENGINEERING AND PLANNING DREW DONOSKY _{Io.} <u>12565</u>1_{Date} <u>4/6/202</u>

LEGAL DESCRIPTION AND OR ADDRESS: STONE CREEK BALANCE LTD ABSTRACT. NO 131 8.684 AC (378,275 SF)

DUWEST ROCKWALL, TX

OWNER: DuWEST REALTY, LLC 4403 N.CENTRAL EXWAY SUITE #200 DALLAS, TX 75025 **CONTACT: BOWEN HENDRIX** PH: 214.918.1804

CLAYMOORE ENGINEERING, INC 1903 CENTRAL DRIVE, SUITE #406 BEDFORD, TX 76021 CONTACT: DREW DONOSKY

PH: 817.281.0572

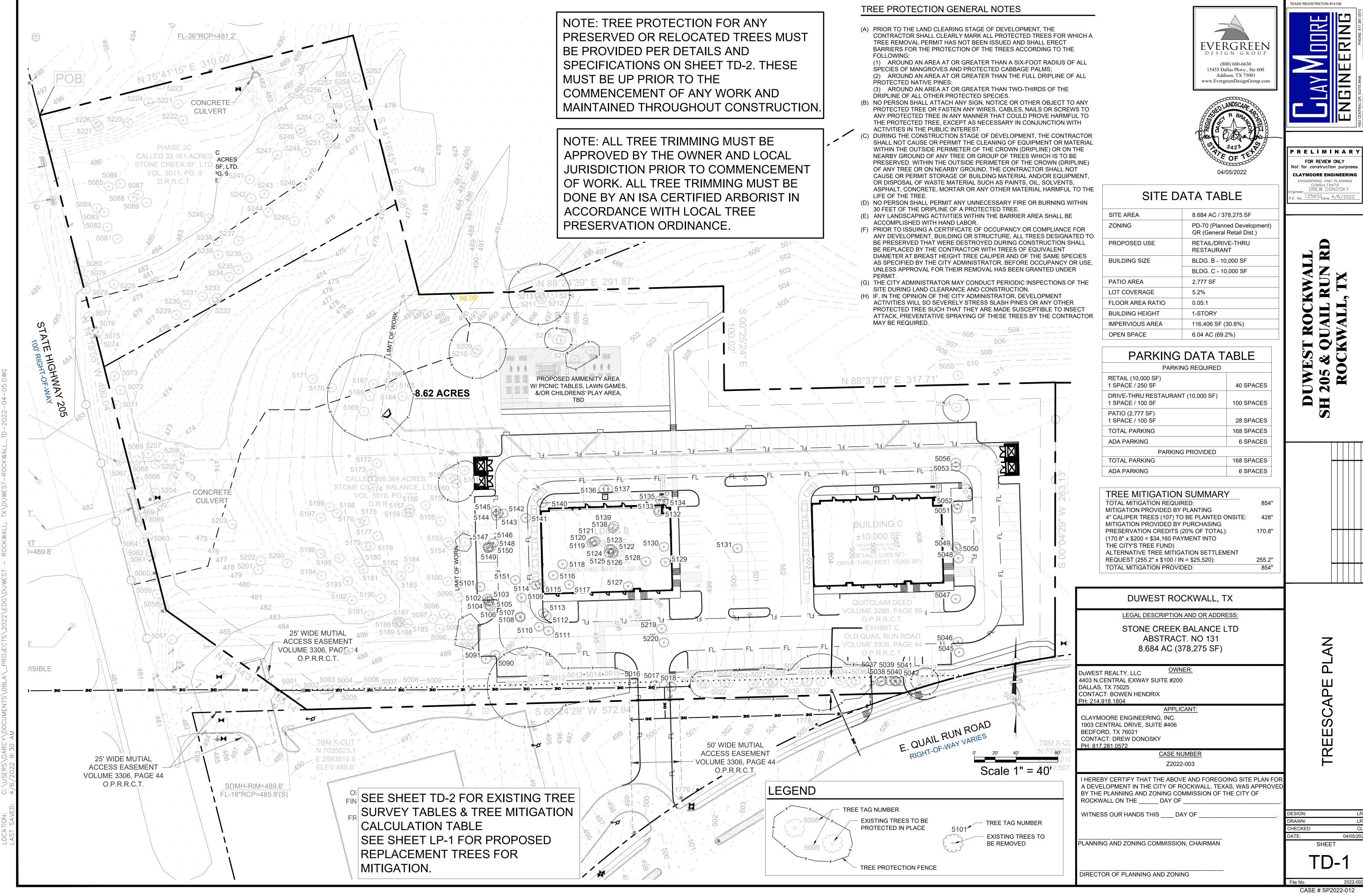
CASE NUMBER Z2022-003

I HEREBY CERTIFY THAT THE ABOVE AND FOREGOING SITE PLAN FOI A DEVELOPMENT IN THE CITY OF ROCKWALL, TEXAS, WAS APPROVED BY THE PLANNING AND ZONING COMMISSION OF THE CITY OF ROCKWALL ON THE _____ DAY OF

WITNESS OUR HANDS THIS ____ DAY OF

PLANNING AND ZONING COMMISSION, CHAIRMAN

DIRECTOR OF PLANNING AND ZONING



EXIS	STING TREE	
TAG	TREE TABLE	DBH (INCHES)
5001	CEDAR ELM	22
5002	CEDAR ELM	10
5002	CEDAR ELM	10
5004	CEDAR ELM	10
5004	HACKBERRY	24
		14
5006	CEDAR ELM	
5007	HACKBERRY	12
5008	HACKBERRY	16
5009	HACKBERRY	14
5010	CEDAR ELM	36
5011	HACKBERRY	8
5012	HACKBERRY	16
5013	CEDAR ELM	6
5014	HACKBERRY	15
5015	BOIS D'ARC**	12
5016	BOIS D'ARC**	10
5017	HACKBERRY	16
5018	HACKBERRY	34
5019	HACKBERRY	10
5020	HACKBERRY	10
5021	HACKBERRY	11
5022	HACKBERRY	8
5023	HACKBERRY	14
5024	HACKBERRY	14
5025	HACKBERRY	8
5026	HACKBERRY	14
5027	HACKBERRY	10
5028	BOIS D'ARC **	12
5029	HACKBERRY	8
5030	HACKBERRY	7
5031	HACKBERRY	10
5032	HERCULES CLUB	10
5033	HACKBERRY	26
5034	HACKBERRY	12
5035	HACKBERRY	15
5036	BOIS D'ARC**	14
5037	CEDAR ELM	8
5038	HACKBERRY	10
5039	BOIS D'ARC**	14
5040	HACKBERRY	10
5040	HACKBERRY	10
5041	HACKBERRY	10
5042	HACKBERRY	10
		12
5044	HACKBERRY	
5045	CEDAR ELM	36
5046	CEDAR ELM	36
5047	HACKBERRY	16
5048	HACKBERRY	26
5049	HACKBERRY	12
5050	CEDAR ELM	14
5051	CEDAR ELM	30
5052	HACKBERRY	24
5053	HACKBERRY	10
5054	HACKBERRY	12
5055	HACKBERRY	38
5056	HACKBERRY	18
5057	CEDAR	24
5058	HACKBERRY	12
5059	HACKBERRY	24
5060	ELM	30
5061	ELM	23
5062	HACKBERRY	8
5063	ELM	7
5064	ELM	25
5065	HACKBERRY	13
5066	PECAN	50
5067	PECAN	20
5068	WILLOW **	13
5069	ELM	13
5071	ELM	15
5072	PECAN	39
5073	PECAN	23
5074	ELM	14
5075	HACKBERRY	6
5076	HACKBERRY	12
5077	HACKBERRY	17
5078	HACKBERRY	12
5079	HERCULES CLUB	8
5080	HACKBERRY	13
5081	BOIS D'ARC**	22
5082	BOIS D'ARC**	23
5083	BOIS D'ARC**	19
5083	BOIS D'ARC	26
5085	BOIS D'ARC	38
5086	BOIS D'ARC**	22
5087	BOIS D'ARC**	12
5088	BOIS D'ARC**	20
	CALIPER INCHES	1,457
	R INCHES NON-PROTECT	
	CALIPER INCHES PROTE	
	CALIPER INCHES REMOV	
T ~ -	CALIPER INCHES PRESER	RVED 805

TOTAL CALIPER INCHES PRESERVED	805
SHADED ROWS INDICATE TREES TO BE	E REMOVED
* DOES NOT INCLUDE NON-PROTECTE	D TREES,
INCLUDES FEATURE TREES, PRIMARY	&
SECONDARY PROTECTED TREES	
**NON-PROTECTED TREES	

	TREE TABL	E
TAG	COMMON NAME	DBH (INCHES
5089	BOIS D'ARC**	23
5090	BOIS D'ARC	30
5091	PECAN	12
5092	ELM	10
5093	ELM	7
5094	HACKBERRY	8
5095	HACKBERRY	9
5096	ELM	6
5097	ELM	12
5098	HACKBERRY	11
5099	BOIS D'ARC	26
5100 5101	CEDAR WILLOW**	9
5101	HACKBERRY	13
5102	HACKBERRY	10
5104	HACKBERRY	6
5105	HACKBERRY	12
5106	HACKBERRY	9
5107	BOIS D'ARC	30
5108	HACKBERRY	19
5109	HACKBERRY	10
5110	ELM	8
5111	ELM	7
5112	HACKBERRY	13
5113	HACKBERRY	6
5114	HACKBERRY	9
5115	HERCULES CLUB	6
5116	HACKBERRY	8
5117	BOIS D'ARC	36
5118	LOCUST**	12
5119	HACKBERRY	12
5120	BOIS D'ARC**	18
5121	HACKBERRY	14
5122	HACKBERRY	8
5123	HACKBERRY	6
5124	BOIS D'ARC**	18
5125	HACKBERRY	10
5126	HACKBERRY	10
5127	HACKBERRY	10
5128	HACKBERRY HACKBERRY	6 12
5129 5130	HACKBERRY	6
5131	HACKBERRY	14
5132	HACKBERRY	12
5132	HACKBERRY	8
5134	CEDAR	12
5135	CEDAR	12
5136	HACKBERRY	17
5137	BOIS D'ARC	26
5138	HACKBERRY	14
5139	BOIS D'ARC**	20
5140	CEDAR	14
5141	BOIS D'ARC	38
5142	HACKBERRY	18
5143	BOIS D'ARC**	14
5144	HACKBERRY	19
5145	BOIS D'ARC**	12
5146	CEDAR	7
5147	BOIS D'ARC**	10
5148	HACKBERRY BOIS D'ARC**	10
5149 5150	HACKBERRY	10 7
5150	ELM	10
5151	HACKBERRY	7
5153	CEDAR	6
5154	BOIS D'ARC	34
5155	BOIS D'ARC	36
5156	CEDAR	10
5157	HACKBERRY	20
5158	BOIS D'ARC**	8
5159	HACKBERRY	13
5160	HACKBERRY	16
5161	HACKBERRY	12
5162	CEDAR	8
5163	HERCULES CLUB	8
5164	CEDAR	10
5165	CEDAR	8
5166	CEDAR	10
5167	CEDAR	12
5168	BOIS D'ARC	39
5169	CEDAR	9
5170	CEDAR	10
5171	BOIS D'ARC	40
5172	CEDAR	12 7
5173 5174	CEDAR BOIS D'ARC	31
5174	CEDAR	8
	CALIPER INCHES	1,198
	R INCHES NON-PROTEC	
· · · · · · · ·		
	CALIPER INCHES PROTE	ECTED 689

TOTAL CALIPER INCHES REMOVED* 407

TOTAL CALIPER INCHES PRESERVED 282

SHADED ROWS INDICATE TREES TO BE REMOVED

* DOES NOT INCLUDE NON-PROTECTED TREES, INCLUDES FEATURE TREES, PRIMARY &

SECONDARY PROTECTED TREES

**NON-PROTECTED TREES

5180 5181	HACKBERRY CEDAR	8 10		
5182	BOIS D'ARC**	14		
5183	CEDAR	6		
5184	BOIS D'ARC	26		
5185	HACKBERRY	10		
5186 5187	BOIS D'ARC ** HACKBERRY	10 9		
5188	BOIS D'ARC**	10		
5189	BOIS D'ARC**	14		
5190	HACKBERRY	16		
5191	ELM	10		
5192 5193	ELM ELM	<u>8</u> 6		
5193	BOIS D'ARC **	20		
5195	BOIS D'ARC**	11		
5196	HERCULES CLUB	13		
5197	BOIS D'ARC	33		
5198	HACKBERRY	8		
5199 5200	HACKBERRY ELM	6 28	_	
5201	CEDAR	12		
5202	CEDAR	10		
5203	ELM	25		
5204	WILLOW	30		
5205 5207	WILLOW ** WILLOW **	13 12		
5207	WILLOW **	16		
5209	BOIS D'ARC	25	_	
5210	HACKBERRY	20		
5211	HERCULES CLUB	10		
5212	HACKBERRY	10		
5213 5214	BOIS D'ARC HACKBERRY	28 10		
5214	HACKBERRY	10		
5216	HACKBERRY	10	_	
5217	HERCULES CLUB	8		
5218	HERCULES CLUB	8		
5219	HACKBERRY	12		
5220 5221	HACKBERRY BOIS D'ARC**	14 24		
5222	BOIS D'ARC	30	_	
5223	BOIS D'ARC	38		
5224	BOIS D'ARC	39		
5225	BOIS D'ARC	26		
5226	HACKBERRY BOIS D'ARC**	6		
5227 5228	BOIS D'ARC	36	_	
5229	PECAN	35		
5230	PECAN	30		
5231	PECAN	18		
5232	PECAN	21		
5233 5234	PECAN PECAN	22 25	_	
5235	PECAN	20		
5236	PECAN	25		
5237	PECAN	19		
5238	PECAN	31		
5239 5240	PECAN PECAN	29 33		
5240	PECAN	33 34		
5242	CEDAR	12		
5243	PECAN	21		
5244	PECAN	23	_	
5245	ELM PECAN	9		
5246 5247	PECAN	55 21		
5248	PECAN	18		
5249	PECAN	18	_	
5250	PECAN	33		
5251	PECAN	22		
5252 5253	PECAN PECAN	19 34		
5253	PECAN	28		
5255	CEDAR	10	_	
5256	PECAN	11		
5257	PECAN	20		
5258	PECAN	30		
5259	PECAN	25		
5260 5261	PECAN PECAN	15 22	_	
5262	PECAN	30	_	
5263	PECAN	20		
	CALIPER INCHES	1,645		
	R INCHES NON-PROTEC			
	CALIPER INCHES PROTE CALIPER INCHES REMO		_	
	CALIPER INCHES PRESE			
	ROWS INDICATE TREE		D	
	* DOES NOT INCLUDE NON-PROTECTED TREES,			

SECONDARY PROTECTED TREES

**NON-PROTECTED TREES

TREE TABLE TAG COMMON NAME DBH (INCHES)

21

8

5176 HACKBERRY

CEDAR

BOIS D'ARC**

HACKBERRY

HACKBERRY

5177

5178

5179

5180

5183	CEDAR	6
5184	BOIS D'ARC	26
5185	HACKBERRY	10
5186	BOIS D'ARC **	10
5187	HACKBERRY	9
5188	BOIS D'ARC**	10
5189	BOIS D'ARC**	14
5190	HACKBERRY	16
5191	ELM	10
5192	ELM	8
5193	ELM	6
5194	BOIS D'ARC **	20
5195	BOIS D'ARC**	11
5196	HERCULES CLUB	13
5197	BOIS D'ARC	33
5198	HACKBERRY	8
5199	HACKBERRY	6
5200	ELM	28
5201	CEDAR	12
5202	CEDAR	10
5203	ELM	25
5204	WILLOW	30
	WILLOW **	
5205		13
5207	WILLOW**	12
5208	WILLOW **	16
5209	BOIS D'ARC	25
5210	HACKBERRY	20
5211	HERCULES CLUB	10
5212	HACKBERRY	10
5213	BOIS D'ARC	28
5214	HACKBERRY	10
5215	HACKBERRY	10
5216	HACKBERRY	10
5217	HERCULES CLUB	8
5218	HERCULES CLUB	8
5219	HACKBERRY	12
5220	HACKBERRY	14
5221	BOIS D'ARC**	24
5222	BOIS D'ARC	30
5223	BOIS D'ARC	38
5224	BOIS D'ARC	39
	BOIS D'ARC	
5225		26
5226	HACKBERRY	6
5227	BOIS D'ARC**	6
5228	BOIS D'ARC	36
5229	PECAN	35
5230	PECAN	30
5231	PECAN	18
5232	PECAN	21
5233	PECAN	22
5234	PECAN	25
5235	PECAN	20
5236	PECAN	25
5237	PECAN	19
5238	PECAN	31
5239	PECAN	29
5240	PECAN	33
5241	PECAN	34
5241	CEDAR	12
5243	PECAN	21
5244	PECAN	23
5245	ELM	9
5246	PECAN	55
5247	PECAN	21
5248	PECAN	18
5249	PECAN	18
5250	PECAN	33
5251	PECAN	22
5252	PECAN	19
5253	PECAN	34
5254	PECAN	28
5255	CEDAR	10
5256	PECAN	11
5257	PECAN	20
5257		
	PECAN	30
5259	PECAN	25
5260	PECAN	15
5261	PECAN	22
5262	PECAN	30
5263	PECAN	20
	CALIPER INCHES	1,645
CALIPER	R INCHES NON-PROTEC	TED 316
TOTAL C	CALIPER INCHES PROTE	ECTED 1,329
TOTAL C	CALIPER INCHES REMO	VED* 0
TOTAL C	CALIPER INCHES PRESE	ERVED 1,329
HADED	ROWS INDICATE TREE	S TO BE REMOVED
	NOT INCLUDE NON-PRO	
	ES FEATURE TREES, PF	

TREE MITIGATION CALCULATION TABLE

CALIPER FEATURE INCHES TREES

1355

4,300

699

854

170.8

683.2

170.8 (171)

FEATURE TREES

REMOVED

(2:1)

322

644

TREES

DESCRIPTION

TOTAL TREES ON SITE

MITIGATION REQUIRED

BALANCE MITIGATION

TREES REMOVED

TOTAL PROTECTED TREES

20% INTO TREE FUND (\$200 / INCH)

4" TREES REQ. TO MEET MITIGATION





PRELIMINARY FOR REVIEW ONLY Not for construction purposes **CLAYMOORE ENGINEERING** ENGINEERING AND PLANNING CONSULTANTS
DREW DONOSKY No. 125651_{Date} 4/6/2022

TEXAS REGISTRATION #14199

EES	REMOVED (1:1)	TREES	REMOVED (0.5:1)	TREES
7 8		570		1,114
	43		334	
	43		167	

PRIMARY PRIMARY SECONDARY SECONDARY NON-

PROTECTED PROTECTED PROTECTED PROTECTED

DUWEST ROCKWALL, TX

LEGAL DESCRIPTION AND OR ADDRESS: STONE CREEK BALANCE LTD ABSTRACT. NO 131 8.684 AC (378,275 SF)

DuWEST REALTY, LLC 4403 N.CENTRAL EXWAY SUITE #200 DALLAS, TX 75025 CONTACT: BOWEN HENDRIX PH: 214.918.1804

CLAYMOORE ENGINEERING, INC. 1903 CENTRAL DRIVE, SUITE #406 BEDFORD, TX 76021 CONTACT: DREW DONOSKY PH: 817.281.0572

CASE NUMBER Z2022-003

I HEREBY CERTIFY THAT THE ABOVE AND FOREGOING SITE PLAN FOR A DEVELOPMENT IN THE CITY OF ROCKWALL, TEXAS, WAS APPROVED BY THE PLANNING AND ZONING COMMISSION OF THE CITY OF ROCKWALL ON THE _____ DAY OF _

WITNESS OUR HANDS THIS ____ DAY OF .

PLANNING AND ZONING COMMISSION, CHAIRMAN

DIRECTOR OF PLANNING AND ZONING

CHECKED: SHEET

TREESCAPE PLAN EXISTING TREE INVENTORY

CASE # SP2022-012

OPENINGS THERE SHALL BE AT LEAST 7 MESHES. 2. POSTS: POSTS SHALL BE A MINIMUM OF 72 INCHES LONG AND STEEL 'T' SHAPED WITH A MINIMUM WEIGHT OF 1.3 POUNDS PER LINEAR FOOT.

3. TIE WIRE: WIRE FOR ATTACHING THE FABRIC TO THE T-POSTS SHALL BE NOT LESS THAN NO. 12 GAUGE GALVANIZED WIRE, 4. USED MATERIALS: PREVIOUSLY-USED MATERIALS. MEETING THE ABOVE REQUIREMENTS AND WHEN APPROVED BY THE OWNER, MAY BE USED.

CONSTRUCTION METHODS

ALL TREES AND SHRUBS SHOWN TO REMAIN WITHIN THE PROXIMITY OF THE CONSTRUCTION SITE SHALL BE PROTECTED PRIOR TO BEGINNING ANY DEVELOPMENT ACTIVITY.

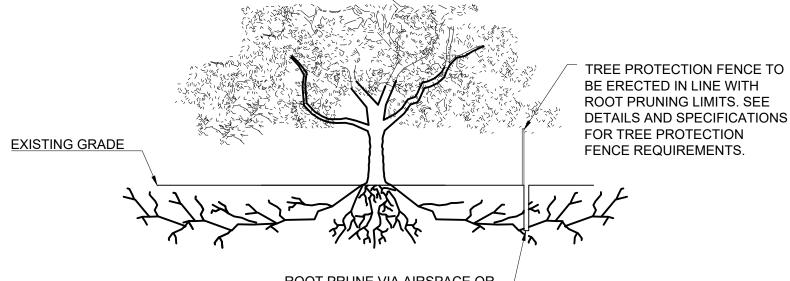
- 2. EMPLOY THE SERVICES OF AN ISA (INTERNATIONAL SOCIETY OF ARBORICULTURE) CERTIFIED ARBORIST AND OBTAIN ALL REQUIRED PERMITS TO PRUNE THE EXISTING TREES FOR CLEANING, RAISING AND THINNING, AS MAY BE REQUIRED.
- 3. PROTECTIVE FENCING SHALL BE ERECTED OUTSIDE THE CRITICAL ROOT ZONE (CRZ, EQUAL TO 1' FROM THE TRUNK FOR EVERY 1" OF DBH) AT LOCATIONS SHOWN IN THE PLANS OR AS DIRECTED BY THE LANDSCAPE CONSULTANT AND/OR CITY ARBORIST, AND IN ACCORDANCE WITH THE DETAILS SHOWN ON THE PLANS. FENCING SHALL BE MAINTAINED AND REPAIRED BY THE CONTRACTOR DURING SITE CONSTRUCTION. TREES IN CLOSE PROXIMITY SHALL BE FENCED TOGETHER, RATHER THAN INDIVIDUALLY.
- 4. PROTECTIVE FENCE LOCATIONS IN CLOSE PROXIMITY TO STREET INTERSECTIONS OR DRIVES SHALL ADHERE TO THE APPLICABLE JURISDICTION'S SIGHT DISTANCE CRITERIA.
- 5. THE PROTECTIVE FENCING SHALL BE ERECTED BEFORE SITE WORK COMMENCES AND SHALL REMAIN IN PLACE DURING THE ENTIRE CONSTRUCTION PHASE.
- 6. THE INSTALLATION POSTS SHALL BE PLACED EVERY 6 FEET ON CENTER AND EMBEDDED TO 18 INCHES DEEP. MESH FABRIC SHALL BE ATTACHED TO THE INSTALLATION POSTS BY THE USE OF SUFFICIENT WIRE TIES TO SECURELY FASTEN THE FABRIC TO THE T-POSTS TO HOLD THE FABRIC IN A STABLE AND UPRIGHT POSITION.

7. WITHIN THE CRZ:

- DO NOT CLEAR, FILL OR GRADE IN THE CRZ OF ANY TREE
- DO NOT STORE, STOCKPILE OR DUMP ANY JOB MATERIAL, SOIL OR RUBBISH UNDER THE SPREAD OF THE TREE BRANCHES.
- DO NOT PARK OR STORE ANY EQUIPMENT OR SUPPLIES UNDER THE d. DO NOT SET UP ANY CONSTRUCTION OPERATIONS UNDER THE TREE
- CANOPY (SUCH AS PIPE CUTTING AND THREADING, MORTAR MIXING, PAINTING OR LUMBER CUTTING).
- e. DO NOT NAIL OR ATTACH TEMPORARY SIGNS METERS, SWITCHES, WIRES, BRACING OR ANY OTHER ITEM TO THE TREES.
- DO NOT PERMIT RUNOFF FROM WASTE MATERIALS INCLUDING SOLVENTS, CONCRETE WASHOUTS, ASPHALT TACK COATS (MC-30 OIL), ETC. TO ENTER THE CRZ. BARRIERS ARE TO BE PROVIDED TO PREVENT SUCH RUNOFF SUBSTANCES FROM ENTERING THE CRZ WHENEVER POSSIBLE, INCLUDING IN AN AREA WHERE RAIN OR SURFACE WATER COULD CARRY SUCH MATERIALS TO THE ROOT SYSTEM OF THE TREE.
- 8. ROUTE UNDERGROUND UTILITIES TO AVOID THE CRZ. IF DIGGING IS UNAVOIDABLE, BORE UNDER THE ROOTS, OR HAND DIG TO AVOID SEVERING THEM.

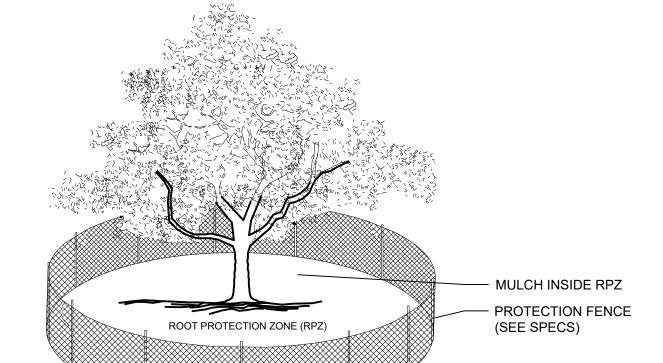
- 9. WHERE EXCAVATION IN THE VICINITY OF TREES MUST OCCUR, SUCH AS FOR IRRIGATION INSTALLATION, PROCEED WITH CAUTION, AND USING HAND TOOLS ONLY.
- 10. THE CONTRACTOR SHALL NOT CUT ROOTS LARGER THAN ONE INCH IN DIAMETER WHEN EXCAVATION OCCURS NEAR EXISTING TREES. ALL ROOTS LARGER THAN ONE INCH IN DIAMETER ARE TO BE CUT CLEANLY. FOR OAKS ONLY, ALL WOUNDS SHALL BE PAINTED WITH WOUND SEALER WITHIN 30 MINUTES
- 11. REMOVE ALL TREES, SHRUBS OR BUSHES TO BE CLEARED FROM PROTECTED ROOT ZONE AREAS BY HAND.
- 12. TREES DAMAGED OR KILLED DUE TO CONTRACTOR'S NEGLIGENCE DURING CONSTRUCTION SHALL BE MITIGATED AT THE CONTRACTOR'S EXPENSE AND TO THE PROJECT OWNER'S AND LOCAL JURISDICTION'S SATISFACTION.
- 13. ANY TREE REMOVAL SHALL BE APPROVED BY THE OWNER AND LOCAL JURISDICTION PRIOR TO ITS REMOVAL, AND THE CONTRACTOR SHALL HAVE ALL REQUIRED PERMITS FOR SUCH ACTIVITIES.
- 14. COVER EXPOSED ROOTS AT THE END OF EACH DAY WITH SOIL, MULCH OR WET BURLAP.
- 15. IN CRITICAL ROOT ZONE AREAS THAT CANNOT BE PROTECTED DUING CONSTRUCTION AND WHERE HEAVY TRAFFIC IS ANTICIPATED, COVER THE SOIL WITH EIGHT INCHES OF ORGANIC MULCH TO MINIMIZE SOIL COMPACTION. THIS EIGHT INCH DEPTH OF MULCH SHALL BE MAINTAINED THROUGHOUT CONSTRUCTION.
- 16. WATER ALL TREES IMPACTED BY CONSTRUCTION ACTIVITIES, DEEPLY ONCE A WEEK DURING PERIODS OF HOT DRY WEATHER. SPRAY TREE CROWNS WITH WATER PERIODICALLY TO REDUCE DUST ACCUMULATION ON THE LEAVES.
- 17. WHEN INSTALLING CONCRETE ADJACENT TO THE ROOT ZONE OF A TREE, USE A PLASTIC VAPOR BARRIER BEHIND THE CONCRETE TO PROHIBIT LEACHING OF LIME INTO THE SOIL.
- 18. CONTRACTOR SHALL REMOVE AND DISPOSE OF ALL TREE PROTECTION FENCING WHEN ALL THREATS TO THE EXISTING TREES FROM CONSTRUCTION-RELATED ACTIVITIES HAVE BEEN REMOVED.

- 1. RETENTION AREAS WILL BE SET AS PART OF THE REVIEW PROCESS AND PRE-CONSTRUCTION MEETING.
- BOUNDARIES OF RETENTION AREAS MUST BE STAKED AT THE PRE-CONSTRUCTION MEETING AND FLAGGED PRIOR TO ROOT PRUNING.
- EXACT LOCATION OF ROOT PRUNING SHALL BE DETERMINED IN THE FIELD IN COORDINATION WITH THE FORESTRY INSPECTOR
- TRENCH SHOULD BE IMMEDIATELY BACKFILLED WITH EXCAVATED SOIL OR OTHER ORGANIC SOIL AS SPECIFIED PER PLAN OR BY THE FORESTRY INSPECTOR
- ROOTS SHALL BE CLEANLY CUT USING VIBRATORY KNIFE OR OTHER ACCEPTABLE EQUIPMENT. ROT PRUNING METHODS AND MEANS MUST BE IN ACCORDANCE WITH ANSI STANDARD A3000.
- ALL PRUNING MUST BE EXECUTED AT LOD SHOWN ON PLANS OR AS AUTHORIZED IN WRITING BY
- THE FORESTRY INSPECTOR. SUPPLEMENTAL WATERING MAY BE REQUIRED FOR ROOT PRUNED TREES THROUGHOUT THE GROWING SEASON DURING CONSTRUCTION AND SUBSEQUENT WARRANTY AND MAINTENANCE



ROOT PRUNE VIA AIRSPACE OR TRENCH (6" WIDE MAX.) 24" MIN. DEPTH OR AS DETERMINED AT PRE-CONSTRUCTION MEETING.

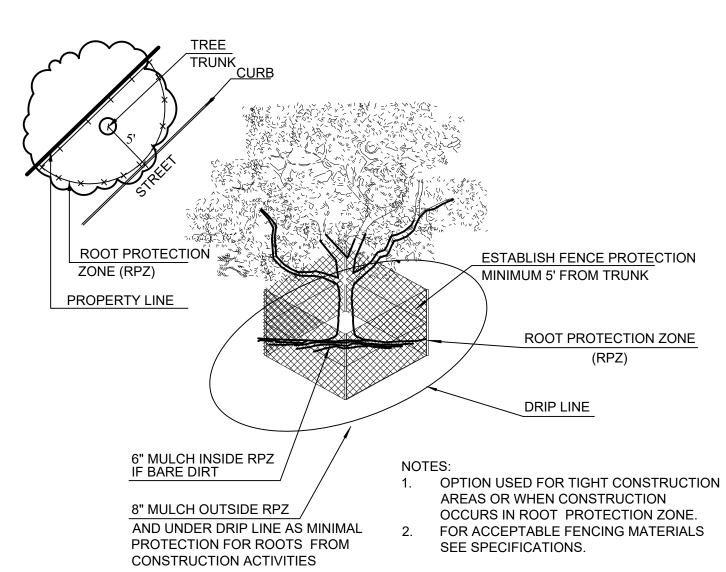
ROOT PRUNING DETAIL SCALE: NOT TO SCALE



THE FENCING LOCATION SHOWN ABOVE IS DIAGRAMATIC ONLY AND WILL CONFORM TO THE DRIP LINE AND BE LIMITED TO PROJECT BOUNDARY. WHERE MULTIPLE ADJACENT TREES WILL BE ENCLOSED BY FENCING, THE FENCING SHALL BE CONTINUOUS AROUND ALL TREES.

FOR ACCEPTABLE FENCING MATERIALS SEE SPECIFICATIONS.

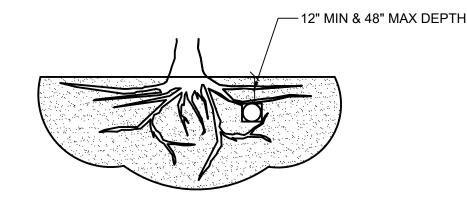
TREE PROTECTION FENCE



TREE PROTECTION FENCE - TIGHT CONSTRUCTION

TREES THAT ARE MARKED TO BE PRESERVED ON A SITE PLAN AND FOR WHICH UTILITIES MUST PASS TROUGH THEIR ROOT PROTECTION ZONES MAY REQUIRE TUNNELING AS OPPOSED TO OPEN TRENCHES. THE DECISION TO TUNNEL WILL BE DETERMINED ON A CASE BY CASE BASIS BY THE ENGINEER

TUNNELS SHALL BE DUG THROUGH THE ROOT PROTECTION ZONE IN ORDER TO MINIMIZE ROOT DAMAGE.



TUNNEL TO MINIMIZE ROOT DAMAGE (TOP) AS OPPOSED TO SURFACE-DUG TRENCHES IN ROOT PROTECTION ZONE WHEN THE 5' MINIMUM DISTANCE



OPEN TRENCHING MAY BE USED IF EXPOSED TREE ROOTS DO NOT EXCEED 3" OR ROOTS CAN BE BENT BACK.

BORING THROUGH ROOT PROTECTION ZONE



www.EvergreenDesignGroup.com



RELIMINARY FOR REVIEW ONLY t for construction purpose CLAYMOORE ENGINEERING ENGINEERING AND PLANNING DREW DONOSKY

{o.} 125651{Date} 4/6/202

EXAS REGISTRATION #14199

 \triangleleft

TREE PROTECTION GENERAL NOTES

(A) PRIOR TO THE LAND CLEARING STAGE OF DEVELOPMENT, THE CONTRACTOR SHALL CLEARLY MARK ALL PROTECTED TREES FOR WHICH A TREE REMOVAL PERMIT HAS NOT BEEN ISSUED AND SHALL ERECT BARRIERS FOR THE PROTECTION OF THE TREES ACCORDING TO THE FOLLOWING: (1) AROUND AN AREA AT OR GREATER THAN A SIX-FOOT RADIUS OF ALL SPECIES OF MANGROVES AND PROTECTED

CABBAGE PALMS: (2) AROUND AN AREA AT OR GREATER THAN THE FULL DRIPLINE OF ALL PROTECTED NATIVE PINES; (3) AROUND AN AREA AT OR GREATER THAN TWO-THIRDS OF THE DRIPLINE OF ALL OTHER PROTECTED SPECIES.

(B) NO PERSON SHALL ATTACH ANY SIGN, NOTICE OR OTHER OBJECT TO ANY PROTECTED TREE OR FASTEN ANY WIRES, CABLES, NAILS OR SCREWS TO ANY PROTECTED TREE IN ANY MANNER THAT COULD PROVE HARMFUL TO THE PROTECTED TREE, EXCEPT AS NECESSARY IN CONJUNCTION WITH **ACTIVITIES IN THE PUBLIC INTEREST**

(C) DURING THE CONSTRUCTION STAGE OF DEVELOPMENT, THE CONTRACTOR SHALL NOT CAUSE OR PERMIT THE CLEANING OF EQUIPMENT OR MATERIAL WITHIN THE OUTSIDE PERIMETER OF THE CROWN (DRIPLINE) OR ON THE NEARBY GROUND OF ANY TREE OR GROUP OF TREES WHICH IS TO BE PRESERVED. WITHIN THE OUTSIDE PERIMETER OF THE CROWN (DRIPLINE) OF ANY TREE OR ON NEARBY GROUND, THE CONTRACTOR SHALL NOT CAUSE OR PERMIT STORAGE OF BUILDING MATERIAL AND/OR EQUIPMENT, OR DISPOSAL OF WASTE MATERIAL SUCH AS PAINTS, OIL, SOLVENTS, ASPHALT, CONCRETE, MORTAR OR ANY OTHER MATERIAL HARMFUL TO THE LIFE OF THE TREE. (D) NO PERSON SHALL PERMIT ANY UNNECESSARY FIRE OR

BURNING WITHIN 30 FEET OF THE DRIPLINE OF A PROTECTED

(E) ANY LANDSCAPING ACTIVITIES WITHIN THE BARRIER AREA SHALL BE ACCOMPLISHED WITH HAND LABOR.

(F) PRIOR TO ISSUING A CERTIFICATE OF OCCUPANCY OR COMPLIANCE FOR ANY DEVELOPMENT, BUILDING OR STRUCTURE, ALL TREES DESIGNATED TO BE PRESERVED THAT WERE DESTROYED DURING CONSTRUCTION SHALL BE REPLACED BY THE CONTRACTOR WITH TREES OF EQUIVALENT DIAMETER AT BREAST HEIGHT TREE CALIPER AND OF THE SAME SPECIES AS SPECIFIED BY THE CITY ADMINISTRATOR. BEFORE OCCUPANCY OR USE, UNLESS APPROVAL FOR THEIR REMOVAL HAS BEEN GRANTED UNDER PERMIT

(G) THE CITY ADMINISTRATOR MAY CONDUCT PERIODIC INSPECTIONS OF THE SITE DURING LAND CLEARANCE AND CONSTRUCTION.

(H) IF, IN THE OPINION OF THE CITY ADMINISTRATOR, DEVELOPMENT ACTIVITIES WILL SO SEVERELY STRESS SLASH PINES OR ANY OTHER PROTECTED TREE SUCH THAT THEY ARE MADE SUSCEPTIBLE TO INSECT ATTACK, PREVENTATIVE SPRAYING OF THESE TREES BY THE CONTRACTOR MAY BE

DUWEST ROCKWALL, TX

LEGAL DESCRIPTION AND OR ADDRESS:

STONE CREEK BALANCE LTD ABSTRACT. NO 131 8.684 AC (378,275 SF)

OWNER: DuWEST REALTY, LLC 4403 N.CENTRAL EXWAY SUITE #200 DALLAS, TX 75025 CONTACT: BOWEN HENDRIX PH: 214.918.1804

APPLICANT: CLAYMOORE ENGINEERING, INC. 1903 CENTRAL DRIVE, SUITE #406 BEDFORD, TX 76021 CONTACT: DREW DONOSKY

PH: 817.281.0572

CASE NUMBER Z2022-003

I HEREBY CERTIFY THAT THE ABOVE AND FOREGOING SITE PLAN FOR A DEVELOPMENT IN THE CITY OF ROCKWALL, TEXAS, WAS APPROVED BY THE PLANNING AND ZONING COMMISSION OF THE CITY OF ROCKWALL ON THE _____ DAY OF

WITNESS OUR HANDS THIS ____ DAY OF

PLANNING AND ZONING COMMISSION, CHAIRMAN

DIRECTOR OF PLANNING AND ZONING

CHECKED SHEET

CASE # SP2022-012



TO: Mary Smith, City Manager

CC: Honorable Mayor and City Council

FROM: Lea Ann Ewing, Purchasing Agent

DATE: April 18, 2022

SUBJECT: NEW FENCING AT TWO LIFT STATION SITES

Attachments

Summary/Background Information

Approved in the Water Sewer Fund, Wastewater operating budget are funds to install new aluminum fencing at two lift stations. Sealed competitive bids were solicited for new fencing at the Lakeview and Dalton lift stations. The bid opening was held on April 12, 2022. Bids were received from Riverstone Fence \$72,400, Swift Corp. \$76,000 and Cambridge Fence \$95,897.

Apparent low bidder is Riverstone Fence.

Action Needed

For Council consideration is the bid award to Riverstone Fence for \$72,400 and authorize the City Manager to execute a contract for the new fencing.



TO: Mary Smith, City Manager

CC: Honorable Mayor and City Council

FROM: Lea Ann Ewing, Purchasing Agent

DATE: April 18, 2022

SUBJECT: BID AWARD FOR ASPHALT PAVEMENT MICRO-SURFACING SERVICES

Attachments

Summary/Background Information

Approved in the General Fund, Streets and Drainage Operating Budget are funds to make asphalt pavement repairs and perform preventative maintenance work. The scope of work for this contract include materials, equipment and labor to make street repairs along with all the incidentals that go with this type of work.

The annual repair budget for asphalt pavement micro-surfacing is \$185,000. The contractor is Intermountain Slurry Seal Inc. We will utilize the City of North Richland Hills contract with Intermountain through our interlocal agreement. The City, as a member and participant in this cooperative agreement with North Richland Hills, has met all formal bidding requirements pertaining to the micro-surfacing work.

Action Needed

For Council consideration is the bid award to Intermountain Slurry Seal Inc. and authorize the City Manager to execute a contract not to exceed \$185,000.



TO: Mary Smith, City Manager

CC: Honorable Mayor and City Council

FROM: Lea Ann Ewing, Purchasing Agent

DATE: April 18, 2022

SUBJECT: BID AWARD FOR CONCRETE PAVEMENT REPAIRS CONTRACT

Attachments

Summary/Background Information

Approved in the Streets and Drainage Operating Budget are funds to make concrete pavement repairs. In the past, the City has outsourced this type of work. The last contract for these services was awarded to Urban Infraconstruction in April 2021. The current contract will expire on April 28, 2022 and it is in the best interest of the City not to renew this contract.

This concrete construction repair contract was competitively bid in April 2021 and two bids were received. Staff would like to contract with the second low bidder Medrano Enterprises based on unit prices for a contract not to exceed \$900,000. The City contracted with Medrano in 2018 as a second source and they held the contract until it was time to re bid in 2021.

Action Needed

For Council consideration is the annual Concrete Pavement Repairs Contract bid award to Medrano Enterprises and authorize the City Manager to execute a contract for this service not to exceed \$900,000.



TO: Mary Smith, City Manager

CC: Honorable Mayor and City Council

FROM: Amy Williams, P.E., Director of Public Works/City Engineer

DATE: April 18, 2022

SUBJECT: CONSTRUCTION CONTRACT FOR WILLIAMS STREET €" SQUABBLE

CREEK SANITARY SEWER EMERGENCY REPAIR

Attachments

Мар

Summary/Background Information

The City of Rockwall Wastewater Department is currently in a City wide 10-year video camera inspection program for the wastewater collection system. In this year's annual video inspection, it was discovered that the existing sanitary sewer line along Williams Street had collapsed in several locations. The attached location map shows this line and the six different houses that it serves.

Staff has contacted NO-DIGTEC, LLC. to make emergency repairs on this line. A total of 450 linear feet of old vitrified clay pipe (VCT) will be replace with new 12" HPDE pipe by trenchless excavation methods in order to limit disturbance to the surrounding properties. Manhole rehabilitation and new manholes will be installed with this project.

The repair work will begin the first of May and the cost of the above emergency repairs is \$127,002.30, which exceeds the City's competitive sealed bid threshold. Therefore, *Local Government Code Chapter 252, Section 252.022, General Exceptions to the Competitive Bid Process; Item (2),* "a procurement necessary to preserve or protect the public health or safety of the municipality's residents" ... may be used to justify the emergency repairs made to connect the sanitary sewer.

Staff contracted with NO-DIGTEC, LLC. through The Interlocal Purchasing System (TIPS). Staff is requesting City Council consideration for approval of an emergency repair of the Williams Street – Squabble Creek Sanitary Sewer Emergency Repair in the amount of \$127,002.30 to be funded out of the Water and Sewer Fund.

Action Needed



CITY OF ROCKWALL

ORDINANCE NO. 22-22

AN ORDINANCE OF THE CITY COUNCIL OF THE CITY OF ROCKWALL, TEXAS, AMENDING THE UNIFIED DEVELOPMENT CODE [ORDINANCE NO. 20-02] OF THE CITY OF ROCKWALL, AS HERETOFORE AMENDED, SO AS TO CHANGE THE ZONING FROM AN AGRICULTURAL (AG) DISTRICT TO PLANNED DEVELOPMENT DISTRICT 93 (PD-93) FOR SINGLE-FAMILY 10 (SF-10) DISTRICT LAND USES ON THE SUBJECT PROPERTY, BEING A 93.97-ACRE TRACT OF LAND IDENTIFIED AS TRACT 4-01 OF THE M. B. JONES SURVEY, ABSTRACT NO. 122, CITY OF ROCKWALL, ROCKWALL COUNTY, TEXAS AND MORE FULLY DESCRIBED HEREIN BY EXHIBIT 'A' AND DEPICTED HEREIN BY EXHIBIT 'B'; PROVIDING FOR SPECIAL CONDITIONS; PROVIDING FOR A PENALTY OF FINE NOT TO EXCEED THE SUM OF TWO THOUSAND DOLLARS (\$2.000.00) FOR EACH OFFENSE: PROVIDING SEVERABILITY CLAUSE; PROVIDING FOR A REPEALER CLAUSE; PROVIDING FOR AN EFFECTIVE DATE.

WHEREAS, the City has received a request by Ryan Joyce of the Michael Joyce Properties on behalf of Mike Peoples for the approval of a zoning change from an Agricultural (AG) District to a Planned Development District for Single-Family 10 (SF-10) District land uses, on a 93.97-acre tract of land identified as Tract 4-01 of the M. B. Jones Survey, Abstract No. 122, City of Rockwall, Rockwall County, Texas, zoned Agricultural (AG) District, situated within the SH-66 Overlay (SH-66 OV) District, addressed as 1936 SH-66, and more fully described in *Exhibit 'A'* and depicted in *Exhibit 'B'* of this ordinance, which hereinafter shall be referred to as the *Subject Property* and incorporated by reference herein; and

WHEREAS, the Planning and Zoning Commission of the City of Rockwall and the governing body of the City of Rockwall in compliance with the laws of the State of Texas and the ordinances of the City of Rockwall have given the requisite notices by publication and otherwise, and have held public hearings and afforded a full and fair hearing to all property owners generally and to all persons interested in and situated in the affected area, and in the vicinity thereof, and the governing body in the exercise of its legislative discretion, has concluded that the Unified Development Code [Ordinance No. 20-02] should be amended as follows:

NOW, THEREFORE, BE IT ORDAINED BY THE CITY COUNCIL OF THE CITY OF ROCKWALL, TEXAS:

SECTION 1. That the *Subject Property* shall be used only in the manner and for the purposes authorized by this Planned Development District Ordinance and the Unified Development Code [*Ordinance No. 20-02*] of the City of Rockwall as heretofore amended, as amended herein by granting this zoning change, and as maybe amended in the future;

SECTION 2. That development of the *Subject Property* shall generally be in accordance with the *Concept Plan*, depicted in *Exhibit 'C'* of this ordinance, attached hereto and incorporated herein by reference as *Exhibit 'C'*, which is deemed hereby to be a condition of approval of the amended zoning classification for the *Subject Property*;

SECTION 3. That development of the *Subject Property* shall generally be in accordance with the *Density and Development Standards*, outlined in *Exhibit 'D'* of this ordinance, attached hereto

and incorporated herein by reference as *Exhibit 'D'*, which is deemed hereby to be a condition of approval of the amended zoning classification for the *Subject Property*;

SECTION 4. That a *Master Parks and Open Space Plan* for the *Subject Property*, prepared in accordance with this ordinance and consistent with the *Planned Development Concept Plan* described in *Exhibit 'C'* of this ordinance, shall be considered for approval by the City Council following recommendation of the Parks and Recreation Board.

SECTION 5. That development of the *Subject Property* shall be in conformance with the schedule listed below (*except as set forth below with regard to simultaneous processing and approvals*).

- (a) The procedures set forth in the City's subdivision regulations on the date this ordinance is approved by the City, as amended by this ordinance [including Subsections 5(b) through 5(g) below], shall be the exclusive procedures applicable to the subdivision and platting of the Subject Property.
- (b) The following plans and plats shall be required in the order listed below (except as set forth below with regard to simultaneous processing and approvals). The City Council shall act on an application for a Master Parks and Open Space Plan in accordance with the time period specified in Section 212.009 of the Texas Local Government Code.
 - (1) Master Parks and Open Space Plan
 - (2) Master Plat
 - (3) Preliminary Plat
 - (4) PD Site Plan
 - (5) Final Plat
- (c) <u>Master Parks and Open Space Plan</u>. A Master Parks and Open Space Plan for the Subject Property, as depicted in Exhibit 'C' of this ordinance, prepared in accordance with this ordinance, shall be considered for approval by the City Council following recommendation of the Parks and Recreation Board.
- (d) <u>Master Plat</u>. A <u>Master Plat</u> for the <u>Subject Property</u>, as depicted in <u>Exhibit</u> 'C' of this ordinance, shall be submitted and shall identify the proposed timing of each phase of the proposed development. A <u>Master Plat</u> application may be processed by the City concurrently with a <u>Master Parks and Open Space Plan</u> application for the development.
- (e) <u>Preliminary Plat</u>. A <u>Preliminary Plat</u> for each phase of the <u>Subject Property</u>, as depicted in <u>Exhibit</u> 'C' of this ordinance, shall be submitted in accordance with the phasing plan established by the <u>Master Plat</u> and shall include a <u>Treescape Plan</u> for the phase being <u>Preliminary Platted</u>. A <u>Preliminary Plat</u> application may be processed by the City concurrently with a <u>Master Plat</u> and a <u>Master Parks and Open Space Plan</u> application for the development.
- (f) PD Site Plan. A PD Site Plan for each phase of the development of the Subject Property, as depicted in Exhibit 'C' of this ordinance, shall be submitted and shall identify all site/landscape/hardscape plan(s) for all open space, neighborhood parks, trail systems, street buffers and entry features. A PD Site Plan application may be processed by the City concurrently with a Final Plat application for the development.

(g) <u>Final Plat</u>. Prior to the issuance of any building permits, a *Final Plat*, conforming to the *Preliminary Plat*, shall be submitted for approval.

SECTION 6. That any person, firm, or corporation violating any of the provisions of this ordinance shall be deemed guilty of a misdemeanor and upon conviction shall be punished by a penalty of fine not to exceed the sum of *Two Thousand Dollars* (\$2,000.00) for each offense and each and every day such offense shall continue shall be deemed to constitute a separate offense;

SECTION 7. That if any section, paragraph, or provision of this ordinance or the application of that section, paragraph, or provision to any person, firm, corporation or situation is for any reason judged invalid, the adjudication shall not affect any other section, paragraph, or provision of this ordinance or the application of any other section, paragraph or provision to any other person, firm, corporation or situation, nor shall adjudication affect any other section, paragraph, or provision of the Unified Development Code, and the City Council declares that it would have adopted the valid portions and applications of the ordinance without the invalid parts and to this end the provisions for this ordinance are declared to be severable;

SECTION 8. The standards in this ordinance shall control in the event of a conflict between this ordinance and any provision of the Unified Development Code or any provision of the City Code, ordinance, resolution, rule, regulation, or procedure that provides a specific standard that is different from and inconsistent with this ordinance. References to zoning district regulations or other standards in the Unified Development Code (including references to the *Unified Development Code*), and references to overlay districts, in this ordinance or any of the Exhibits hereto are those in effect on the date this ordinance was passed and approved by the City Council of the City of Rockwall, Texas;

SECTION 9. That this ordinance shall take effect immediately from and after its passage;

PASSED AND APPROVED BY THE CITY COUNCIL OF THE CITY OF ROCKWALL, TEXAS, THIS THE 18^{TH} DAY OF APRIL, 2022.

ATTEST:	Kevin Fowler, Mayor
Kristy Teague, City Secretary	
APPROVED AS TO FORM:	
Frank J. Garza, City Attorney	
1 st Reading: April 4, 2022	

2nd Reading: April 18, 2022

Exhibit 'A': Legal Description

BEING a tract of land situated in the WILLIAM DALTON SURVEY, ABSTRACT NO. 72 and the M.B. JONES SURVEY, ABSTRACT NO. 122, City of Rockwall, Rockwall County, Texas and being part of that tract of land described in Deed to Mike L. Peoples, as recorded in Volume 850, Page 15, Deed Records, Rockwall County, Texas and being part of that tract of land described as 0.64 Acre Tract in Deed to Mike Peoples, as recorded in Volume 138, Page 106, Deed Records, Rockwall County, Texas and being part of that tract of land described in Deed to Mike Peoples, as recorded in Volume 1679, Page 190, Deed Records, Rockwall County, Texas and being part of that tract of land described in Deed to Mike Peoples, as recorded in Volume 1679, Page 196, Deed Records, Rockwall County, Texas and being part of that tract of land described in Deed to Michael L. Peoples, as recorded in Volume 1081, Page 151, Deed Records, Rockwall County, Texas and being more particularly described as follows:

BEGINNING at a ½-inch iron rod found in the south line of Farm to Market Road No. 1141, an 80-foot right-of-way, for the northwest corner of said Mike L. Peoples tract recorded in Volume 850, Page 15;

THENCE Easterly, with said south line, the following four (4) courses and distances:

North 83 degrees 33 minutes 49 seconds East, a distance of 62.35 feet to a ½-inch iron rod with a yellow plastic cap stamped "JVC" set for corner at the beginning of a curve to the right having a central angle of 07 degrees 20 minutes, a radius of 2,824.93 feet and a chord bearing and distance of North 86 degrees 53 minutes 49 seconds East, 361.32 feet;

Easterly, with said curve to the right, an arc distance of 361.57 feet to a ½-inch iron rod with a yellow plastic cap stamped "JVC" set for corner:

South 86 degrees 46 minutes 56 seconds East, a distance of 289.88 feet to a ½-inch iron rod with a yellow plastic cap stamped "JVC" set for corner at the beginning of a curve to the left having a central angle of 57 degrees 36 minutes 49 seconds, a radius of 517.68 feet and a chord bearing and distance of North 64 degrees 24 minutes 40 seconds East, 498.90 feet;

Northeasterly, with said curve to the left, an arc distance of 520.55 feet to a ½-inch iron rod with a yellow plastic cap stamped "JVC" set for corner at the intersection of said south line with the south line of Cornelius Road, a 60-foot right-of-way;

THENCE North 89 degrees 31 minutes 25 seconds East, leaving said south line of Farm to Market Road No. 1141 and with said south line of Cornelius Road, a distance of 37.01 feet to a ½-inch iron rod with a yellow plastic cap stamped "JVC" set for corner;

THENCE South 00 degrees 29 minutes 15 seconds East, leaving said south line and generally with an existing fence, a distance of 300.96 feet to a fence corner post found for corner;

THENCE South 61 degrees 44 minutes 36 seconds East, generally with an existing fence, a distance of 134.73 feet to a fence corner post found for corner;

THENCE North 00 degrees 05 minutes 20 seconds West, generally with an existing fence, a distance of 152.26 feet to a fence corner post found for an exterior ell corner of that tract of land described in Deed to City of Rockwall, Texas, as recorded in Volume 58, Page 191, Deed Records, Rockwall County, Texas;

THENCE North 89 degrees 12 minutes 20 seconds East, with the south line of said City of Rockwall, Texas tract and generally with an existing fence, a distance of 657.00 feet to a fence corner post found for the southeast corner of said City of Rockwall, Texas tract;

THENCE South 01 degrees 28 minutes 22 seconds East, a distance of 835.49 feet to a ½-inch iron rod with a yellow plastic cap stamped "JVC" set for the common northwest corner of that tract of land described in Deed to Cain Family Partnership Ltd., as recorded in Document No. 2008-00396788, Deed Records, Rockwall County, Texas and an interior ell corner of said Mike Peoples tract recorded in Volume 1679, Page 196;

THENCE South 01 degrees 35 minutes 19 seconds East, a distance of 1,090.27 feet to a fence corner post found for corner in the common east line of said Michael L. Peoples tract recorded in Volume 1081, Page 151 and west line of said Cain Family Partnership Ltd. tract;

THENCE South 83 degrees 16 minutes 15 seconds West, leaving said common line and generally with an existing fence, a distance of 258.34 feet to a fence corner post found for corner;

Exhibit 'A': Legal Description

THENCE South 05 degrees 53 minutes 32 seconds East, generally with an existing fence, a distance of 78.43 feet to a ½-inch iron rod with a yellow plastic cap stamped "JVC" set for corner;

THENCE South 83 degrees 38 minutes 06 seconds West, a distance of 415.44 feet to a fence corner post found for corner in the common west line of said Michael L. Peoples tract recorded in Volume 1081, Page 151 and east line of said Mike L. Peoples tract recorded in Volume 850, Page 15;

THENCE South 01 degrees 18 minutes 41 seconds East, with said common line, a distance of 334.84 feet to a ½-inch iron rod with a yellow plastic cap stamped "JVC" set in the north line of State Highway No. 66, a variable width right-of-way, for the common southeast corner of said Mike L. Peoples tract recorded in Volume 850, Page 15 and southwest corner of said Michael L. Peoples tract recorded in Volume 1081, Page 151;

THENCE South 89 degrees 38 minutes 42 seconds West, with said north line, a distance of 241.04 feet to a ½-inch iron rod with a yellow plastic cap stamped "JVC' set for the southeast corner of Lot 1, Block A of LADERA ROCKWALL, an Addition to the City of Rockwall, Rockwall County, Texas according to the Plat thereof recorded in Document No. 20190000016594, Plat Records, Rockwall County, Texas;

THENCE Northwesterly, with the north line of said Lot 1, the following five (5) courses and distances:

North 63 degrees 59 minutes 31 seconds West, leaving said north line of State Highway No. 66, a distance of 347.40 feet to a ½-inch iron rod with a yellow plastic cap stamped "JVC" set for corner;

North 29 degrees 59 minutes 31 seconds West, a distance of 384.58 feet to a 1-inch red boundary marker stamped "G&A MCADAMS CO" found for corner;

North 65 degrees 59 minutes 31 seconds West, a distance of 278.64 feet to a 1-inch red boundary marker stamped "G&A MCADAMS CO" found for corner;

South 88 degrees 32 minutes 20 seconds West, a distance of 252.79 feet to a 1-inch red boundary marker stamped "G&A MCADAMS CO" found for corner:

North 37 degrees 46 minutes 31 seconds West, a distance of 128.78 feet to a 1-inch red boundary marker stamped "G&A MCADAMS CO" found in the west line of said Mike L. Peoples tract recorded in Volume 850, Page 15 for an interior ell corner of said Lot 1;

THENCE North 01 degrees 27 minutes 52 seconds West, with said west line, a distance of 1,699.38 feet to the POINT OF BEGINNING and containing 94.133 acres of land, more or less.

Exhibit 'B': Survey

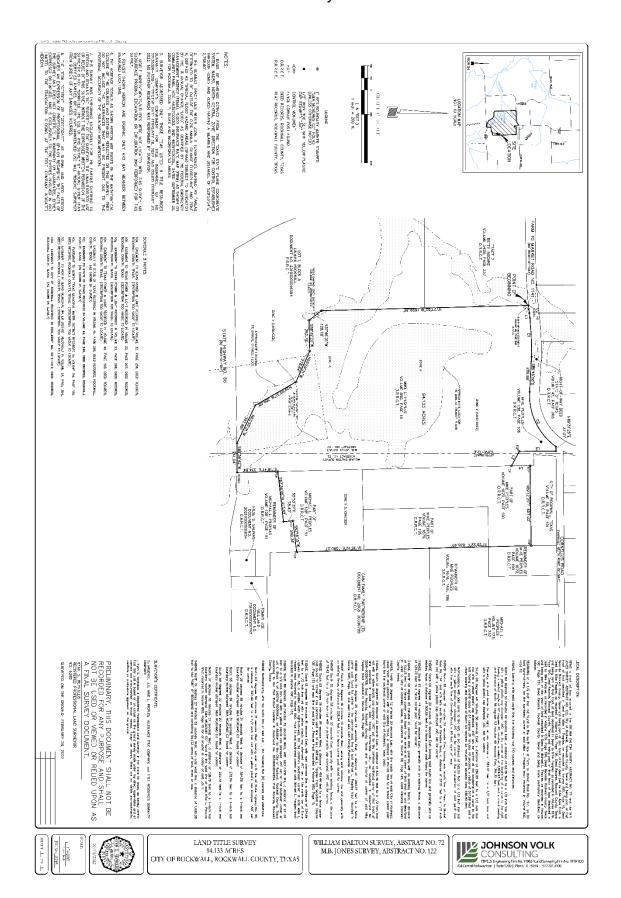
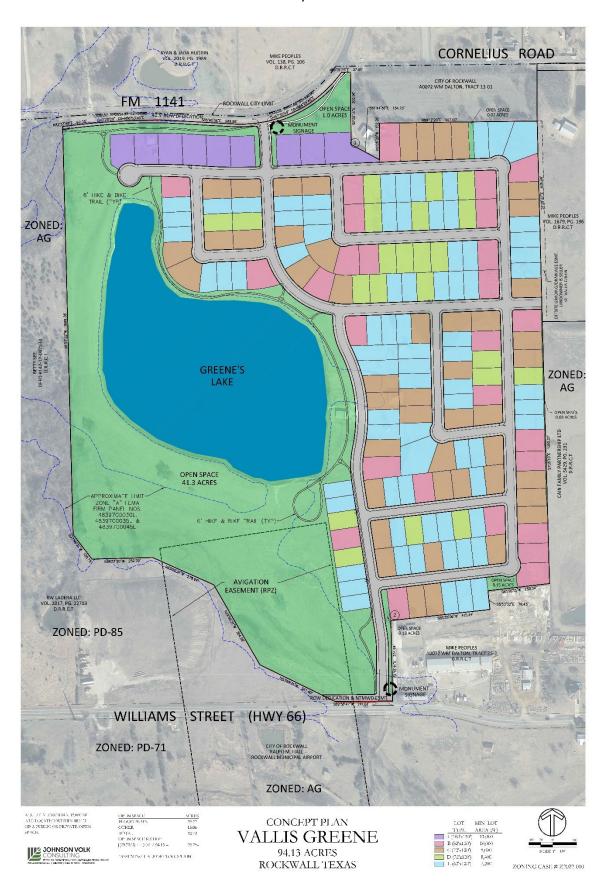


Exhibit 'C': Concept Plan



Density and Development Standards

DENSITY AND DEVELOPMENT STANDARDS.

- (1) <u>Permitted Uses.</u> Unless specifically provided by this Planned Development District ordinance, only those uses permitted within the Single-Family 10 (SF-10) District, as stipulated by the *Permissible Use Charts* contained in Article 04, *Permissible Uses*, of the Unified Development Code (UDC), are allowed on the *Subject Property*.
- (2) <u>Lot Composition and Layout</u>. The lot layout and composition shall generally conform to the Concept Plan depicted in Exhibit 'C' and stated in Table 1, which is as follows:

TABLE 1: LOT COMPOSITION

Lot Type	Minimum Lot Size (FT)	Minimum Lot Size (SF)	Dwelling Units (#)	Dwelling Units (%)
Α	100' x 130'	13,000 SF	9	04.95%
В	82' x 120'	10,000 SF	29	15.93%
С	72' x 110'	9,000 SF	45	24.73%
D	72' x 110'	8,400 SF	22	12.09%
Ε	62' x 110'	7,200 SF	77	42.31%

Maximum Permitted Units:

182

100.00%

- (3) <u>Variation in Residential Lot Composition</u>. The allocation of single-family residential lot types may deviate from the that in Subsection (2), Residential Lot Composition and Layout, of this ordinance provided that the maximum allowed total dwelling units does not exceed <u>182</u> units provided [1] a minimum of 57.69% of the total lot count be comprised of Lot Types 'A', 'B', 'C' & 'D', [2] a minimum of nine (9) Lot Type 'A' and 30 Lot Type 'B' lots are provided, and [3] a maximum of 42.30% Lot Type 'E' lots can be provided.
- (4) <u>Density and Dimensional Requirements</u>. Unless specifically provided by this Planned Development District ordinance, the development standards stipulated by the Single-Family 10 (SF-10) District, as specified by Article 05, *District Development Standards*, of the Unified Development Code (UDC) are applicable to all development on the *Subject Property*. The maximum permissible density for the *Subject Property* shall not exceed <u>1.93</u> dwelling units per gross acre of land; however, in no case should the proposed development exceed <u>182</u> units. All lots shall conform to the standards depicted in *Table 2*, which are as follows:

TABLE 2: LOT DIMENSIONAL REQUIREMENTS

Lot Type (see Concept Plan) ▶	Α	В	С	D	E
Minimum Lot Width (1)	100'	82'	72'	72'	62'
Minimum Lot Depth	130'	120'	115'	110'	110'
Minimum Lot Area	13,000 SF	10,000 SF	9,000 SF	8,400 SF	7,200 SF
Minimum Front Yard Setback (2), (5) & (6)	25'	20'	20'	20'	20'
Minimum Side Yard Setback	15'	6'	6'	6'	6'
Minimum Side Yard Setback (Adjacent to a Street) (2), (5) & (7)	15'	15'	15'	15'	15'
Minimum Length of Driveway Pavement	20'	20'	20'	20'	20'
Maximum Height ⁽³⁾	35'	35'	35'	35'	35'
Minimum Rear Yard Setback (4)	25'	20'	20'	20'	20'
Minimum Area/Dwelling Unit (SF) [Air-Conditioned Space]	2,400 SF	2,200 SF	2,200 SF	2,200 SF	2,000 SF
Maximum Lot Coverage	45'	45'	45'	65'	65'

General Notes:

^{1:} Lots fronting onto curvilinear streets, cul-de-sacs and eyebrows may have the front lot width reduced by 20% as measured at the front property line provided that the lot width will be met at the *Front Yard Building Setback*. Additionally, the lot depth on lots fronting onto curvilinear streets, cul-de-sacs and eyebrows may be reduced by up to ten (10) percent, but shall meet the minimum lot size for each lot type referenced in *Table 1*.

^{2:} The location of the *Front Yard Building Setback* as measured from the front property line.

^{3:} The Maximum Height shall be measured to the eave or top plate (whichever is greater) of the single-family home.

The location of the Rear Yard Building Setback as measured from the rear property line.

^{5:} Sunrooms, porches, stoops, bay windows, balconies, masonry clad chimneys, eaves and similar architectural features

Density and Development Standards

may encroach beyond the *Front Yard Building Setback* and *Side Yard Building Setback* by up to five (5) feet for any property. A sunroom is an enclosed room no more than 15-feet in width that has glass on at least 50% of each of the encroaching faces.

- 6: J-Swing or Traditional Swing Garages are permitted to encroach into the front yard building setback a minimum of five (5) feet
- 7: All Corner Lots that back to a lot that fronts onto the same street that the Corner Lot sides to (i.e. a Keystone Lot), shall have a setback that is equal to the front setback of the fronting lot. In addition, no solid fence shall be situated within this setback.
- (5) <u>Building Standards</u>. All development shall adhere to the following building standards:
 - (a) <u>Masonry Requirement</u>. The minimum masonry requirement for the exterior façade of all buildings shall be 90% (excluding dormers and walls over roof areas). For the purposes of this ordinance, the masonry requirement shall be limited to full width brick, natural stone, and cast stone. Cementitious fiberboard (e.g. HardiBoard or Hardy Plank) in a horizontal lap-siding, board-and-batten siding, or a decorative pattern (see examples below) may be used for up to 80% of the masonry requirement; however, administrative from the Director of Planning and Zoning approval may be requested for housing plans that utilize cementitous fiberboard in excess of 80% of the masonry requirement on a case-by-case basis.

FIGURE 1: EXAMPLES OF CEMENTITIOUS FIBERBOARD





FIGURE 2: EXAMPLES OF BOARD AND BATTEN





FIGURE 3: EXAMPLES OF HORIZONTAL LAP

Exhibit 'D':Density and Development Standards





- (b) <u>Roof Pitch</u>. A minimum of an 8:12 roof pitch is required on all structures with the exception of dormers, sunrooms and porches, which shall have a minimum of a 4:12 roof pitch.
- (c) <u>Garage Orientation and Garage Doors</u>. A total of 20.33% or 37 of the 182 garages may be oriented toward the street in a *Front Entry* garage configuration; however, the front façade of the garage must be situated a minimum of five (5) feet behind the front façade of the primary structure. The remaining 79.67% or 145 garages shall be oriented in a *J-Swing* (or *Traditional Swing*) configuration or be situated a minimum of 20-feet behind the front façade of the home. In addition, all garage configurations shall have upgraded finishes that consist of the following architectural elements: [1] coach lighting, [2] decorative wood doors or wood overlays on insulated metal doors, and [3] driveways that are constructed with ornamental stamped concrete brick pavers, stained finished, or salt finished [see Figures 4-6 for examples of upgraded or enhanced finishes].

FIGURE 4: EXAMPLES OF ENHANCED WOOD GARAGE DOOR



Exhibit 'D': Density and Development Standards









DIVIDED BAYS

CARRIAGE HARDWARE

CEDAR CLADDING

ORNAMENTAL PAVING

FIGURE 6: EXAMPLES OF UPGRADED GARAGES









Anti-Monotony Restrictions. The development shall adhere to the Anti-Monotony Matrix (6) depicted in Table 3 below (for spacing requirements see Figures 7 & 8 below).

TABLE 3: ANTI-MONOTONY MATRIX

Lot Type	Minimum Lot Size	Elevation Features
Α	13,000 SF	(1), (2), (3), (4)
В	10,000 SF	(1), (2), (3), (4)
С	9,000 SF	(1), (2), (3), (4)
D	8,400 SF	(1), (2), (3), (4)
Е	7,200 SF	(1), (2), (3), (4)

Density and Development Standards

- (a) Identical brick blends or paint colors may not occur on adjacent (*side-by-side*) properties along any block face without at least five (5) intervening homes of differing materials on the same side of the street beginning with the adjacent property and six (6) intervening homes of differing materials on the opposite side of the street.
- (b) Front building elevations shall not repeat along any block face without at least five (5) intervening homes of differing appearance on the same side of the street and six (6) intervening homes of differing appearance on the opposite side of the street. The rear elevation of homes backing to open space, Cornelius Road, FM-1141, or SH-66 shall not repeat without at least five (5) intervening homes of differing appearance. Homes are considered to have a differing appearance if any of the following two (2) items deviate:
 - (1) Number of Stories
 - (2) Permitted Encroachment Type and Layout
 - (3) Roof Type and Layout
 - (4) Articulation of the Front Façade
- (c) Permitted encroachment (*i.e.* porches and sunroom) elevations shall not repeat or be the same along any block face without at least five (5) intervening homes of sufficient dissimilarity on the same side of the street beginning with the home adjacent to the subject property and six (6) intervening homes beginning with the home on the opposite side of the street.
- (d) Each phase of the subdivision will allow for a maximum of four (4) compatible roof colors, and all roof shingles shall be an architectural or dimensional shingle (3-Tab Roofing Shingles are prohibited).

FIGURE 7: Properties line up on the opposite side of the street. Where RED is the subject property.

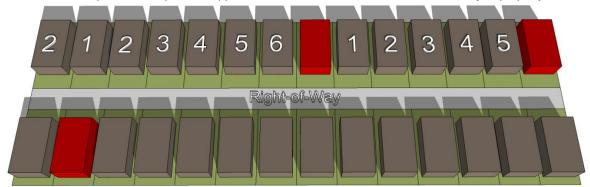
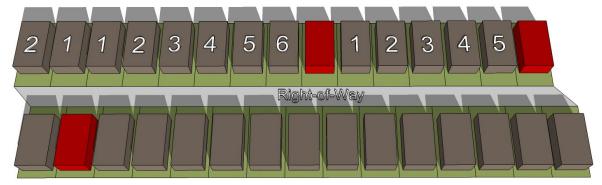


FIGURE 8: Properties do not line up on opposite side of the street. Where RED is the subject property.



Density and Development Standards

- (7) <u>Fencing Standards</u>. All individual residential fencing and walls shall be architecturally compatible with the design, materials and colors of the primary structure on the same lot, and meet the following standards:
 - (a) *Front Yard Fences*. Front yard fences shall be prohibited.
 - (b) <u>Wood Fences</u>. All solid fencing shall be constructed utilizing standard cedar fencing materials (*spruce fencing is prohibited*) that are a minimum of ½-inch or greater in thickness. Fences shall be *board-on-board* panel fence that is constructed a minimum of six (6) feet in height and a maximum of eight (8) feet in height. Posts, fasteners, and bolts shall be formed from hot dipped galvanized or stainless steel. All cedar pickets shall be placed on the public side (*i.e. facing streets, alleys, open space, parks, and/or neighboring properties*). All posts and/or framing shall be placed on the private side (*i.e. facing towards the home*) of the fence. All wood fences shall be smooth finished, free of burs and splinters, and be stained and sealed on both sides of the fence. Painting a fence with oil or latex based paint shall be prohibited.
 - (c) <u>Wrought Iron/Tubular Steel</u>. Lots located along the perimeter of roadways (*i.e. FM-1141*, Cornelius Road, and SH-66), abutting open spaces, greenbelts and parks shall be required to install a wrought iron or tubular steel fence. Wrought iron/tubular steel fences can be a maximum of six (6) feet in height. The Lot Type 'A' lots shall be required to utilize wrought iron/tubular steel fencing.
 - (d) <u>Corner Lots</u>. Corner lots fences (i.e. adjacent to the street) shall provide masonry columns at 45-feet off center spacing that begins at the rear of the property line. A maximum of six (6) foot solid board-on-board panel fence constructed utilizing cedar fencing shall be allowed between the masonry columns along the side and/or rear lot adjacent to a street. In addition, the fencing shall be setback from the side property line adjacent to a street a minimum of five (5) feet. The property owner shall be required to maintain both sides of the fence.
 - (e) <u>Solid Fences (including Wood Fences)</u>. All solid fences shall incorporate a decorative top rail or cap detailing into the design of the fence.
 - (f) <u>Fence in Easements</u>. No fencing shall be constructed in or across a North Texas Municipal Water District (NTMWD) easement and/or an easement of the City of Rockwall.
 - (g) <u>Additional Fence Requirements</u>. In addition to the abovementioned fence requirements the following additional requirements will need to be met for *Locations* **1** & **2** as depicted on *Exhibit 'C'* of this ordinance.
 - (1) <u>Location</u> 1. In Location 1, where the Lot Types 'A' & 'B' lots abut an existing single-family home that has an existing six (6) foot or greater wood fence, the wood fence shall be permitted to remain on the shared property line and serve both lots.
 - (2) <u>Location</u> 2. In Location 2, where the lots abut a non-residential land use along the southern property line, a minimum of an eight (8) foot wood fence meeting the requirements of Subsection (b), *Wood Fences*, and Subsection (e), *Solid Fences* (including Woods Fences), above shall be constructed. In addition, one (1) row of a

Density and Development Standards

minimum of four (4), four (4) inch caliper Eastern Red Cedar or Leland Cypress trees shall be planted along the rear property line of each property.

- (8) Landscape and Hardscape Standards.
 - (a) <u>Landscape</u>. Landscaping shall be reviewed and approved with the *PD Site Plan*. All Canopy/Shade Trees planted within this development shall be a minimum of four (4) caliper inches in size and all Accent/Ornamental/Under-Story Trees shall be a minimum of four (4) feet in total height. All shrubs shall be a minimum of five (5) gallons in size. Any residential lot that sides or backs to a major roadway where wrought iron/tubular steel fencing is required, shall be required to plant an additional row of shrubs adjacent to the wrought iron/tubular fence within the required 30-foot landscape buffer (i.e. on the Homeowner's Associations' [HOAs'] property). These shrubs shall be maintained by the Homeowner's Association (HOA).
 - (b) <u>Landscape Buffers</u>. All landscape buffers and plantings located within the buffers shall be maintained by the Homeowner's Association (HOA).
 - (1) <u>Landscape Buffer and Sidewalks (FM-1141)</u>. A minimum of a 30-foot landscape buffer shall be provided along FM-1141 (*outside of and beyond any required right-of-way dedication*), and shall incorporate ground cover, a *built-up* berm and shrubbery along the entire length of the frontage. Berms and/or shrubbery shall have a minimum height of 30-inches and a maximum height of 48-inches. In addition, three (3) canopy trees and four (4) accent trees shall be planted per 100-feet of linear frontage. A meandering six (6) foot trail shall be constructed within the 30-foot landscape buffer.
 - (2) <u>Landscape Buffer and Sidewalks (SH-66)</u>. A minimum of a 30-foot landscape buffer shall be provided along SH-66 (*outside of and beyond any required right-of-way dedication*), and shall incorporate ground cover, a *built-up* berm and shrubbery along the entire length of the frontage. Berms and/or shrubbery shall have a minimum height of 30-inches and a maximum height of 48-inches. In addition, three (3) canopy trees and four (4) accent trees shall be planted per 100-feet of linear frontage. A meandering six (6) foot trail shall be constructed within the 30-foot landscape buffer.
 - (3) <u>Landscape Buffers (Adjacent to Open Space)</u>. A minimum of a ten (10) foot landscape buffer shall be provided along streets that have frontage on open space. This landscape buffer shall incorporate one (1) canopy tree and one (1) accent tree per 50-feet of linear frontage.
 - (c) <u>Street Trees</u>. The Homeowner's Association (HOA) shall be responsible for the maintenance of all street trees and will be required to maintain a minimum of 14-feet vertical clearance height for any trees overhanging a public right-of-way. Street trees shall be planted a minimum of five (5) feet from public water, sanitary sewer and storm lines. All street trees shall be reviewed with the *PD Site Plan*.
 - (d) <u>Residential Lot Landscaping</u>. Prior to the issuance of a Certificate of Occupancy (CO), all residential lots depicted on *Exhibit* 'C' shall be landscaped with a minimum of two (2), four (4) inch caliper canopy trees (as measured per Article 08, Landscape and Fence Standards, of the Unified Development Code [UDC]) within the front yard. In addition,

Density and Development Standards

corner lots shall be required to add a minimum of two (2), four (4) inch caliper canopy trees (as measured per Article 08, Landscape and Fence Standards, of the Unified Development Code [UDC]) within the side yard facing the street.

- (e) <u>Irrigation Requirements</u>. Irrigation shall be installed for all required landscaping located within common areas, landscape buffers and/or open space. Irrigation installed in these areas shall be designed by a Texas licensed irrigator or landscape architect and shall be maintained by the Homeowner's Association (HOA).
- (f) <u>Hardscape</u>. Hardscape plans indicating the location of all sidewalks and trails shall be reviewed and approved with the *PD Site Plan*.
- (9) <u>Street</u>. All streets (excluding drives, fire lanes and private parking areas) shall be built according to City street standards.
- (10) <u>Lighting</u>. Light poles shall not exceed 20-feet in total height (*i.e.* base and lighting standard). All fixtures shall be directed downward and be positioned to contain all light within the development area.
- (11) <u>Sidewalks</u>. All sidewalks adjacent to a street shall be a maximum of two (2) feet inside the right-of-way line and be five (5) feet in overall width.
- (12) <u>Buried Utilities</u>. New distribution power-lines required to serve the <u>Subject Property</u> shall be placed underground, whether such lines are located internally or along the perimeter of the <u>Subject Property</u>, unless otherwise authorized by the City Council. Temporary power-lines constructed across undeveloped portions of the <u>Subject Property</u> to facilitate development phasing and looping may be allowed above ground, but shall not be considered existing lines at the time the area is developed, and if they are to become permanent facilities, such lines shall be placed underground pursuant to this paragraph. Franchise utilities shall be placed within a ten (10) foot public utility easement behind the sidewalk, between the home and the property line.
- (13) Open Space/Public Park. The development shall consist of a minimum of 20% open space (or a minimum of 18.794-acres -- as calculated using the formula stipulated in the Comprehensive Plan), and generally conform to the Concept Plan contained in Exhibit 'C' of this ordinance. In addition, the developer shall be required to use the pro-rata equipment and cash-in-lieu of land fees -- in the amounts stipulated by the Parkland Dedication Ordinance -- to establish a public park with amenities on the four (4) acre tract of land (i.e. Tract 13-01 of the W. M. Dalton Survey, Abstract 72) owned by the City of Rockwall adjacent to Cornelius Road. Amenities for this public park shall include irrigation, parking, a playground, walking trails, and benches. All equipment and improvements within the public park shall be built to the specifications stipulated by the Director of Parks and Recreation, and shall be provided by the developer in conjunction with the development of the proposed subdivision. Funds provided by the developer shall not be required to exceed the fees required through the Parkland Dedication Ordinance. Plans for the proposed public park shall be reviewed and recommended by the Parks and Recreation Board and approved by the City Council with the Preliminary Plat/Master Parks and Open Space Plan. In the event that the design of the public park cannot be agreed up by the Developer and the City of Rockwall, the *Developer* shall have the ability to satisfy the fees through the normal payment method dictated by the Parkland Dedication Ordinance.

Density and Development Standards

- (14) <u>Trails</u>. A minimum of a six (6) foot concrete trail system shall be constructed generally in the same location as the trail system depicted in *Exhibit 'C'* of this ordinance.
- (15) <u>Neighborhood Signage and Enhancements</u>. Permanent subdivision identification signage shall be required at all major entry points for the proposed subdivision. Final design and location of any entry features shall be reviewed and approved with the *PD Site Plan*; however, the signage should be equal to or better than the representative signage depicted in *Exhibit 'C'*. The developer shall provide enhanced landscaping areas at all entry points to the *Subject Property*. The final design of these areas shall be provided on the *PD Site Plan*.
- (16) <u>Homeowner's Association (HOA)</u>. A Homeowner's Association (HOA) shall be created to enforce the restrictions established in accordance with the requirements of Section 38-15 of the Subdivision Regulations contained within the Municipal Code of Ordinances of the City of Rockwall. The HOA shall also maintain all private neighborhood parks, trails, open space and common areas (including drainage facilities), floodplain areas, irrigation, landscaping, screening fences and neighborhood signage associated with this development. These areas are required to be delineated on the PD Site Plan.
- (17) <u>Variances</u>. The variance procedures and standards for approval that are set forth in the Unified Development Code (UDC) shall apply to any application for variances to this ordinance.

Teague, Kristy

Subject:

City Council Meeting April 18, 2022

From: Ellis Bentley

Sent: Wednesday, April 13, 2022 10:43 AM
To: Teague, Kristy <KTeague@Rockwall.com>
Subject: City Council Meeting April 18, 2022

Good morning Kristy,

This is Ellis Bentley and I wanted to get on the city council agenda for April 18, 2022.

The matter at hand is the billing for water and sewer and the accuracy or non accuracy of the billing as well as why there is no reminder that you're credit card is about to expire.

I have the last 14 months of bills and there's just no sense to the billing and the graphs that are on each bill I was told aren't accurate.

I just have several questions as to how in the 21st century we can still have issues like this?

Ellis



MEMORANDUM

TO: Mary Smith, City Manager

CC: Honorable Mayor and City Council

FROM: Ryan Miller, Director of Planning and Zoning

DATE: April 18, 2022

SUBJECT: Z2022-013; SPECIFIC USE PERMIT (SUP) FOR RESIDENTIAL INFILL IN

AN ESTABLISHED SUBDIVISION

Attachments

Case Memo

Development Application

Location Map

HOA Notification Map

Property Owner Notification Map

Property Owner Notification List

Public Notice

Building Elevations

Building Perspectives

Residential Plot Plan

Housing Analysis

Draft Ordinance

Summary/Background Information

Hold a public hearing to discuss and consider a request by Rodolfo Cardenas of CARES Home Builder, Inc. for the approval of an ordinance for a Specific Use Permit (SUP) for *Residential Infill in an Established Subdivision* on a 0.1650-acre parcel of land identified as Lot 985A of the Rockwall Lake Estates #2 Addition, City of Rockwall, Rockwall County, Texas, zoned Planned Development District 75 (PD-75) for Single-Family 7 (SF-7) District land uses, addressed as 130 Chris Drive, and take any action necessary (1st Reading).

Action Needed

The City Council is being asked to approve, approve with conditions or deny the proposed Specific Use Permit (SUP).

PHONE: (972) 771-7745 • EMAIL: PLANNING@ROCKWALL.COM

TO: Mayor and City Council

DATE: April 18, 2022

APPLICANT: Rodolfo Cardenas; *CARES Home Builder, Inc.*

CASE NUMBER: Z2022-013; Specific Use Permit (SUP) for Residential Infill in an Established Subdivision

SUMMARY

Hold a public hearing to discuss and consider a request by Rodolfo Cardenas of CARES Home Builder, Inc. for the approval of a Specific Use Permit (SUP) for Residential Infill in an Established Subdivision on a 0.1650-acre parcel of land identified as Lot 985A of the Rockwall Lake Estates #2 Addition, City of Rockwall, Rockwall County, Texas, zoned Planned Development District 75 (PD-75) for Single-Family 7 (SF-7) District land uses, addressed as 130 Chris Drive, and take any action necessary.

BACKGROUND

The subject property was originally platted as Lot 985A of the Rockwall Lake Estates #2 Addition. On February 17, 2009, the subject property -- along with the rest of the Lake Rockwall Estates Subdivision -- was annexed into the City of Rockwall by Ordinance No. 09-07. On September 21, 2009, the City Council rezoned the Lake Rockwall Estates Subdivision from an Agricultural (AG) District to Planned Development District 75 (PD-75) [Ordinance No. 09-37] for Single-Family 7 (SF-7) District land uses. On January 4, 2016, the City Council amended Planned Development District 75 (PD-75) with Ordinance No. 16-01, which made minor changes to the Consideration of a Special Request section of the ordinance.

PURPOSE

The applicant is requesting the approval of a Specific Use Permit (SUP) for the purpose of constructing a single-family home on the subject property in accordance with Subsection 02.03(B)(11), Residential Infill in or Adjacent to an Established Subdivision, of Article 04, Permissible Uses, of the Unified Development Code (UDC).

ADJACENT LAND USES AND ACCESS

The subject property is located at 130 Chris Drive. The land uses adjacent to the subject property are as follows:

North: Directly north of the subject property are several residential lots developed with traditional single-family homes and

modular homes that are zoned Planned Development District 75 (PD-75) for Single Family 7 (SF-7) District land uses. Beyond that is Evans Road, which is identified as a R2U (i.e. residential, two [2] lane, undivided roadway) on

the City's Master Thoroughfare Plan contained in the OURHometown Vision 2040 Comprehensive Plan.

South: Directly south of the subject property are two (2) residential lots -- one (1) that is vacant and one (1) that is developed with a single-family home -- that are zoned Planned Development District 75 (PD-75) for Single Family 7 (SF-7)

District land uses. Beyond this is County Line Road, which is identified as a Minor Collector on the City's Master

Thoroughfare Plan contained in the OURHometown Vision 2040 Comprehensive Plan.

East: Directly east of the subject property is Chris Drive, which is identified as a R2U (*i.e. residential, two [2] lane, undivided roadway*) on the City's Master Thoroughfare Plan contained in the OURHometown Vision 2040 Comprehensive Plan. Beyond this are several residential lots developed with traditional single-family homes and modular homes that are zoned Planned Development District 75 (PD-75) for Single Family 7 (SF-7) District land uses. East of this is Yvonne Drive, which is identified as a R2U (*i.e. residential, two [2] lane, undivided roadway*) on

the City's Master Thoroughfare Plan contained in the OURHometown Vision 2040 Comprehensive Plan.

West:

Directly west of the subject property are several residential lots developed with modular homes and a vacant lot that are zoned Planned Development District 75 (PD-75) for Single Family 7 (SF-7) District land uses. Beyond this is Lynne Drive, which is identified as a R2U (*i.e. residential, two [2] lane, undivided roadway*) on the City's Master Thoroughfare Plan contained in the OURHometown Vision 2040 Comprehensive Plan.

CHARACTERISTICS OF THE REQUEST AND CONFORMANCE TO THE CITY'S CODES

Article 13, *Definitions*, of the Unified Development Code (UDC) defines *Residential Infill in or Adjacent to an Established Subdivision* as "(t)he new development of a single-family home or duplex on an existing vacant or undeveloped parcel of land or the redevelopment of a developed parcel of land for a new single-family home or duplex within an established subdivision that is mostly or entirely built-out." An established subdivision is further defined in Subsection 02.03(B)(11) of Article 04, *Permissible Uses*, of the UDC as "...a subdivision that consists of five (5) or more lots, that is 90% developed, and that has been in existence for more than ten (10) years." In this case, the subject property is located within the Lake Rockwall Estates East Subdivision. This subdivision has been in existence since prior to 1968, consists of more than five (5) lots, and is considered to be more than 90% developed. The *Permissible Use Charts* contained in Article 04, *Permissible Uses*, of the UDC, requires a Specific Use Permit (SUP) for *Residential Infill in or Adjacent to an Established Subdivision* in all single-family zoning districts, the Two-Family (2F) District, the Downtown (DT) District, and the Residential-Office (RO) District. This property, being in Planned Development District 75 (PD-75) and designated for Single-Family 7 (SF-7) District land uses, requires a Specific Use Permit (SUP).

In addition, Subsection 02.03(B)(11) of Article 04, Permissible Uses, of the UDC states that, "...the Planning and Zoning Commission and City Council shall consider the proposed size, location, and architecture of the home compared to the existing housing ... [and] (a)ll housing proposed under this section [i.e. Residential Infill in or Adjacent to an Established Subdivision] shall be constructed to be architecturally and visually similar or complimentary to the existing housing ..." The following is a summary of observations concerning the housing on Chris Drive compared to the house proposed by the applicant:

Housing Design and Characteristics Existing Housing on Chris Drive in a Close Proximity to the Subject Property		Proposed House	
Building Height	One (1) Story	One (1) Story	
Building Orientation	All of the homes are oriented towards Chris Drive	The front elevation of the home will face onto Chris Drive.	
Year Built	1978-2019	N/A	
Building SF on Property	980 SF – 2,153 SF	2,241 SF	
Building Architecture Single-Family and Modular Homes, Some Vacant Lots		Comparable Architecture to the Surrounding Newer Single-Family Homes	
Building Setbacks:			
Front	The front yard setbacks are 20 to 35-Feet	20-Feet	
Side	The side yard setbacks are 0 to 33-Feet	5-Feet	
Rear	The rear yard setbacks are 10 to 38-Feet	10-Feet	
Building Materials	Brick, Vinyl Siding, and Modular Panels	Brick	
Paint and Color	Gray, White, Brown, Blue, Yellow	N/A	
Roofs	Composite Shingles & Metal	Composite Shingle	
Driveways/Garages	Flat-Front Entry, Carports, and Single-Family Homes	The garage will be set up approximately 6-feet 6-	
	without Garages	inches in front of the front façade of the home.	

According to Section 04, Residential Parking, of Article 06, Parking and Loading, of the Unified Development Code (UDC), "(i)n single-family or duplex districts, parking garages must be located at least 20-feet behind the front façade for front entry garages ..." In this case, the applicant is proposing to put the garage approximately six (6) feet, six (6) inches in front of the front façade of the home, and if approved the Planning and Zoning Commission and City Council will be waiving this requirement. Staff should note that this waiver has been approved in the Lake Rockwall Estates Subdivision in previous cases.

With the exception of the garage setback requirements, the proposed single-family home meets all of the density and dimensional requirements for the Single-Family 7 (SF-7) District as stipulated by Planned Development District 75 (PD-75) and the Unified Development Code (UDC). For the purpose of comparing the proposed single-family home to the existing single-family housing located adjacent to or in the vicinity of the subject property, staff has provided photos of the properties along Chris Drive. The proposed building elevations have also been provided in the attached packet. The approval of this request is

a discretionary decision for the City Council pending a recommendation from the Planning and Zoning Commission and a finding that the proposed house will not have a negative impact on the existing subdivision.

NOTIFICATIONS

On March 25, 2022, staff mailed 107 notices to property owners and occupants within 500-feet of the subject property. There are no Homeowner's Associations (HOAs) within 1,500-feet of the subject property participating in the Neighborhood Notification Program. Additionally, staff posted a sign on the subject property, and advertised the public hearings in the Rockwall Herald Banner as required by the Unified Development Code (UDC). At the time this report was drafted, staff had not received any notices with regard to the applicant's request.

CONDITIONS OF APPROVAL

If the City Council chooses to approve of the applicant's request for a <u>Specific Use Permit (SUP)</u> for Residential Infill in an Established Subdivision, then staff would propose the following conditions of approval:

- (1) The applicant shall be responsible for maintaining compliance with the operational conditions contained in the Specific Use Permit (SUP) ordinance and which are detailed as follows:
 - (a) Development of the *Subject Property* shall generally conform to the <u>Residential Plot Plan</u> as depicted in *Exhibit 'B'* of the draft ordinance.
 - (b) Construction of a single-family home on the *Subject Property* shall generally conform to the *Building Elevations* depicted in *Exhibit 'C'* of the draft ordinance; and,
 - (c) Once construction of the single-family home has been completed, inspected, and accepted by the City, the Specific Use Permit (SUP) shall expire, and no further action by the property owner shall be required.
- (2) The subject property will be required to replat prior to obtaining any building permits.
- (3) Any construction resulting from the approval of this <u>Specific Use Permit (SUP)</u> shall conform to the requirements set forth by the Unified Development Code (UDC), the International Building Code (IBC), the Rockwall Municipal Code of Ordinances, city adopted engineering and fire codes and with all other applicable regulatory requirements administered and/or enforced by the state and federal government.

PLANNING AND ZONING COMMISSION

On April 12, 2022, the Planning and Zoning Commission approved a motion to recommend approval of the Specific Use Permit (SUP) by a vote of 6-0, with Commissioner Conway absent.

CITY OF ROCKWALL

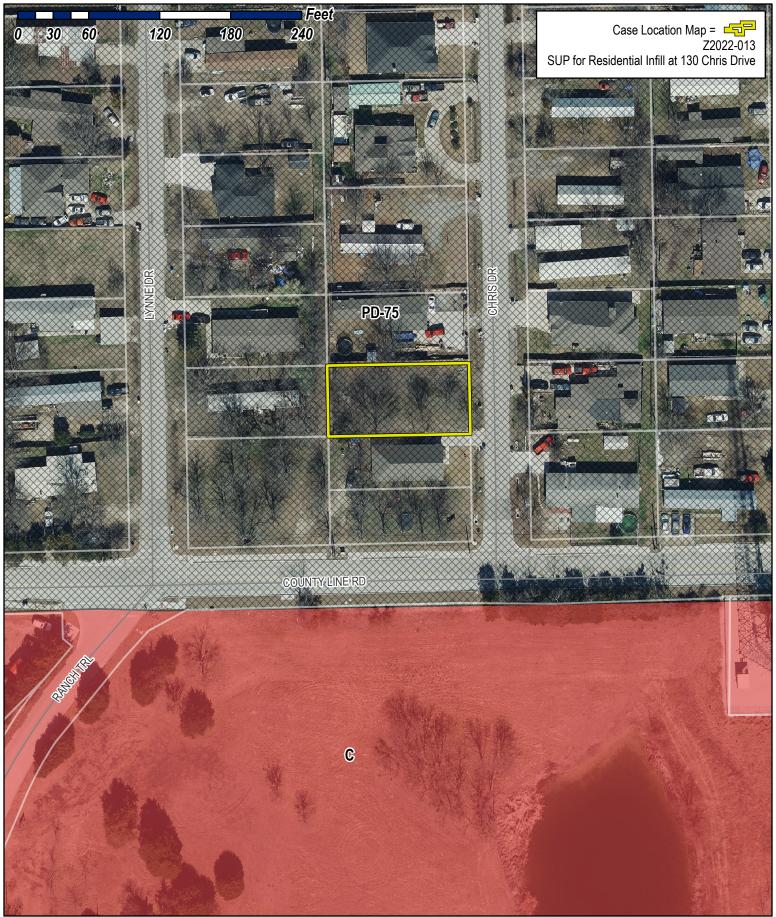


DEVELOPMENT APPLICATION

City of Rockwall Planning and Zoning Department 385 S. Goliad Street Rockwall, Texas 75087

PLANNING & ZONING CASE NO.	22022-013
NOTE: THE APPLICATION IS NOT C CITY UNTIL THE PLANNING DIRECT SIGNED BELOW.	
DIRECTOR OF PLANNING:	
CITY ENGINEER:	

Please check the ap	ppropriate box below to indicate	e the type of develo	opment request [S	SELECT ONLY C	ONE BOXJ:		
Platting Application Fees: [] Master Plat (\$100.00 + \$15.00 Acre) ¹ [] Preliminary Plat (\$200.00 + \$15.00 Acre) ¹ [] Final Plat (\$300.00 + \$20.00 Acre) ¹ [] Replat (\$300.00 + \$20.00 Acre) ¹ [] Amending or Minor Plat (\$150.00) [] Plat Reinstatement Request (\$100.00) Site Plan Application Fees: [] Site Plan (\$250.00 + \$20.00 Acre) ¹ [] Amended Site Plan/Elevations/Landscaping Plan (\$100.00)			Zoning Application Fees: [] Zoning Change (\$200.00 + \$15.00 Acre) ¹ [] Specific Use Permit (\$200.00 + \$15.00 Acre) ¹ [] PD Development Plans (\$200.00 + \$15.00 Acre) ¹ Other Application Fees: [] Tree Removal (\$75.00) [] Variance Request (\$100.00) Notes: ¹: In determining the fee, please use the exact acreage when multiplying by the per acre amount. For requests on less than one acre, round up to one (1) acre.				
PROPERTY INFO	DRMATION [PLEASE PRINT]	100					
Address	130 Chris Dr R	Lockwall T	TX 75032	2			
	Rockwall Lake 6			Lot	985A	Block	
	Rockwall						
ZONING, SITE P	LAN AND PLATTING INFOR	RMATION [PLEASE	PRINT]				
Current Zoning	PD 75		Current Use	Reside	ntial		
Proposed Zoning	PD 75		Proposed Use	Reside	ntial		
Acreage	.165	Lots [Current]	1	Lot	s [Proposed]	1	
	DPLATS: By checking this box you ackrure to address any of staff's comments by						rov
OWNER/APPLIC	CANT/AGENT INFORMATION	ON [PLEASE PRINT/C					
	CARES Home Build	ler INC	[] Applicant	CARES	Home B	vilder INC	-
Contact Person	Rodolfo Cardenas		Contact Person	Rodolfo	Carder	192	
Address	3637 Marquis Dr Suite #112			3637 M Suite #	narquis 112	Dr	
City, State & Zip	Garland, Tx 75	042	City, State & Zip	Charland	TX 7	5042	
	469-471-4903		Phone	469-471	- 4903		
E-Mail			E-Mail			- American	
Before me, the undersig	CATION [REQUIRED] gned authority, on this day personally a ue and certified the following:	ppeared Rout	lfo Carden	$\int_{0}^{\infty} [\mathit{Owner}] \; the \; t$	indersigned, who	stated the information	on o
cover the cost of this ap that the City of Rockwo	on the owner for the purpose of this app oplication, has been paid to the City of R all (i.e. "City") is authorized and permit any copyrighted information submitted	ockwall on t <u>his the </u> ted to provide informa	tion-contained within	this application	2022 . By sign to the public. The	ning this application, I or City is also authorized	d an
Given under my hand a	nd seal of office on this the	day of Marc	M_, 20 22	STARY	151	GARCIA	
* *	Owner's Signature	1.			My Commis	#130194485 sion Expires 1, 2023	
Notary Public in	and for the State of Texas	me Horas		My Co	ommission Expires	- Joseph	





City of Rockwall

Planning & Zoning Department 385 S. Goliad Street Rockwall, Texas 75032 (P): (972) 771-7745 (W): www.rockwall.com The City of Rockwall GIS maps are continually under development and therefore subject to change without notice. While we endeavor to provide timely and accurate information, we make no guarantees. The City of Rockwall makes no warranty, express or implied, including warranties of merchantability and fitness for a particular purpose. Use of the information is the sole responsibility of the user.

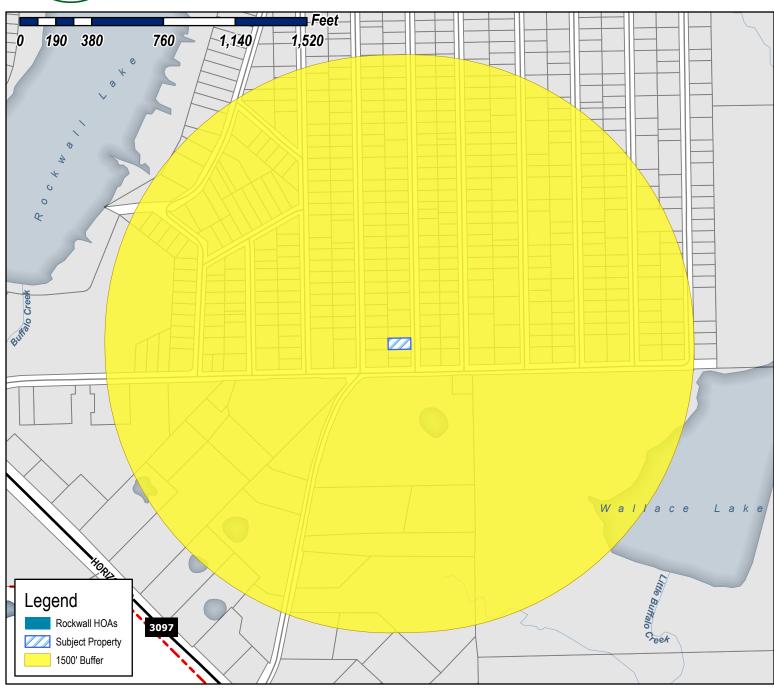




City of Rockwall

Planning & Zoning Department 385 S. Goliad Street Rockwall, Texas 75087 (P): (972) 771-7745 (W): www.rockwall.com The City of Rockwall GIS maps are continually under development and therefore subject to change without notice. While we endeavor to provide timely and accurate information, we make no guarantees. The City of Rockwall makes no warranty, express or implied, including warranties of merchantability and fitness for a particular purpose. Use of the information is the sole responsibility of the user.





Case Number: Z2022-013

Case Name: SUP for Residential Infill

Case Type: Zoning

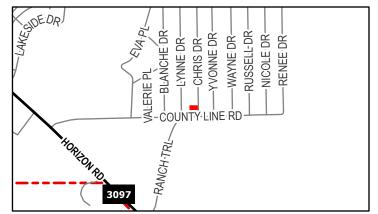
Zoning: Planned Development District 75

(PD-75)

Case Address: 130 Chris Drive

Date Saved: 3/17/2022

For Questions on this Case Call (972) 771-7745

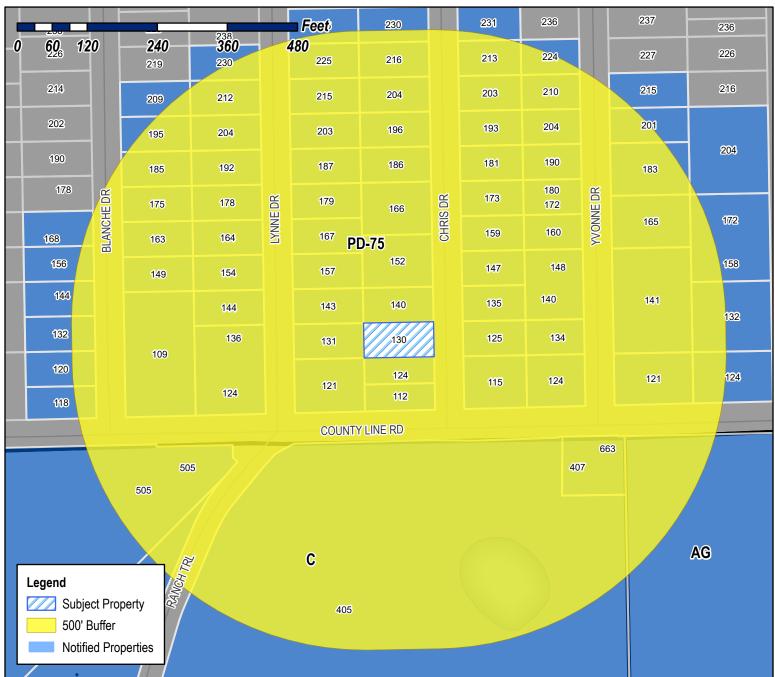




City of Rockwall

Planning & Zoning Department 385 S. Goliad Street Rockwall, Texas 75087 (P): (972) 771-7745 (W): www.rockwall.com The City of Rockwall GIS maps are continually under development and therefore subject to change without notice. While we endeavor to provide timely and accurate information, we make no guarantees. The City of Rockwall makes no warranty, express or implied, including warranties of merchantability and fitness for a particular purpose. Use of the information is the sole responsibility of the user.





Case Number: Z2022-013

Case Name: SUP for Residential Infill

Case Type: Zoning

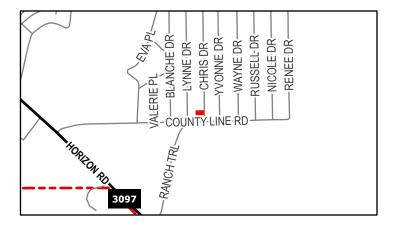
Zoning: Planned Development District 75

(PD-75)

Case Address: 130 Chris Drive

Date Saved: 3/17/2022

For Questions on this Case Call (972) 771-7745



VARGAS RICARDO 109 BLANCHE DR ROCKWALL, TX 75032 ROCKWALL HOUSING DEVELOPMENT
CORPORATION
112 CHRIS DR
ROCKWALL, TX 75032

GAMBOA SOCORRO 114 W RIDGEWOOD DR GARLAND, TX 75041

CANIZALES ELIDA VILLAREAL 115 CHRIS DR ROCKWALL, TX 75032 GALLEGOS JOSE GUADALUPE 118 BLANCHE DR ROCKWALL, TX 75032 ROCKWALL LAKE PROPERTIES 120 BLANCHE DR ROCKWALL, TX 75032

PARTIDA EDUARDO A AND IRMA 121 YVONNE DR ROCKWALL, TX 75032 MAYES CHRISTOPHER 121 LYNNE DR ROCKWALL, TX 75032

FERNANDEZ URBANO 1235 VZ CR3425 WILLS POINT, TX 75169

DE SANTIAGO OSCAR MANUEL ACOSTA 124 WAYNE DR ROCKWALL, TX 75032 ROCKWALL HOUSING DEVELOPMENT
CORPORATION
124 CHRIS DR
ROCKWALL, TX 75032

FERNANDEZ URBANO 124 LYNNE DR ROCKWALL, TX 75032

JIMENEZ RICARDO 124 YVONNE DR ROCKWALL, TX 75032

RANGEL ADELA 125 CHRIS DR ROCKWALL, TX 75032 ESPINOZA ERIKA ARACELI 125 NICOLE DR ROCKWALL, TX 75032

LICEA JOSE DELFINO 130 CHRIS DR ROCKWALL, TX 75032 DIAZ JOSE LUIS 131 LYNNE DR ROCKWALL, TX 75032 FLORES DAYANARA & JAMES GLEASON 132 BLANCHE DR ROCKWALL, TX 75032

ESPINOZA ERIKA ARACELI 132 WAYNE DR ROCKWALL, TX 75032

HERNANDEZ SONIA BETANCOURT 134 YVONNE DR ROCKWALL, TX 75032 HILTON THOMAS 135 CHRIS DRIVE ROCKWALL, TX 75032

SANCHEZ ROSA & ISMAEL PALACIOS 140 CHRIS DR ROCKWALL, TX 75032

HOLGUIN CECILIA 140 YVONNE DRIVE ROCKWALL, TX 75032 JONES CHARLES WILLARD 141 YVONNE DR ROCKWALL, TX 75032

DIAZ JOSE LUIS 143 LYNNE DR ROCKWALL, TX 75032 GARCIA MARTIN 144 BLANCHE DR ROCKWALL, TX 75032 MBA CUSTOM HOMES LLC 144 LYNNE DR ROCKWALL, TX 75032

BETETA RUTH E 1452 GREENBROOK DR ROCKWALL, TX 75032 ALMARAZ JUAN V DIAZ 147 CHRIS LANE ROCKWALL, TX 75032 VARGAS RICARDO 149 BLANCHE DR ROCKWALL, TX 75032

ESPARZA JUANA	MEZA FRANCISCO J AND YOLANDA S	MBA CUSTOM HOMES LLC		
15047 SE 152ND DR	150 CHRIS DR	154 LYNNE DR		
CLACKAMAS, OR 97015	ROCKWALL, TX 75032	ROCKWALL, TX 75032		
VAZQUEZ RAMON LOPEZ 156 BLANCHE DR ROCKWALL, TX 75032	PEREZ GILBERTO AND JUANITA PEREZ 157 LYNNE DR ROCKWALL, TX 75032	RODRIGUEZ YUNIOR ARROYO 158 WAYNE DR ROCKWALL, TX 75032		
BETETA RUTH E	ZAVALA HUMBERTO & IMELDA	VARGAS RICARDO		
159 CHRIS DR	160 YVONNE DR	163 BLANCHE DR		
ROCKWALL, TX 75032	ROCKWALL, TX 75032	ROCKWALL, TX 75032		
HERNANDEZ JOSE O AND MIRIAM G SALAZAR AND JESUS HERNANDEZ SALAZAR 164 LYNNE DR ROCKWALL, TX 75032	MARTINEZ JOSE G 165 YVONNE DR ROCKWALL, TX 75032	LOREDO SUSANA 166 CHRIS DR ROCKWALL, TX 75032		
CHEPETLA ANTHONY	PALICIOS MARIA	CARRILLO JORGE		
167 LYNNE DRIVE	168 BLANCHE DR	173 CHRIS DR		
ROCKWALL, TX 75032	ROCKWALL, TX 75032	ROCKWALL, TX 75032		
GOMEZ ALEJANDRO	PALACIOS ARIEL	CRUZ IGNACIO		
175 BLANCHE DR	178 LYNNE DR	179 LYNNE DR		
ROCKWALL, TX 75032	ROCKWALL, TX 75032	ROCKWALL, TX 75032		
HOLGUIN CECILIA 180 YVONNE DR ROCKWALL, TX 75032	JIMENEZ ALMA RODRIGUEZ 181 CHRIS DR ROCKWALL, TX 75032	YANEZ FERNANDO AND JUAN A YANEZ 183 YVONNE ROCKWALL, TX 75032		
GUTIERREZ DONATILO & BLANCA	ESQUIVEL ZAIDA	RETANA JOSE L		
185 BLANCHE DR	186 CHRIS DRIVE	187 LYNNE DR		
ROCKWALL, TX 75032	ROCKWALL, TX 75032	ROCKWALL, TX 75032		
SANCHEZ ALEJANDRO & KARLA CAMACHO 190 YVONNE DR ROCKWALL, TX 75032	GUTIERREZ DONATILO & BLANCA 192 LYNNE DR ROCKWALL, TX 75032	RANGEL JUAN 193 CHRIS DR ROCKWALL, TX 75032		
GARCIA JOSE	CARMONA JOEL	RAMIREZ RUBIN & MARTHA		
195 BLANCHE DR	196 CHRIS DR	200 CHAMBERLAIN DR		

ROCKWALL, TX 75032

FATE, TX 75189

ROCKWALL, TX 75032

CROWN CASTLE TOWERS 09 LLC 2000 CORPORATE DRIVE CANONSBURG, PA 15317 YANEZ JUAN 201 YVONNE DR ROCKWALL, TX 75032 WILSON JAMES F AND
TAMMY M UNDERWOOD AND CAITLIN A DAVISWILSON
203 LYNNE DRVE
ROCKWALL, TX 75032

CORDOVA JUAN JOSE RANGEL 203 CHRIS DR ROCKWALL, TX 75032 MEDINA MARIA V AND MARITZA ALONSO 204 YVONNE ROCKWALL, TX 75032

REYES MARIA ISABEL AND RAMIRO M 204 CHRIS DR ROCKWALL, TX 75032

CRUZ MARIA D AND IGNACIO D 204 LYNNE DR ROCKWALL, TX 75032 RAMIREZ RUBIN & MARTHA 204 WAYNE DR ROCKWALL, TX 75032 URBINA ARACELI C 209 BLANCHE DR ROCKWALL, TX 75032

MAYES CHRISTOPHER 210 CARRIAGE HILL LN HEATH, TX 0 GAMBOA SOCORRO 210YVONNEDR ROCKWALL, TX 75032 CRUZ MARIA D AND IGNACIO D 212 LYNNE DR ROCKWALL, TX 75032

GALLEGOS JOSE GUADALUPE 212 LYNNE DR ROCKWALL, TX 75032 BALDERAS JOSE C GARCIA & ERIKA MARTINEZ
PEREZ
213 CHRIS DRIVE
ROCKWALL, TX 75032

WILSON JAMES F AND
TAMMY M UNDERWOOD AND CAITLIN A DAVISWILSON
215 LYNNE DR
ROCKWALL, TX 75032

MOLINA JAIME 215 YVONNE DR ROCKWALL, TX 75032 QUEVEDO OSCAR F 216 CHRIS DR ROCKWALL, TX 75032 CARMONA JOEL 221 NICOLE DR ROCKWALL, TX 75032

MAZARIEGOS ROMULO AND ESTELA 224 YVONNE DR ROCKWALL, TX 75032 ESPARZA JUANA 225 LYNNE DR ROCKWALL, TX 75032 YANEZ MARIA TERESA 230 CHRIS DR ROCKWALL, TX 75032

PEREZ FERMIN 230 LYNNE DRIVE ROCKWALL, TX 75032 HERNANDEZ GUILLERMINA 231 CHRIS DRIVE ROCKWALL, TX 75032 CARMONA MARTIN SALVADOR 235 LYNNE DR ROCKWALL, TX 75032

JIMENEZ RICARDO 2847 TANGLEGLEN DR ROCKWALL, TX 75032 QUEVEDO OSCAR F 293 YVONNE ROCKWALL, TX 75032 RANCH TRAIL VENTURES LLC 315 RANCH TRAIL ROCKWALL, TX 75040

MOLINA JAIME 340 YVONNE DR ROCKWALL, TX 75032 PALICIOS MARIA 365 LYNNE DR ROCKWALL, TX 75032 MEZA FRANCISCO J AND YOLANDA S 3778 PR 3843 QUINLAN, TX 75474 ARMS OF AMERICA LLC AND C2LA LLC 382RANCHTRL ROCKWALL, TX 75032

CROWN CASTLE TOWERS 09 LLC 407 RANCH TRAIL ROCKWALL, TX 75032 MBA CUSTOM HOMES LLC 430 RENEE DRIVE ROCKWALL, TX 75032

CORDOVA JUAN JOSE RANGEL 4427 FM 550 ROYSE CITY, TX 75189 RANGEL JUAN 4427 FM 550 ROYSE CITY, TX 75187 LICEA JOSE DELFINO 448 LYNNE DR ROCKWALL, TX 75032

DIAZ JOSE LUIS 494 LYNNE DR ROCKWALL, TX 75032 BIG LEAGUE SPORTS ACADEMY INC 505 COUNTY LINE RD ROCKWALL, TX 75032 ARMS OF AMERICA LLC AND C2LA LLC 525 E CENTERVILLE RD GARLAND, TX 75041

BIG LEAGUE SPORTS ACADEMY INC 5508 FOREST LANE DALLAS, TX 75230 ROCKWALL LAKE PROPERTIES 5713 SECREST CT GOLDEN, CO 80403 GARCIA MARTIN 590 SUN VALLEY DR ROYSE CITY, TX 75189

REYES MARIA ISABEL AND RAMIRO M 603 S CREEK DR ROYSE CITY, TX 75189 FLORES DAYANARA & JAMES GLEASON 611 MEADOW DR ROCKWALL, TX 75032

WALLACE LAND PARTNERS L P 6271 HORIZON RD ROCKWALL, TX 75032

GUTIERREZ DONATILO & BLANCA 6514 BUNKER HILL CT ROWLETT, TX 75089 ROCKWALL HOUSING DEVELOPMENT CORPORATION 787 HAIL DRIVE ROCKWALL, TX 75032 Property Owner and/or Resident of the City of Rockwall:

You are hereby notified that the City of Rockwall Planning and Zoning Commission and City Council will consider the following application:

Case No. Z2022-013: SUP for Residential Infill in an Established Subdivision at 130 Chris Drive

Hold a public hearing to discuss and consider a request by Rodolfo Cardenas of CARES Home Builder, Inc. for the approval of a <u>Specific Use Permit (SUP)</u> for Residential Infill in an Established Subdivision on a 0.1650-acre parcel of land identified as Lot 985A of the Rockwall Lake Estates #2 Addition, City of Rockwall, Rockwall County, Texas, zoned Planned Development District 75 (PD-75) for Single-Family 7 (SF-7) District land uses, addressed as 130 Chris Drive, and take any action necessary.

For the purpose of considering the effects of such a request, the Planning and Zoning Commission will hold a public hearing on <u>Tuesday, April 12, 2022 at 6:00 PM</u>, and the City Council will hold a public hearing on <u>Monday, April 18, 2022 at 6:00 PM</u>. These hearings will be held in the City Council Chambers at City Hall, 385 S. Goliad Street.

As an interested property owner, you are invited to attend these meetings. If you prefer to express your thoughts in writing please return the form to:

Angelica Gamez

Rockwall Planning and Zoning Dept. 385 S. Goliad Street Rockwall, TX 75087

You may also email your comments to the Planning Department at planning@rockwall.com. If you choose to email the Planning Department please include your name and address for identification purposes.

Your comments must be received by Monday, April 18, 2022 at 4:00 PM to ensure they are included in the information provided to the City Council.

Sincerely,

Ryan Miller, AICP

Director of Planning & Zoning

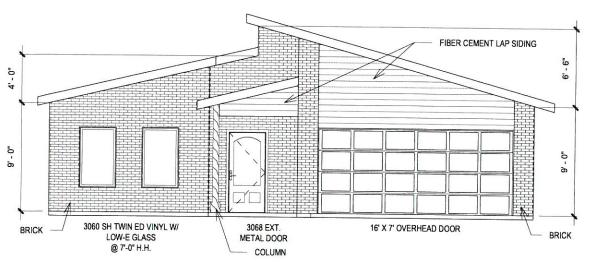


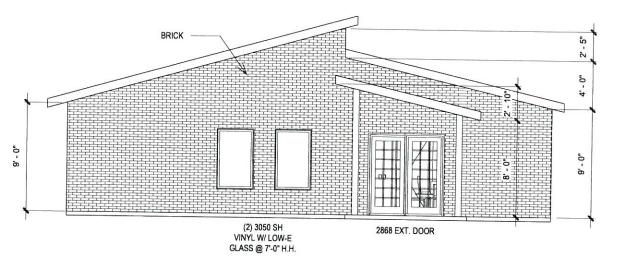


	MORE INFORMATION ON THIS CASE CAN BE FOUND AT: https://sites.google.com/site/rockwallplanning/development/development-cases
	PLEASE RETURN THE BELOW FORM
Case No.	Z2022-013: SUP for Residential Infill in an Established Subdivision at 130 Chris Drive
Please pla	ace a check mark on the appropriate line below:
☐ I am ir	favor of the request for the reasons listed below.
☐ I am o	pposed to the request for the reasons listed below.
Name:	
Address:	

Tex. Loc. Gov. Code, Sec. 211.006 (d) If a proposed change to a regulation or boundary is protested in accordance with this subsection, the proposed change must receive, in order to take effect, the affirmative vote of at least three-fourths of all members of the governing body. The protest must be written and signed by the owners of at least 20 percent of either: (1) the area of the lots or land covered by the proposed change; or (2) the area of the lots or land immediately adjoining the area covered by the proposed change and extending 200 feet from that area.

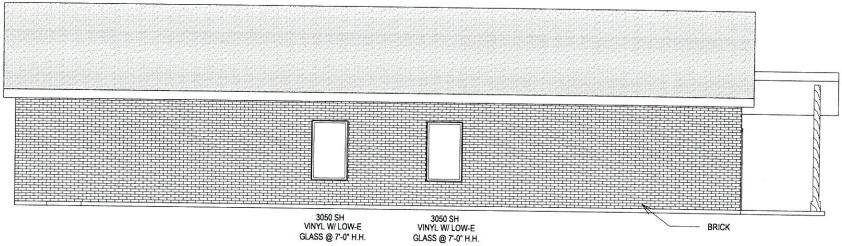
PLEASE SEE LOCATION MAP OF SUBJECT PROPERTY ON THE BACK OF THIS NOTICE



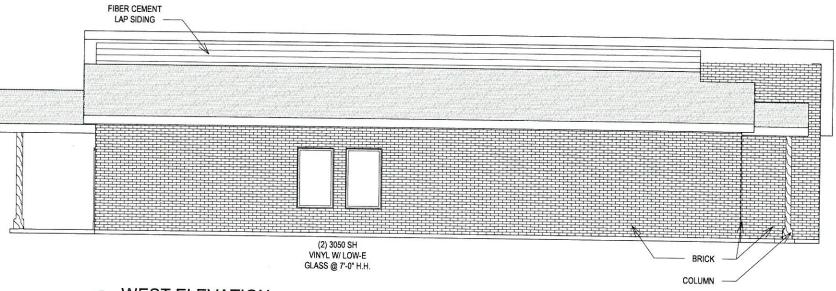


4 FRONT ELEVATION 1/8" = 1'-0"

3 REAR ELEVATION 1/8" = 1'-0"



2 EAST ELEVATION 1/8" = 1'-0"



1 WEST ELEVATION 1/8" = 1'-0"

130 CHRIS ST. ROCKWALL, TX

Daisy Limon 469.441.0924 2702 Briarbrook Ln. Garland, TX 75040 daisy.limon96@gmail.com daisylimon.com

DESIGNER: Daisy Limon

OWNER: CARES HOME BUILDERS, INC.

PROJECT NO

DATE

02/21/2022

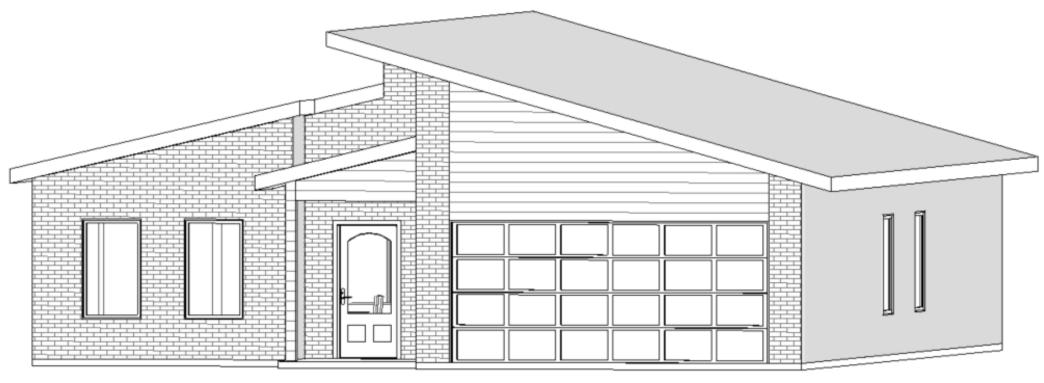
04.03

Elevations

A-104

limón

2907 ANDERSON ST. GREENVILLE, TX





130 CHRIS ST. ROCKWALL, TX

Daisy Limon 469.441.0924 2702 Briarbrook Ln. Garland, TX 75040 daisy.limon96@gmail.com daisylimon.com

DESIGNER: Daisy Limon

OWNER: CARES HOME BUILDERS, INC.

PROJECT NO

11100201110

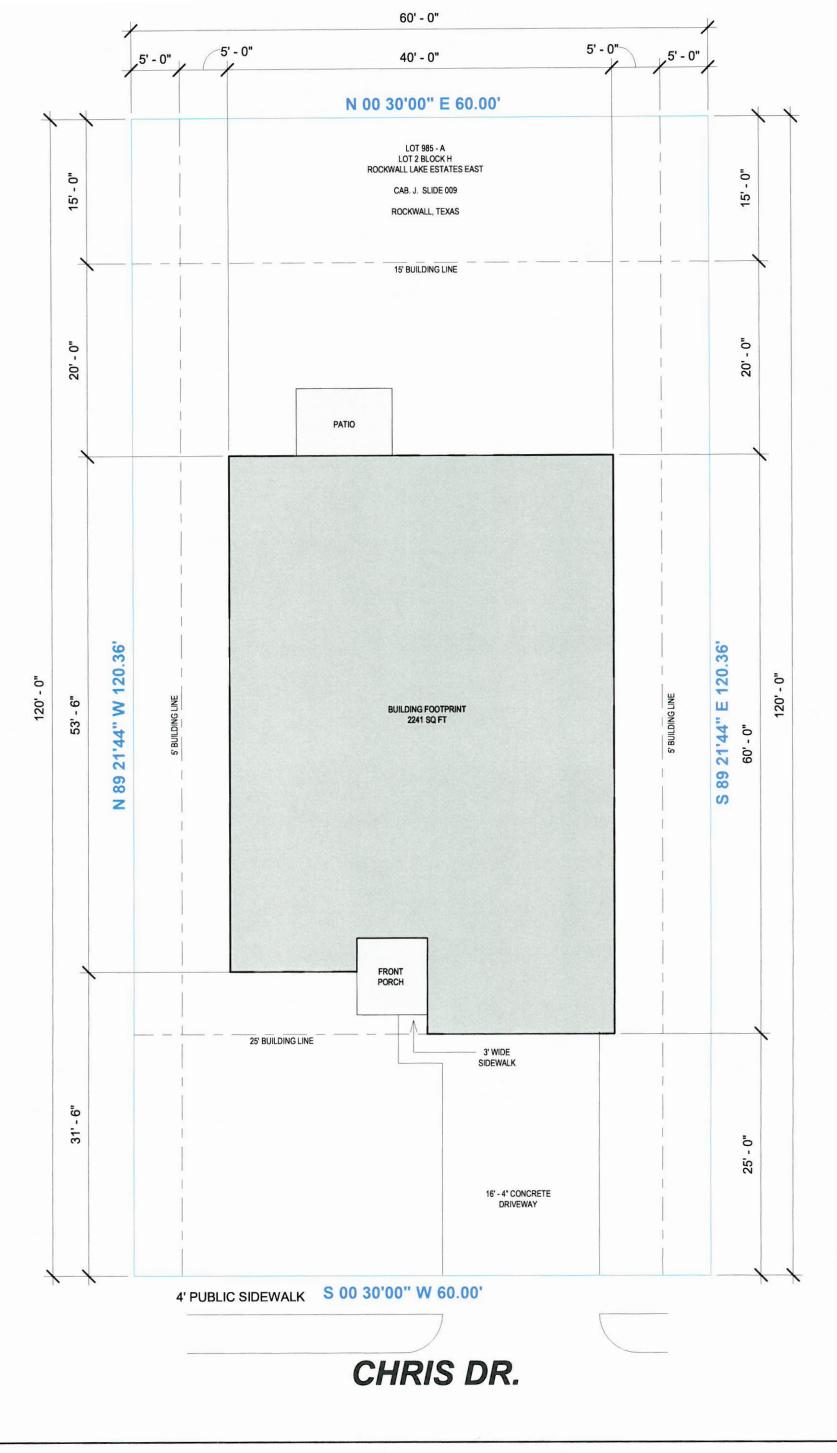
DATE

COVER

02/21/2022

04.03

A-001



A-003

PROJECT NO 04.03

DATE 02/21/2022

Site Plan

Daisy Limon
469.441.0924
2702 Birarbrook Ln. Garland, TX 75040
daisy limon96@gmail.com
daisylimon.com

DESIGNER:
Daisy Limon
OWNER:
CARES HOME BUILDERS, INC.

130 CHRIS ST. ROCKWALL, TX limón



HOUSING ANALYSIS FOR CASE NO. Z2022-013

PLANNING AND ZONING DEPARTMENT

385 S. GOLIAD STREET • ROCKWALL, TX 75087

PHONE: (972) 771-7745 • EMAIL: PLANNING@ROCKWALL.COM

ADJACENT HOUSING ATTRIBUTES

ADDRESS	HOUSING TYPE	YEAR BUILT	HOUSE SF	ACCESSORY BUILDING	EXTERIOR MATERIALS
124 Chris Drive	Single-Family Home	2019	1,484	N/A	Siding
112 Chris Drive	Vacant	N/A	N/A	N/A	N/A
115 Chris Drive	Modular Home	1985	2,128	144	Siding
125 Chris Drive	Modular Home	1978	1,192	400	Siding
135 Chris Drive	Single-Family Home	2017	2,153	N/A	Brick
147 Chris Drive	Modular Home	1979	1,064	1,000	Siding
150 Chris Drive	Modular Home	1985	980	80	Siding
140 Chris Drive	Modular Home	1985	1,064	N/A	Siding
157 Lynne Drive	Modular Home	1985	928	N/A	Siding
143 Lynne Drive	Modular Home	2019	1,872	N/A	Siding
131 Lynne Drive	Modular Home	1980	1,064	N/A	Siding
121 Lynne Drive	Vacant	N/A	N/A	N/A	N/A
AVERAGES:		1993	1,393	406	



HOUSING ANALYSIS FOR CASE NO. Z2022-013



124 CHRIS DRIVE



112 CHRIS DRIVE



HOUSING ANALYSIS FOR CASE NO. Z2022-013



115 CHRIS DRIVE



125 CHRIS DRIVE



HOUSING ANALYSIS FOR CASE NO. <u>Z2022-013</u>



135 CHRIS DRIVE



147 CHRIS DRIVE



HOUSING ANALYSIS FOR CASE NO. <u>Z2022-013</u>



150 CHRIS DRIVE



140 CHRIS DRIVE



HOUSING ANALYSIS FOR CASE NO. Z2022-013



157 LYNNE DRIVE



143 LYNNE DRIVE



HOUSING ANALYSIS FOR CASE NO. Z2022-013



131 LYNNE DRIVE



121 LYNNE DRIVE

ORDINANCE NO. 22-XX

SPECIFIC USE PERMIT NO. <u>S-2XX</u>

AN ORDINANCE OF THE CITY COUNCIL OF THE CITY OF ROCKWALL, TEXAS, AMENDING PLANNED DEVELOPMENT DISTRICT 75 (PD-75) [ORDINANCE NO. 16-01] AND THE UNIFIED DEVELOPMENT CODE (UDC) [ORDINANCE NO. 20-02] OF THE CITY OF ROCKWALL AS PREVIOUSLY AMENDED, SO AS TO GRANT A SPECIFIC USE PERMIT (SUP) FOR RESIDENTIAL INFILL IN AN ESTABLISHED SUBDIVISION TO ALLOW THE CONSTRUCTION OF A SINGLE-FAMILY HOME ON A 0.1650-ACRE PARCEL OF LAND, IDENTIFIED AS LOT 985A, ROCKWALL LAKE ESTATES #2 ADDITION, CITY OF ROCKWALL, ROCKWALL COUNTY, TEXAS; AND MORE SPECIFICALLY DESCRIBED AND DEPICTED IN **EXHIBIT 'A' OF THIS ORDINANCE: PROVIDING FOR SPECIAL** CONDITIONS: PROVIDING FOR A PENALTY OF FINE NOT TO **EXCEED THE SUM OF TWO THOUSAND DOLLARS (\$2,000.00)** FOR EACH OFFENSE; PROVIDING FOR A SEVERABILITY CLAUSE: PROVIDING FOR A REPEALER CLAUSE; PROVIDING FOR AN EFFECTIVE DATE.

WHEREAS, the City has received a request from Rodolfo Cardenas of CARES Home Builder, Inc. for the approval of a Specific Use Permit (SUP) for *Residential Infill in an Established Subdivision* to allow the construction of a single-family home on a 0.1650-acre parcel of land being described as Lot 985A, Rockwall Lake Estates #2 Addition, City of Rockwall, Rockwall County, Texas, zoned Planned Development District 75 (PD-75) for Single-Family 7 (SF-7) District land uses, addressed as 130 Chris Drive, and being more specifically described and depicted in *Exhibit 'A'* of this ordinance, which herein after shall be referred to as the *Subject Property* and incorporated by reference herein; and

WHEREAS, the Planning and Zoning Commission of the City of Rockwall and the governing body of the City of Rockwall, in compliance with the laws of the State of Texas and the ordinances of the City of Rockwall, have given the requisite notices by publication and otherwise, and have held public hearings and afforded a full and fair hearing to all property owners generally, and to all persons interested in and situated in the affected area and in the vicinity thereof, the governing body in the exercise of its legislative discretion has concluded that the Unified Development Code (UDC) [Ordinance No. 20-02] and Planned Development District 75 (PD-75) [Ordinance No. 16-01] of the City of Rockwall should be amended as follows:

NOW, THEREFORE, BE IT ORDAINED by the City Council of the City of Rockwall, Texas;

SECTION 1. That the Unified Development Code (UDC) [Ordinance No. 20-02] and Planned Development District 75 (PD-75) [Ordinance No. 16-01] of the City of Rockwall, as heretofore amended, be and the same is hereby amended so as to grant a Specific Use Permit (SUP) for Residential Infill in an Established Subdivision to allow the construction of a single-family home in an established subdivision in accordance with Article 04, Permissible Uses, the Unified Development Code (UDC) [Ordinance No. 20-02] on the Subject Property; and,

SECTION 2. That the Specific Use Permit (SUP) shall be subject to the requirements set forth in Subsection 03.01, *General Residential District Standards*, and Subsection 03.07, *Single-Family 7 (SF-7) District*, of Article 05, *District Development Standards*, of the Unified Development Code (UDC) [Ordinance No. 20-02] and to the requirements set forth in Planned Development District 75 (PD-75) [Ordinance No. 16-01] -- as heretofore amended and may be amended in the future - and with the following conditions:

2.1 OPERATIONAL CONDITIONS

The following conditions pertain to the construction of a single-family home on the *Subject Property* and conformance to these operational conditions are required:

- 1) The development of the *Subject Property* shall generally conform to the <u>Residential Plot Plan</u> as depicted in *Exhibit 'B'* of this ordinance.
- 2) The construction of a single-family home on the *Subject Property* shall generally conform to the *Building Elevations* depicted in *Exhibit 'C'* of this ordinance.
- Once construction of the single-family home has been completed, inspected, and accepted
 by the City of Rockwall, this Specific Use Permit (SUP) shall expire, and no further action by
 the property owner shall be required.

2.2 COMPLIANCE

Approval of this ordinance in accordance with Subsection 02.02, *Specific Use Permits (SUP)* of Article 11, *Development Applications and Review Procedures*, of the Unified Development Code (UDC) will require the *Subject Property* to comply with the following:

- 1) Upon obtaining a *Building Permit*, should the contractor operating under the guidelines of this ordinance fail to meet the minimum operational requirements set forth herein and outlined in the Unified Development Code (UDC), the City may (*after proper notice*) initiate proceedings to revoke the Specific Use Permit (SUP) in accordance with Subsection 02.02(F), *Revocation*, of Article 11, *Development Applications and Revision Procedures*, of the Unified Development Code (UDC) [*Ordinance No. 20-02*].
- **SECTION 3.** That the official zoning map of the City be corrected to reflect the changes in zoning described herein.
- **SECTION 4.** That all ordinances of the City of Rockwall in conflict with the provisions of this ordinance be, and the same are hereby repealed to the extent of that conflict.
- **SECTION 5.** Any person, firm, or corporation violating any of the provisions of this ordinance shall be deemed guilty of a misdemeanor and upon conviction shall be punished by a penalty of fine not to exceed the sum of *TWO THOUSAND DOLLARS* (\$2,000.00) for each offence and each and every day such offense shall continue shall be deemed to constitute a separate offense.
- **SECTION 6.** If any section or provision of this ordinance or the application of that section or provision to any person, firm, corporation, situation or circumstance is for any reason judged invalid, the adjudication shall not affect any other section or provision of this ordinance or the application of any other section or provision to any other person, firm, corporation, situation or circumstance, and the City Council declares that it would have adopted the valid portions and applications of the ordinance without the invalid parts and to this end the provisions of this ordinance shall remain in full

force and effect.

SECTION 7. That this ordinance shall take effect immediately from and after its passage.

PASSED AND APPROVED BY THE CITY COUNCIL OF THE CITY OF ROCKWALL, TEXAS, THIS THE 2nd DAY OF MAY, 2022.

	Kevin Fowler, <i>Mayor</i>
ATTEST:	
Kristy Teague, City Secretary	
APPROVED AS TO FORM:	
Frank J. Garza, City Attorney	

1st Reading: *April 18, 2022*

2nd Reading: May 2, 2022

Exhibit 'A' Location Map and Survey

<u>Address:</u> 130 Chris Drive <u>Legal Description:</u> Lot 985A, Rockwall Lake Estates #2 Addition

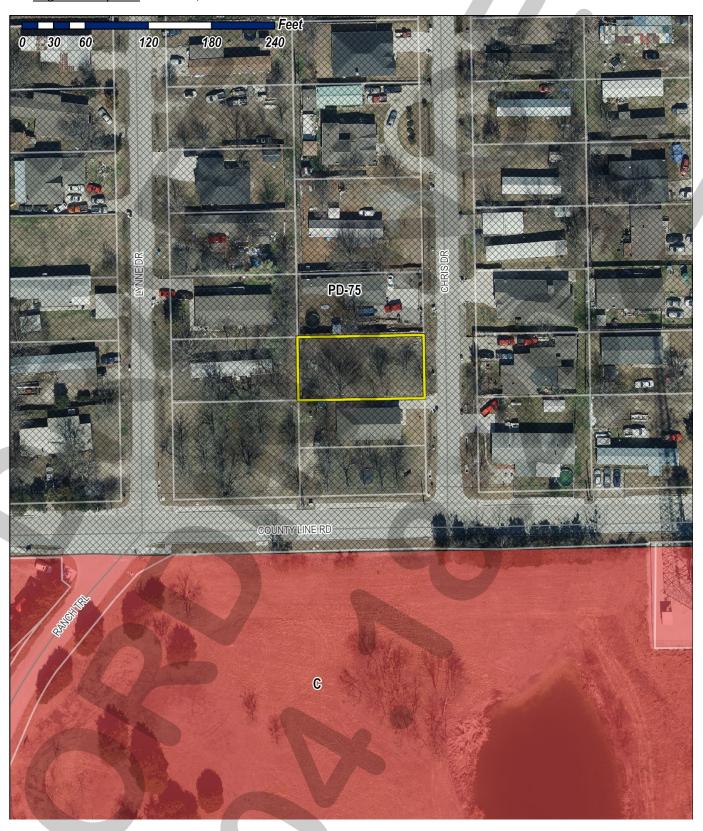


Exhibit 'B':
Residential Plot Plan


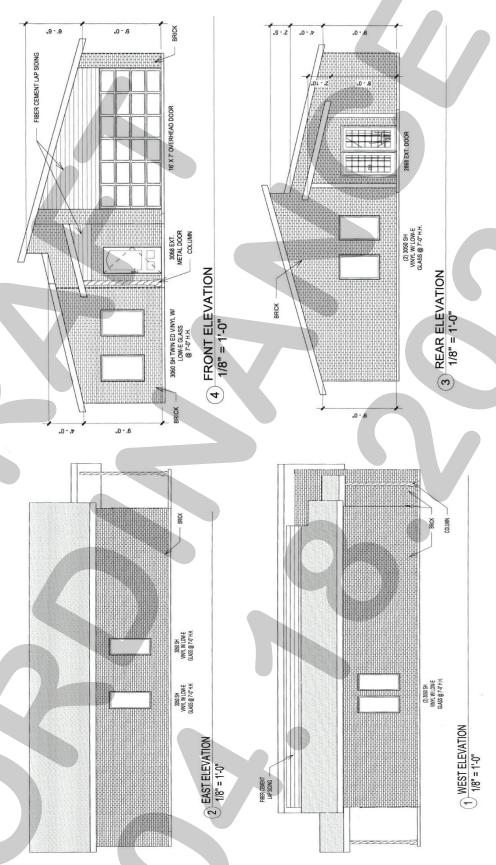


Exhibit 'C':
Building Elevations



Z2022-013: SUP for 130 Chris Drive Ordinance No. 22-XX; SUP # S-2XX

Page | 6

City of Rockwall, Texas



MEMORANDUM

TO: Mary Smith, City Manager

CC: Honorable Mayor and City Council

FROM: Ryan Miller, Director of Planning and Zoning

DATE: April 18, 2022

Z2022-014; ZONING CHANGE FROM AN AGRICULTURAL (AG) DISTRICT

SUBJECT: TO A PLANNED DEVELOPMENT FOR LIMITED NEIGHBORHOOD

SERVICES (NS) DISTRICT LAND USES

Attachments

Case Memo

Development Application

Location Map

HOA Notification Map

Neighborhood Notification Email

Property Owner Notification Map

Property Owner Notification List

Public Notice

Property Owner Notifications

South Central Residential District

Zoning Exhibit

Draft Ordinance

Summary/Background Information

Hold a public hearing to discuss and consider a request by Robert Howman of Glenn Engineering Corp. on behalf of William Salee of the Rockwall Independent School District (RISD) for the approval of an ordinance for a *Zoning Change* from an Agricultural (AG) District to Planned Development District for limited Neighborhood Services (NS) District land uses for a 173.00-acre tract of land identified as Tract 7-1 of the W. H. Baird Survey, Abstract No. 25 and Lot 1, Block A, Rockwall CCA Addition, City of Rockwall, Rockwall County, Texas, zoned Agricultural (AG) District, situated within the SH-205 By-Pass Overlay (SH-205 BY-OV) District, addressed as 2301 John King Boulevard, and take any action necessary (1st Reading).

Action Needed

The City Council is being asked to approve, approve with conditions or deny the requested Zoning Change.



PHONE: (972) 771-7745 • EMAIL: PLANNING@ROCKWALL.COM

TO: Mayor and City Council

DATE: April 18, 2022

APPLICANT: Robert Howman; Glenn Engineering Corp

CASE NUMBER: Z2022-014; Zoning Change Agricultural (AG) District to a Planned Development (PD) with

Neighborhood Services (NS) District

SUMMARY

Hold a public hearing to discuss and consider a request by Robert Howman of Glenn Engineering Corp. on behalf of William Salee of the Rockwall Independent School District (RISD) for the approval of a <u>Zoning Change</u> from an Agricultural (AG) District to a Planned Development (PD) District for Neighborhood Services (NS) District land uses on a 173.00-acre tract of land identified as Tract 7-1 of the W. H. Baird Survey, Abstract No. 25 and Lot 1, Block A, Rockwall CCA Addition, City of Rockwall, Rockwall County, Texas, zoned Agricultural (AG) District, situated within the SH-205 By-Pass Overlay (SH-205 BY-OV) District, addressed as 2301 John King Boulevard, and take any action necessary

BACKGROUND

On June 15, 1998, the subject property was annexed by the City Council through *Ordinance No. 98-20* [Case No. A1998-002]. On December 5, 2016, the City Council approved a Specific Use Permit (SUP) [Case No. Z2016-035] for the purpose of allowing a *Public School* in an Agricultural (AG) District on the subject property. On December 13, 2016, the Planning and Zoning Commission approved a site plan [Case No. SP2016-029] -- and recommended approval of all associated variances -- allowing the construction of a two (2) story, 150,848 SF public school [i.e. College and Career Academy (CCA)]. On December 19, 2016, the City Council approved all requested variances to the SH-205 By-Pass Overlay (SH-205 BY OV) District regarding primary and secondary building material requirements. On April 3, 2017, the City Council approved a final plat [Case No. P2017-013] for the Rockwall CCA Addition. On December 29, 2020, the Planning and Zoning Commission approved a variance request for an Accessory Building [Case No. MIS2020-018] on the Rockwall CCA's property.

PURPOSE

On March 18, 2022, the applicant -- Robert Howman of Glenn Engineering Corp. -- submitted an application requesting to change the zoning of the subject property from an Agricultural (AG) District to a Planned Development District for limited Neighborhood Services (NS) District land uses and development standards. Specifically, the land uses and development standards were limited to only allow facilities for the Rockwall Independent School District (RISD).

ADJACENT LAND USES AND ACCESS

The subject property is located at 2301 John King Boulevard. The land uses adjacent to the subject property are as follows:

North: Directly north of the subject property is Phase 4 of the Lofland Farms Subdivision, which consists of 74-lots on 22.17-acres. North of this subdivision is Dorris A. Jones Elementary School followed by an 11.78-acre tract of vacant land. These properties are zoned Planned Development District 45 (PD-45) for General Retail (GR) District, Single-Family 8.4 (SF-8.4) District, and Single-Family 10 (SF-10) District land uses. Beyond this is SH-276, which is identified as a TXDOT6D (i.e. Texas Department of Transportation, six [6] lane, divided roadway) on the City's Master Thoroughfare Plan contained in the OURHometown Vision 2040 Comprehensive Plan.

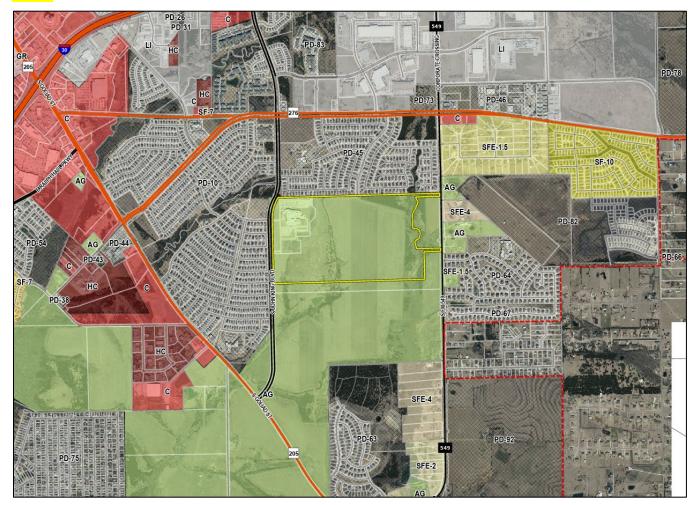
South: Directly south of the subject property are two (2) vacant tracts of land (i.e. Tract 7 of the W. H. Baird Survey, Abstract No. 25 [28.4540-acres] and Tract 3 of the A. Johnson Survey, Abstract No. 123 [265.0825-acres]) zoned

Agricultural (AG) District. Beyond this is SH-205, which is identified as a P6D (*i.e. principal arterial, six [6] lane, divided roadway*) on the City's Master Thoroughfare Plan contained in the OURHometown Vision 2040 Comprehensive Plan.

<u>East</u>: Directly east of the subject property is a 17.29-acre tract of vacant land (*i.e.* Tract 7-2 of the W. H. Baird Survey, Abstract No. 25) zoned Agricultural (AG) District. East of this is S FM-549, which is identified as a TXDOT4D (*i.e.* Texas Department of Transportation, four [4] lane, divided roadway) on the City's Master Thoroughfare Plan contained in the OURHometown Vision 2040 Comprehensive Plan.

<u>West</u>: Directly west of the subject property is S. John King Boulevard, which is identified as a P6D (*i.e. principal arterial, six [6] lane, divided roadway*) on the City's Master Thoroughfare Plan contained in the OURHometown Vision 2040 Comprehensive Plan. Beyond this is Hickory Ridge Park and Phase 4 of the Hickory Ridge Subdivision, which consists of 245 lots on 92.62-acres. These properties are zoned Planned Development District 10 (PD-10) for Single Family 10 (SF-10) District land uses.

MAP 1: LOCATION MAP
YELLOW: SUBJECT PROPERTY



CONFORMANCE TO CITY'S CODES

According to Subsection 04.03, of Article 05, *District Development Standards*, of the Unified Development Code (UDC), "(t)he Neighborhood Services (NS) District is a zoning district intended to provide limited retail land uses near neighborhoods for the purpose of supplying the day-to-day retail and personal service needs of residents." This section goes on to state that "(t)he Neighborhood Services (NS) District is typically located at limited corner locations on arterials in existing developments, and is intended to serve small service areas. Since these sites are typically... surrounded by residential development they can appear to be spot zones; however, the Comprehensive Plan acknowledges the need to create neighborhood units, which

involve the need for limited retail and service uses in close proximity to neighborhoods. The Neighborhood Services (NS) District should not contain uses that create excessive amounts of traffic, noise, litter or that would not be conducive to residential adjacency. Due to the residential adjacency of this zoning district, increased landscaping and buffering requirements are necessary." In this case, the Neighborhood Services (NS) District is the base zoning district for the Planned Development District; however, the land uses will be limited to only allowing a: [1] Public or Private Primary School, [2] Public or Private Secondary School, [3] Public Park or Playground, and/or [4] Track or Stadium. In addition, the Temporary Education Building for a Public or Private School and Accessory Building or Storage land uses will be allowed through a Specific Use Permit (SUP). The purpose of selecting the Neighborhood Services (NS) District as the base zoning was because it is the lowest intensity non-residential zoning district, but as stated previously staff has further restricted this district. A summary of the proposed density and dimensional requirements is as follows:

Table 1: Density and Dimensional Requirements

Minimum Lot Width	100'
Minimum Lot Depth	200'
Minimum Lot Area	1-Acre or 43,560 SF
Minimum Front Yard Setback (1) & (2)	30'
Minimum Side Yard Setback	10'
Minimum Rear or Side Yard Setback (Adjacent to a Street)	30'
Minimum Rear Yard Setback (3)	10'
Minimum Distance Between Buildings (4)	15'
Maximum Building Height (5)	40'
Maximum Lot Coverage	40%
Minimum Required Landscaping	30%

General Notes:

- 1: No more than one (1) full row of parking (i.e. two [2] rows of parking with a drive aisle) shall be allowed between the primary building façade and the right-of-way of FM-1141 and Quail Run Road.
- 2: The location of the Front Yard Building Setback as measured from the front property line.
- 3: The location of the *Rear Yard Building Setback* as measured from the rear property line.
- 4: Zero (0) feet with a fire rated wall.
- 5: Building height may be increased up to 60-feet if approved through a Specific Use Permit (SUP) by the Planning and Zoning Commission and City Council.

If this zoning change is approved and when the subject property is developed, the development will be required to conform to provide three (3) tiered screening adjacent to all residential properties and conform to all the requirements of the Unified Development Code (UDC), the International Building Code (IBC), the Rockwall Municipal Code of Ordinances, and any other applicable local, state or federal requirements.

CONFORMANCE WITH OURHOMETOWN VISION 2040 COMPREHENSIVE PLAN

According to the Land Use Plan contained in the OURHometown Vision 2040 Comprehensive Plan, the subject property is situated within South Central Residential District and is designated for Quasi-Public land uses. In addition, the District Map shows that the subject property is an ideal place for a Trail Plan Rest Stop/Trailblazer Pylon for John King Boulevard in accordance with the John King Boulevard Corridor Plan (see Subsection 02.02 of Appendix 'B', Corridor Plans, of the OURHometown Vision 2040 Comprehensive Plan). The Land Use Designations section of the plan state that, "(t)he Quasi-Public land use is for land uses that are operated by a private non-profit educational, religious, recreational, charitable, or medical institution having the purpose primarily of serving the general public." For the Planning and Zoning Commission and City Council's review, staff has included excerpts from the Comprehensive Plan showing the Land Use Plan and District Strategies for the South Central Residential District. In this case, the applicant's request would be better classified under the Public land use designation. According to the Comprehensive Plan "(t)he Public land use designation includes uses that are operated exclusively by a public body that serve the public's health, safety or general welfare." Staff should point out that while the Rockwall Independent School District (RISD) generally conforms with the Quasi-Public land use examples and the two land uses (Public and Quasi-Public) are very similar in nature, the Public land use designation is intended for public agencies. Based on this, the proposed zoning change will require the City Council to amend the Future Land Use Map from a Quasi-Public land use designation to a Public land use. This has been added to the Conditions of Approval for this case.

INFRASTRUCTURE

Based on the proposed request, the following infrastructure is required to be constructed to provide adequate public services for any development of the subject property:

- (1) <u>Roadways</u>. At the time of development, the developer shall verify the right-of-way width of John King Boulevard to ensure there is 110-feet of right-of-way. The applicant is also responsible for constructing an extension of Stableglen Drive through the subject property. This roadway is classified as a <u>Minor Collector</u> and will require a minimum of 60-feet of right-of-way with a 41-foot <u>back-of-curb</u> to <u>back-of-curb</u> concrete street. A five (5) foot sidewalk will be required to be constructed along both sides of the roadway. A ten (10) foot sidewalk along John King Boulevard is required to be extended from the existing <u>College and Career Academy</u> to the southern property line of the subject property.
- (2) <u>Water</u>. A 12-inch water line will need to be constructed in the right-of-way of Stableglen Drive from the northern property line to the southern property line. A 12-inch water is required to be extended from the *College and Career Academy* to the southern property line of the subject property. In addition, an infrastructure study will need to be performed in order to determine what additional water infrastructure is need to be looped or extended through the site.
- (3) <u>Wastewater</u>. An infrastructure study will need to be performed in order to determine the necessary improvements to the existing system needed to adequately serve the proposed development. The applicant may be required to pay existing pro-rata agreements if necessary.
- (4) <u>Drainage</u>. The applicant shall be required to perform a flood/detention study to delineate the fully developed 100-year localized floodplain for all ponds, creeks or streams, and draws on the subject property as well as provide detention of any proposed development.

STAFF ANALYSIS

The proposed zoning change is in conformance with the Planned Development District standards and with the underlying zoning of Neighborhood Services (NS) District as defined by the Unified Development Code (UDC). In addition, the change appears to conform to the policies and guidelines of the OURHometown Vision 2040 Comprehensive Plan; however, zoning is a discretionary decision for the City Council pending a recommendation from the Planning and Zoning Commission.

NOTIFICATIONS

On March 25, 2022, staff mailed 273 notices to property owners and occupants within 500-feet of the subject property. Staff also notified the Hickory Ridge, Hickory Ridge East, Lofland Farms, and Fontanna Ranch Homeowner's Associations (HOAs), which were the only Homeowner's Associations (HOAs) or Neighborhood Organizations within 1,500-feet of the subject property participating in the Neighborhood Notification Program. Additionally, staff posted a sign on the subject property, and advertised the public hearings in the Rockwall Herald Banner as required by the Unified Development Code (UDC). At the time this report was drafted, staff had received two (2) property owner notifications from two (2) property owners within the 500-foot notification area in favor of the applicant's request and one (1) property owner notification from one (1) property owner within the 500-foot notification area in opposition to the applicant's request.

CONDITIONS OF APPROVAL

If the City Council chooses to approve the applicant's request to rezone the subject property from an Agricultural (AG) District to a Panned Development (PD) District for Neighborhood Services (NS) District land uses, then staff would propose the following conditions of approval:

(1) All staff comments provided by the Planning, Engineering and Fire Department must be addressed prior to the submittal of engineering plans;

- (2) By approving this zoning change, the City Council will effectively be approving changes to the Comprehensive Plan and Future Land Use Map. Specifically, this will change the designation of the subject property from a *Quasi-Public* designation to a *Public* designation; and,
- (3) The applicant shall be responsible for maintaining compliance with the Planned Development District ordinance; and
- (4) Any construction resulting from the approval of this <u>Zoning Change</u> shall conform to the requirements set forth by the Unified Development Code (UDC), the International Building Code (IBC), the Rockwall Municipal Code of Ordinances, city adopted engineering and fire codes and with all other applicable regulatory requirements administered and/or enforced by the state and federal government.

PLANNING AND ZONING COMMISSION

On April 12, 2022, the Planning and Zoning Commission approved a motion to recommend approval of the <u>Zoning Change</u> by a vote of 6-0, with Commissioner Conway absent.



NOTARY PUBLIC IN AND FOR THE STATE OF TEXAS

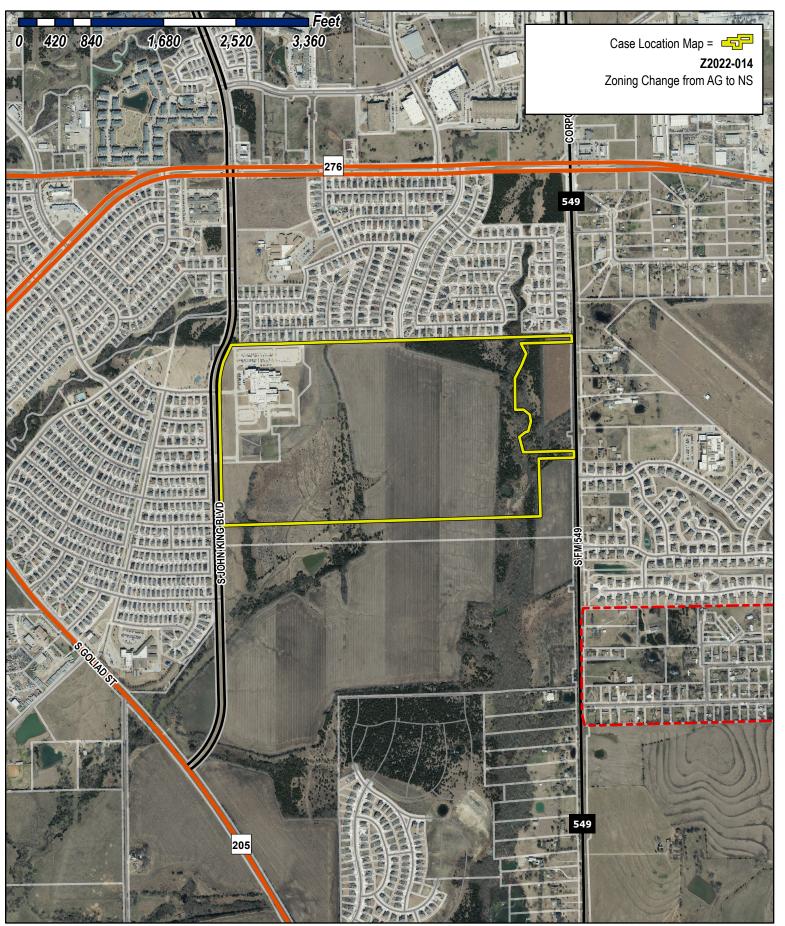
DEVELOPMENT APPLICATION

City of Rockwall Planning and Zoning Department 385 S. Goliad Street Rockwall, Texas 75087

PLANNING & ZONING CASE NO.
<u>NOTE:</u> THE APPLICATION IS NOT CONSIDERED ACCEPTED BY THE CITY UNTIL THE PLANNING DIRECTOR AND CITY ENGINEER HAVE SIGNED BELOW.
DIRECTOR OF PLANNING:
CITY ENGINEER:

PLEASE CHECK THE APPROPRIATE BOX BELOW TO INDICATE THE TYPE OF DEVELOPMENT REQUEST [SELECT ONLY ONE BOX]: PLATTING APPLICATION FEES: **ZONING APPLICATION FEES:** ☐ MASTER PLAT (\$100.00 + \$15.00 ACRE) 1 ☑ ZONING CHANGE (\$200.00 + \$15.00 ACRE) 1 ☐ PRELIMINARY PLAT (\$200.00 + \$15.00 ACRE)¹ ☐ SPECIFIC USE PERMIT (\$200.00 + \$15.00 ACRE) 1 & 2 ☐ FINAL PLAT (\$300.00 + \$20.00 ACRE) 1 ☐ PD DEVELOPMENT PLANS (\$200.00 + \$15.00 ACRE) 1 ☐ REPLAT (\$300.00 + \$20.00 ACRE) 1 OTHER APPLICATION FEES: ☐ AMENDING OR MINOR PLAT (\$150.00) ☐ TREE REMOVAL (\$75.00) ☐ PLAT REINSTATEMENT REQUEST (\$100.00) ☐ VARIANCE REQUEST/SPECIAL EXCEPTIONS (\$100.00) 2 SITE PLAN APPLICATION FEES: 1: IN DETERMINING THE FEE, PLEASE USE THE EXACT ACREAGE WHEN MULTIPLYING BY THE PER ACRE AMOUNT. FOR REQUESTS ON LESS THAN ONE ACRE, ROUND UP TO ONE (1) ACRE. 2: A \$1,000.00 FEE WILL BE ADDED TO THE APPLICATION FEE FOR ANY REQUEST THAT ☐ SITE PLAN (\$250.00 + \$20.00 ACRE) 1 ☐ AMENDED SITE PLAN/ELEVATIONS/LANDSCAPING PLAN (\$100.00) INVOLVES CONSTRUCTION WITHOUT OR NOT IN COMPLIANCE TO AN APPROVED BUILDING PROPERTY INFORMATION [PLEASE PRINT] **ADDRESS** 2301 S. John King, Rockwall, TX **SUBDIVISION** Rockwall Heath High School 9th Grade Center LOT **BLOCK** Α GENERAL LOCATION Rockwall 9th Grade Center - South site - at the Gene Burton Academy ZONING, SITE PLAN AND PLATTING INFORMATION (PLEASE PRINT) **CURRENT ZONING** AG **CURRENT USE PUBLIC SCHOOL** PUBLIC SCHOOL PROPOSED ZONING NEIGHBORHOOD SERVICES PROPOSED USE 27.446 **ACREAGE** LOTS [CURRENT] LOTS [PROPOSED] 1 SITE PLANS AND PLATS: BY CHECKING THIS BOX YOU ACKNOWLEDGE THAT DUE TO THE PASSAGE OF HB3167 THE CITY NO LONGER HAS FLEXIBILITY WITH REGARD TO ITS APPROVAL PROCESS, AND FAILURE TO ADDRESS ANY OF STAFF'S COMMENTS BY THE DATE PROVIDED ON THE DEVELOPMENT CALENDAR WILL RESULT IN THE DENIAL OF YOUR CASE. OWNER/APPLICANT/AGENT INFORMATION [PLEASE PRINT/CHECK THE PRIMARY CONTACT/ORIGINAL SIGNATURES ARE REQUIRED] ☐ OWNER ☐ APPLICANT Glenn Engineering Corp. Rockwall Independent School District **CONTACT PERSON** CONTACT PERSON William Salee - Executive Director of Operations Robert Howman **ADDRESS** 1191 T.L. Townsend Drive **ADDRESS** 4500 Fuller Drive Suite 220 CITY, STATE & ZIP CITY, STATE & ZIP Irving, Texas 75038 Rockwall, Texas 75087 **PHONE PHONE** 972-989-2174 cell 469-698-7031 E-MAIL E-MAIL will.salee@rockwallisd.org rahowman@glennengineering.com NOTARY VERIFICATION [REQUIRED] BEFORE ME. THE UNDERSIGNED AUTHORITY. ON THIS DAY PERSONALLY APPEARED [OWNER] THE UNDERSIGNED, WHO STATED THE INFORMATION ON THIS APPLICATION TO BE TRUE AND CERTIFIED THE FOLLOWING: "I HEREBY CERTIFY THAT I AM THE OWNER FOR THE PURPOSE OF THIS APPLICATION; ALL INFORMATION SUBMITTED HEREIN IS TRUE AND CORRECT; AND THE APPLICATION FEE OF , TO COVER THE COST OF THIS APPLICATION, HAS BEEN PAID TO THE CITY OF ROCKWALL ON THIS THE BY SIGNING THIS APPLICATION, I AGREE THAT THE CITY OF ROCKWALL (I.E. "CITY") IS AUTHORIZED AND PERMITTED TO PROVIDE INFORMATION CONTAINED WITHIN THIS APPLICATION TO THE PUBLIC. THE CITY IS ALSO AUTHORIZED AND PERMITTED TO REPRODUCE ANY COPYRIGHTED INFORMATION SUBMITTED IN CONJUNCTION WITH THIS APPLICATION, IF SUCH REPRODUCTION IS ASSOCIATED OR IN RESPONSE TO A REQUEST FOR PUBLIC INFORMATION." GIVEN UNDER MY HAND AND SEAL OF OFFICE ON THIS THE ___ DAY OF OWNER'S SIGNATURE

MY COMMISSION EXPIRES





City of Rockwall

Planning & Zoning Department 385 S. Goliad Street Rockwall, Texas 75032 (P): (972) 771-7745 (W): www.rockwall.com The City of Rockwall GIS maps are continually under development and therefore subject to change without notice. While we endeavor to provide timely and accurate information, we make no guarantees. The City of Rockwall makes no warranty, express or implied, including warranties of merchantability and fitness for a particular purpose. Use of the information is the sole responsibility of the user.

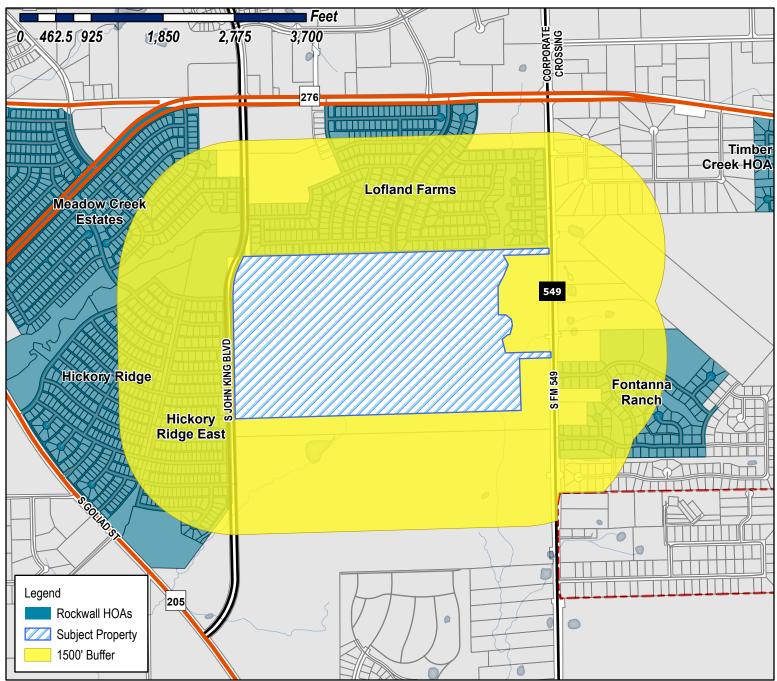




City of Rockwall

Planning & Zoning Department 385 S. Goliad Street Rockwall, Texas 75087 (P): (972) 771-7745 (W): www.rockwall.com The City of Rockwall GIS maps are continually under development and therefore subject to change without notice. While we endeavor to provide timely and accurate information, we make no guarantees. The City of Rockwall makes no warranty, express or implied, including warranties of merchantability and fitness for a particular purpose. Use of the information is the sole responsibility of the user.





Case Number: Z2022-014

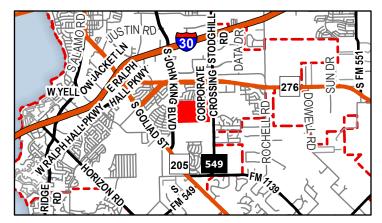
Case Name: Zoning Change from AG to NS

Case Type: Zoning

Zoning: Agricultural (AG) District **Case Address:** 2301 S. John King Blvd.

Date Saved: 3/18/2022

For Questions on this Case Call (972) 771-7745



From: <u>Gamez, Angelica</u>

Cc: Miller, Ryan; Lee, Henry; Ross, Bethany

Subject: Neighborhood Notification Program [Z2022-014]

 Date:
 Friday, March 25, 2022 9:02:48 AM

 Attachments:
 Public Notice (03.23.2022).pdf HOA Map Z2022-014.pdf

HOA/Neighborhood Association Representative:

Per your participation in the <u>Neighborhood Notification Program</u>, you are receiving this notice to inform your organization that a zoning case has been filed with the City of Rockwall that is located within 1,500-feet of the boundaries of your neighborhood. As the contact listed for your organization, you are encouraged to share this information with the residents of your subdivision. Please find the attached map detailing the property requesting to be rezoned in relation to your subdivision boundaries. Additionally, below is the summary of the zoning case that will be published in the Rockwall Herald Banner on <u>March 25, 2022</u>. The Planning and Zoning Commission will hold a public hearing on <u>Tuesday</u>, <u>April 12, 2022 at 6:00 PM</u>, and the City Council will hold a public hearing on <u>Monday</u>, <u>April 18, 2022 at 6:00 PM</u>. Both hearings will take place at 6:00 PM at City Hall, 385 S. Goliad, Rockwall, TX 75087.

All interested parties are encouraged to submit public comments via email to Planning@rockwall.com at least 30 minutes in advance of the meeting. Please include your name, address, and the case number your comments are referring to. These comments will be read into the record during each of the public hearings. Additional information on all current development cases can be found on the City's website:

https://sites.google.com/site/rockwallplanning/development/development-cases.

Z2022-014: Zoning Change from AG to NS

Hold a public hearing to discuss and consider a request by Robert Howman of Glenn Engineering Corp. on behalf of William Salee of the Rockwall Independent School District (RISD) for the approval of a Zoning Change from an Agricultural (AG) District to Neighborhood Services (NS) District for a 173.00-acre tract of land identified as Tract 7-1 of the W. H. Baird Survey, Abstract No. 25 and Lot 1, Block A, Rockwall CCA Addition, City of Rockwall, Rockwall County, Texas, zoned Agricultural (AG) District, situated within the SH-205 By-Pass Overlay (SH-205 BY-OV) District, addressed as 2301 John King Boulevard, and take any action necessary.

Thank you,

Angelica Gamez

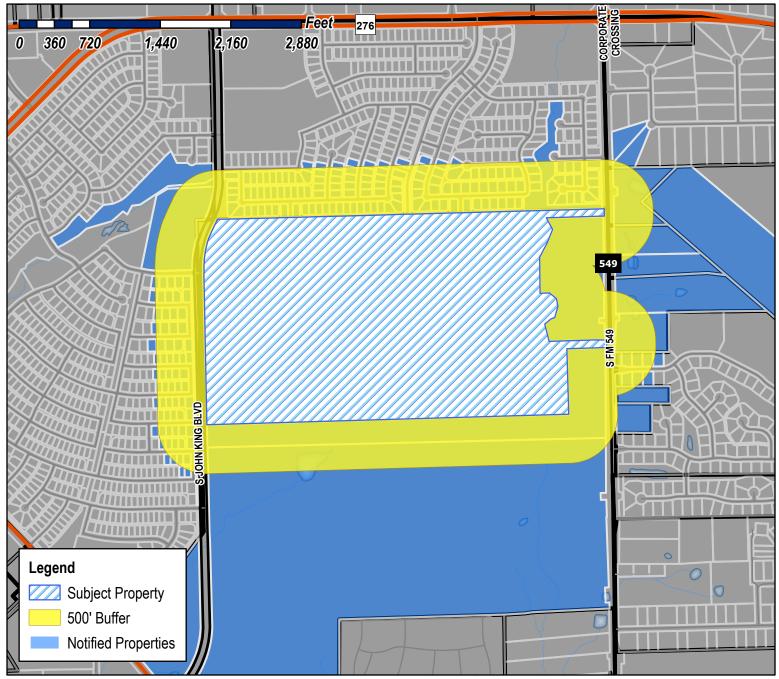
Planning & Zoning Coordinator City of Rockwall 972.771.7745 Office 972.772.6438 Direct http://www.rockwall.com/planning/



City of Rockwall

Planning & Zoning Department 385 S. Goliad Street Rockwall, Texas 75087 (P): (972) 771-7745 (W): www.rockwall.com The City of Rockwall GIS maps are continually under development and therefore subject to change without notice. While we endeavor to provide timely and accurate information, we make no guarantees. The City of Rockwall makes no warranty, express or implied, including warranties of merchantability and fitness for a particular purpose. Use of the information is the sole responsibility of the user.





Case Number: Z2022-014

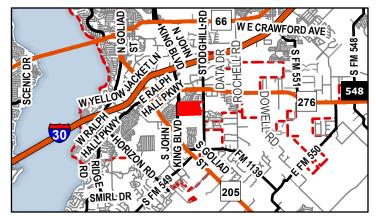
Case Name: Zoning Change from AG to NS

Case Type: Zoning

Zoning: Agricultural (AG) District **Case Address:** 2301 S. John King Blvd.

Date Saved: 3/18/2022

For Questions on this Case Call (972) 771-7745



LOFLAND N L EST 1 CARMARTHEN CT DALLAS, TX 75225 CALLIER LOGAN AND JENNA 104 RUSH CREEK DRIVE HEATH, TX 76058 BLOOMFIELD HOMES LP 1050 E. STATE HWY 114 EAST SUITE 210 SOUTHLAKE, TX 76092

ROCKWALL INDEPENDENT SCHOOL DISTRICT 1050 WILLIAMS ST ROCKWALL, TX 75087 HPA TEXAS SUB 2016-2 LLC 120 S RIVERSIDE PLZ STE 2000 CHICAGO, IL 60606 RIVAS DANIEL A & KRISTIN N 1205 KATELYN COURT IRVING, TX 75060

HOLMES NILES & LINDA 122 JAMES DR ROCKWALL, TX 75032 ZILLOW HOMES PROPERTY TRUST 1301 SECOND AVE FL 31 SEATTLE, WA 75032 LAU VIVIAN SO FAN AND RUSSELL THETU LY 131 W SANTA ANITA TERRACE ARCADIA, CA 91007

KIM SU IL AND CHUN JA 1311 SALINAS DR ROCKWALL, TX 75087 GERLACH CHRISS & RON FAMILY TRUST 13435 ROANE CIR NORTH TUSTIN, CA 92705 NEXT GENERATION BLESSINGS LLC 135 SOAPBERRY DRIVE KYLE, TX 78640

3050 DOUBLE OAK LLC 1503 VIA TOSCANA LANE ROCKWALL, TX 75032 TOUOBOUN CHRISTOPHER 1648 TROW BRIDGE ROCKWALL, TX 75032 ROCK RANDALL L 1704 ASBURY DR WYLIE, TX 75098

BASWELL KEVIN T & SUZANN J 1715 S FM 549 ROCKWALL, TX 75032 2019-1 IH BORROWER LP 1717 MAIN ST SUITE 2000 DALLAS, TX 75201 CSH PROPERTY ONE LLC 1717 MAIN STREET SUITE 2000 DALLAS, TX 75201

LOFLAND FARMS OWNERS ASSOC. C/O SPECTRUM ASSOCIATION MANAGEMENT 17319 SAN PEDRO SUITE 318 SAN ANTONIO, TX 78232

WALKER JANICE L 1777 FM 549 ROCKWALL, TX 75032 RODRIGUEZ FAMILY TRUST
JOSE DAVID & CYNTHIA MARIA RODRIGUEZ
TRUSTEES
1791 S FM 549
ROCKWALL, TX 75032

HICKORY RIDGE EAST HOMEOWNERS ASSOC 1800 PRESTON PARK BLVD STE 101 PLANO, TX 75093 TERMINI EUGENE D & BONNIE 1851 S FM 549 ROCKWALL, TX 75032 DICHARD CHRIS E 1903 FM 549 ROCKWALL, TX 75032

ESTATE OF JEROME WENDELL INGRAM C/O JAMES KENDELL INGRAM 1925FM549 ROCKWALL, TX 75087 ESTATE OF JEROME WENDELL INGRAM C/O JAMES KENDELL INGRAM 1957 S FM 549 ROCKWALL, TX 75032

DRAKE PETER CHARLES 1982 STERLING COURT ROCKWALL, TX 75032

PEREZ LILIANA AND JOSE GERARDO VIERA SANCHEZ 2006 HIDDEN TRAIL DRIVE LEWISVILLE, TX 75067

ERICKSON KRISTIN 211 FIELDCREST DRIVE ROCKWALL, TX 75032 GAINOUS LESLIE III AND ERICA ESCOBAR 2110 NEW HOLLAND DRIVE ROCKWALL, TX 75032

SPROUL DILLON & SARAH	LEVERETT STEVEN GLENN	FALETTO DAVID S & NORMA G
2120 GARRISON DRIVE	2120 GLEANDER DR	2120 HARVESTER DRIVE
ROCKWALL, TX 75032	ROCKWALL, TX 75032	ROCKWALL, TX 75032
GODWIN JULIE AND BOBBY	FARNHAM DAVID WILLIAM	AGUILERA JOSE AND ALMA
2120 NEW HOLLAND DR	2121 HARVESTER DR	2130 DANBURY DRIVE
ROCKWALL, TX 75087	ROCKWALL, TX 75087	ROCKWALL, TX 75032
DOWNUM CHRIS D & JULIE W	KRAUSE SAMANTHA	CAVETT DEBRA
2130 GLEANER DR	2130 HARVESTER DR	2130 NEW HOLLAND DR
ROCKWALL, TX 75032	ROCKWALL, TX 75032	ROCKWALL, TX 75032
NEXT GENERATION BLESSINGS LLC	HARVEY GREG	RAKOW CHRISTINA M
2130 PAINT CREEK CT	2131 DANBURY DR	2131 GARRISON DR
ROCKWALL, TX 75087	ROCKWALL, TX 75032	ROCKWALL, TX 75032
SYDNOR KEVIN	WILBOURN TORI	BROWN CASEY B & MAUREEN D
2131 HARVESTER DR	2131 PAINTCREEK COURT	2140 DANBURY DR
ROCKWALL, TX 75032	ROCKWALL, TX 75032	ROCKWALL, TX 75032
MEJIA SERGIO	BALES DAVID D & YVONNE R	BARRY CHRIS S
2140 GLEANER DR	2140 HARVESTER DR	2140 NEW HOLLAND DRIVE
ROCKWALL, TX 75032	ROCKWALL, TX 75032	ROCKWALL, TX 75032
STONE ERIC PAUL & KIMBERLY G	KROLL MARILYN M	TARASZKIEWICZ JOSHUA T & ANNETTE G
2140 PAINT CREEK CT	2140 GARRISON DR	2141 HARVESTER DR
ROCKWALL, TX 75032	ROCKWALL, TX 75087	ROCKWALL, TX 75032
BOWERS JOHN WALTER	WHEELOCK DEAN I & IDA P	CALLIER LOGAN AND JENNA
2141 PAINT CREEK CT	2141 TEAGLE DR	2141 DANBURY DR
ROCKWALL, TX 75032	ROCKWALL, TX 75032	ROCKWALL, TX 75087
PEREZ LILIANA AND JOSE GERARDO VIERA SANCHEZ 2141 GARRISON DR ROCKWALL, TX 75087	SNIDER RANDALL R & DEE ANNA 2150 DANBURY DR ROCKWALL, TX 75032	WOOLDRIDGE KATHERINE W 2150 GLEANER DR ROCKWALL, TX 75032
PENNINGTON ADRIENNE	KIM SU IL AND CHUN JA	MILLER ANNETTE A
2150 PAINT CREEK CT	2150 GARRISON DR	2151 DANBURY DR
ROCKWALL, TX 75032	ROCKWALL, TX 75087	ROCKWALL, TX 75032

HAWKINS DONALD W 2151 GARRISON DR ROCKWALL, TX 75032	ABSHIRE AMANDA 2151 HARVESTER DRIVE ROCKWALL, TX 75032	GASKILL RODNEY A & REBECCA J 2151 TEAGLE DR ROCKWALL, TX 75032
DAVENPORT RENTAL PROPERTIES - SERIES 200 DARRIN DRIVE 2151PAINT CREEKCT ROCKWALL, TX 75087	LALA PHILLIP 2160 DANBURY DRIVE ROCKWALL, TX 75032	GOUCHER STEVEN AND LISA 2160 HARVESTER DRIVE ROCKWALL, TX 75032
RIVAS DANIEL A & KRISTIN N 2160 GARRISON DR ROCKWALL, TX 75087	CONFIDENTIAL 2160 PAINT CREEK CT ROCKWALL, TX 75087	ORDNER CRYSTAL L AND JOSHUA B 2161 DANBURY DR ROCKWALL, TX 75032
CAREY DOUGLAS G AND JANET C 2161 GARRISON DRIVE ROCKWALL, TX 75087	GARCIA-MONTANEZ JOAQUIN 2161 PAINTCREEK COURT ROCKWALL, TX 75032	GLAZE STEVE LOUIS 2161 TEAGLE DR ROCKWALL, TX 75032
THE ENTRUST GROUP INC FBO JUSTIN C MONGER IRA #7230014001 2161 HARVESTER DR ROCKWALL, TX 75087	TURNER TOMMY & RUTH 2170 DANBURY DR ROCKWALL, TX 75087	CALDWELL PAULA D & WAYNE F 2170 GARRISON DR ROCKWALL, TX 75032
KELLEY RUSSELL D & JENNIFER L SMITH 2170 PAINT CREEK CT ROCKWALL, TX 75032	JORDAN MISTY 2171 DANBURY DR ROCKWALL, TX 75032	SCHROEDER MARK AUSTIN AND SARAH ELIZABETH 2171 GARRISON DR ROCKWALL, TX 75032
RINKER JOHN AND JENNIFER 2171 PAINT CREEK CT ROCKWALL, TX 75032	QUEEN RONALD RENARD & YOLANDA YVETTE WASHINGTON 2171 TEAGLE DR ROCKWALL, TX 75032	CONFIDENTIAL 2171 HARVESTER DR ROCKWALL, TX 75087
KEITH TINA J 2180 GARRISON DR ROCKWALL, TX 75032	LENTZ GARRETT A & KATIE R 2181 TEAGLE DRIVE ROCKWALL, TX 75032	ERICKSON KRISTIN 2211 FIELDCREST DR ROCKWALL, TX 75087
WOODS WALTER EDWIN JR & LINDA A 2221 FIELDCREST DR ROCKWALL, TX 75032	SHIVERS ROBERT & LETRIS 2231 FIELDCREST DR ROCKWALL, TX 75032	CHRISTIAN JANE E 2231 TEAGLE DR ROCKWALL, TX 75032
LUONG SIMON	BOYINGTON JONATHAN	PRATT TYLER J

2241 FIELDCREST DR

ROCKWALL, TX 75032

2241 TEAGLE DR

ROCKWALL, TX 75032

2240 TEAGLE DR

ROCKWALL, TX 75087

LEWIS MARCUS & BELICIA 2250 TEAGLE DR ROCKWALL, TX 75032 DIETZ CHRISTINE M 2251 FIELDCREST DRIVE ROCKWALL, TX 75032 GARRETT AMY 2251 TEAGLE DR ROCKWALL, TX 75032

ROBERTS RICHARD O AND NORMA 2260 TEAGLE DR ROCKWALL, TX 75032 HATCH SCOTT 2261 TEAGLE DR ROCKWALL, TX 75032 ARAUCO JESUS 2261 FIELDCREST DR ROCKWALL, TX 75087

ESQUIVEL LEE ANTHONY 2270 TEAGLE DRIVE ROCKWALL, TX 75032 JOHNSON SUSAN 2271 FIELDCREST DR ROCKWALL, TX 75032

JONES JAMES III 2271 TEAGLE DR ROCKWALL, TX 75032

NGUYEN VOI V 2280 TEAGLE DR ROCKWALL, TX 75032 NORRIS RICK H & IONA E 2281 TEAGLE DR ROCKWALL, TX 75032 HOLMES NILES & LINDA 2281 FIELDCREST DR ROCKWALL, TX 75087

THIO JOHAN AND QIAN WANG 2290 TEAGLE DR ROCKWALL, TX 75087 TEDDER CATHERINE M AND GARY L 2291 FIELDCREST DRIVE ROCKWALL, TX 75032 BOOTH WALTER STEPHEN & SUE ANN 2291 TEAGLE DR ROCKWALL, TX 75032

GENTRY RONALD & VALERIE & 2301 FIELDCREST DR ROCKWALL, TX 75032

ROCKWALL INDEPENDENT SCHOOL DISTRICT 2301 S JOHN KING BLVD ROCKWALL, TX 75087 STEVENSON TRACY AND JACQUELINE 2311 FIELDCREST DR ROCKWALL, TX 75032

ALLEN LANCE W 2320 TEAGLE DR ROCKWALL, TX 75032 BINZ LISA A 2330 TEAGLE DR ROCKWALL, TX 75032 EATON NICHOLAS A & INDIRA 2331 TEAGLE DR ROCKWALL, TX 75032

TURNER ANDREW AND HEATHER 2340 TEAGLE DR ROCKWALL, TX 75032 ONEY CHARLES BRYAN AND MARGARET DIANN MYERS 2341 TEAGLE DRIVE ROCKWALL, TX 75032

AGUIRRE BRIANA 2350 TEAGLE DRIVE ROCKWALL, TX 75032

KING MEREDITH L 2351 TEAGLE DR ROCKWALL, TX 75032 COLEMAN GILFORT S AND YVETTE L BATES-2361 TEAGLE DR ROCKWALL, TX 75032 ADAIR SEAN M & CRYSTAL B 2371 TEAGLE DR ROCKWALL, TX 75032

PETTY STEPHEN C 2381 TEAGLE DRIVE ROCKWALL, TX 75032 BONNEY MARK A AND BRIANA T 2391 TEAGLE DR ROCKWALL, TX 75032 AMERICAN HOMES 4 RENT PROPERTIES TWO LLC ATTN TAX DEPARTMENT 23975 PARK SORRENTO SUITE 300 CALABASAS, CA 91302

BRANUM JIM
2401 TEAGLE DR
ROCKWALL, TX 75087

HPA TEXAS SUB 2016-2 LLC 2411 TEAGLE DR ROCKWALL, TX 75087

RODRIGUEZ JOSHUA AND SUZANNE L 2421 TEAGLE DR ROCKWALL, TX 75032

HASTINGS OLLIE JEROME JR AND
BOBBIE T HASTINGS
2431 TEAGLE DR
ROCKWALL, TX 75087

GONZALES DAVID & TARA MELCHER-GONZALES 2441 TEAGLE DR ROCKWALL, TX 75032

DOTY RICHARD L 2451 TEAGLE DR ROCKWALL, TX 75032

CRISP TOYIA M AND GLEN E BURROUGHS 2461 TEAGLE DRIVE ROCKWALL, TX 75032 FONTANNA RANCH HOMEOWNERS
ASSOCIATION INC
C/O ASSURED MANAGEMENT
2500 LEGACY DR SUITE 220
FRISCO, TX 75034

MAHMOOD FLORENCE 2601 MASSEY LN ROCKWALL, TX 75032

WALKER SHIRLEY ANN 2611 MASSEY LN ROCKWALL, TX 75032 GERLACH CHRISS & RON FAMILY TRUST 2621 MASSEY LN ROCKWALL, TX 75087 GAUDET JAMES R AND LISA D 2630 MASSEY LANE ROCKWALL, TX 75032

JULIANO CARRIE LYNN AND DIXIE LANEY 2640 MASSEY LN ROCKWALL, TX 75032

GARCIA ELOY JEFFERY 2641 MASSEY LN ROCKWALL, TX 75032 AGUNWA HELEN W 2700 MASSEY LN ROCKWALL, TX 75032

KIRKPATRICK DENNIS ROY JR & BRITTANY DYAN 2700 MCCORMICK CT ROCKWALL, TX 75032

THOMPSON MARK A 2701 MCCORMICK COURT ROCKWALL, TX 75032 HODGES GLORIA L 2701 MASSEY LN ROCKWALL, TX 75087

CALBOW SHAWN P 2710 MIRASOL LOOP ROUND ROCK, TX 78681

CLOUD GRANT & BRANDY 2711 MCCORMICK CT ROCKWALL, TX 75032 BOWLIN BEVERLY ANN 2720 MASSEY LN ROCKWALL, TX 75032

HOLLYFIELD CASEY 2721 MASSEY LN ROCKWALL, TX 75032 CSH PROPERTY ONE LLC 2721 MCCORMICK CT ROCKWALL, TX 75087 ARNETT MATTHEW AND SARAH 2730 MASSEY LANE ROCKWALL, TX 75032

FISH DANNY & DIANA 2731 MASSEY LANE ROCKWALL, TX 75032 HOLT LARRY KEITH AND DIANA D 2731 MCCORMICK CT ROCKWALL, TX 75032 BRANUM JIM 2740 CHALMERS CT ROCKWALL, TX 75032

NEFF RICHARD L & KATHERINE R 2740 MASSEY LANE ROCKWALL, TX 75032 ROCK RANDALL L 2741 MASSEY LN ROCKWALL, TX 75087 CONFIDENTIAL 2741 MCCORMICK CT ROCKWALL, TX 75087

SIMMONS COLTON D AND DANIELLE
3016 FONTANNA DR
ROCKWALL, TX 75032

PERRY EVON & NILON H ELLIOTT 3022 DOUBLE OAK DR ROCKWALL, TX 75032 GOWEN GLEN 3022 PINERIDGE DRIVE ROCKWALL, TX 75032

FISHER CHERYLE &
FELIPE SAENZ
3023 DOUBLE OAK DR
ROCKWALL, TX 75032

ALBERS EDWIN 3023 PINE RIDGE DR ROCKWALL, TX 75032 WELDON JUDY ANNE 3023 TRAILVIEW DR ROCKWALL, TX 75032

WILBORN LARRY AND MICHIE 3030 DOUBLE OAK DR ROCKWALL, TX 75032 RAND AMY &
DOUGLAS W PONTON
3030 PINE RIDGE DR
ROCKWALL, TX 75032

RENTERIA GLORIA AND RAUL I HERNANDEZ GUERRERO 3031 DOUBLE OAK DRIVE ROCKWALL, TX 75032

COUTCH THOMAS & IRENE 3031 PINE RIDGE DR ROCKWALL, TX 75032 GIPSON LEE W 3031 TRAILVIEW DR ROCKWALL, TX 75032 KOGA DARRIN K 3038 PINE RIDGE DR ROCKWALL, TX 75032

NYAKUNDI ANNA M 3038 RED RIDGE DR ROCKWALL, TX 75032 AMH 2014-3 BORROWER LLC 3038 DOUBLE OAK DR ROCKWALL, TX 75087

TREJO CRISTINA AND EDGAR J YFARRAGUERRY 3039 DOUBLE OAK DR ROCKWALL, TX 75032

MICHEL GUILLERMO AND DEIDRE CORTES 3039 PINE RIDGE DR ROCKWALL, TX 75032

CUMMINGS MATTHEW LUCAS 3039 RED RIDGE DR ROCKWALL, TX 75032 WANDA S MITCHELL AND SHARON C JOHNSON REVOCABLE LIVING TRUST WANDA S MITCHELL AND SHARON C JOHNSON-TRUSTEES 3039 TRAILVIEW DR ROCKWALL, TX 75087

DALES JAMES H & MARGORIE P 3046 DEER RIDGE DR ROCKWALL, TX 75032 BRADEN CYNTHIA 3046 PINE RIDGE DRIVE ROCKWALL, TX 75032 2019-1 IH BORROWER LP 3046 RED RIDGE DR ROCKWALL, TX 75087

JONES DENNIS RAY & ANGELYN O 3047 DOUBLE OAK DR ROCKWALL, TX 75032 PAIZ ALEX A 3047 PINE RIDGE DR ROCKWALL, TX 75032 PLATA ANDREW ALEXANDER 3047 RED RIDGE DR ROCKWALL, TX 75032

AMERICAN HOMES 4 RENT PROPERTIES TWO

PETERSON DEBORAH 3047 TRAILVIEW DR ROCKWALL, TX 75032

ATTN TAX DEPARTMENT 3047 DEER RIDGE DR ROCKWALL, TX 75087 USCMF SN TEXAS A LLC 3047 FALLBROOK DR ROCKWALL, TX 75087

3050 DOUBLE OAK LLC 3050 DOUBLE OAK DR ROCKWALL, TX 75087 WAKHARKAR SAKET AND GAURI 3054 DUSTY RIDGE DRIVE ROCKWALL, TX 75032 LUGTU MARIA JESUSA CONSISTA 3054 RED RIDGE DR ROCKWALL, TX 75032

PAXTON CLAUDIA 2750 MASSEY LN ROCKWALL, TX 75032	DALLAS GLENN MICHAEL & JAN M 2751 MCCORMICK CT ROCKWALL, TX 75032	AMERICAN HOMES 4 RENT PROPERTIES TWO LLC 2751 MASSEY LN ROCKWALL, TX 75087
KROLL MARILYN M	GARCIA ROBERT & GLENDA	LAFLEUR SIEGEN
2755 HIGHWAY 66	2760 MASSEY LN	2761 MASSEY LANE
ROCKWALL, TX 75087	ROCKWALL, TX 75032	ROCKWALL, TX 75032
CLONTZ DONALD GENE	TURNER JOHN MICHAEL & PATRICIA SUE	STANDIFER JEREMY B & KATHRYN
2761 MCCORMICK CT	2770 MASSEY LN	2771 MASSEY LN
ROCKWALL, TX 75032	ROCKWALL, TX 75087	ROCKWALL, TX 75032
MUENKS RUSSELL JOHN	RETTMAN KRISTIE	GILMORE TODD AND TIFFANY
2771 MCCORMICK CT	2830 DEUTZ COURT	2831 DUETZ CT
ROCKWALL, TX 75032	ROCKWALL, TX 75032	ROCKWALL, TX 75032
BAKER CLARENCE JR	WHITTERN STEVEN B & JERALYN LOUISE	DUNN DAVID IRVIN II
2840 DEUTZ CT	2841 DEUTZ CT	2841 HAYMAKER DR
ROCKWALL, TX 75032	ROCKWALL, TX 75032	ROCKWALL, TX 75032
ML VENTURES, LLC	ZILLOW HOMES PROPERTY TRUST	WONG IU YAM IRENE
2850 DEUTZ CT	2851 DEUTZ CT	2851 HAYMAKER DR
ROCKWALL, TX 75087	ROCKWALL, TX 75087	ROCKWALL, TX 75087
DUNAWAY LORI J 2860 DEUTZ COURT ROCKWALL, TX 75032	WARREN MICHAEL & RENEE 2861 HAYMAKER DR ROCKWALL, TX 75032	WANG EILEEN HONGLIAN & HAWKINS HAOHAI YAO 2861 DEUTZ CT ROCKWALL, TX 75087
QUINLAN ROBERT JOHN AND TENA	VITAR RODOLFO AND IRMA	POUNDS PAMELA AND PAUL B
2871 DEUTZ CT	3009 FONTANA BOULEVARD	3010 FONTANNA BLVD
ROCKWALL, TX 75032	ROCKWALL, TX 75032	ROCKWALL, TX 75032
CHISHOLM JILL MARIE	LOESCH RICHARD C & LISA	THEKEN JAMES JR AND JACQUELINE
3011 FONTANA BLVD	3012 FONTANNA BOULEVARD	3013 FONTANA BLVD
ROCKWALL, TX 75032	ROCKWALL, TX 75032	ROCKWALL, TX 75032
SON BRIAN CHRISTOPHER & MISTY MICHELE 3014 FONTANA BOULEVARD	520 LAKESIDE LLC 3014 DOUBLE OAK DR BOCKWALL TY 75087	BOSTEDER STEVEN GEORGE & CARLA 3015 TRAILVIEW DRIVE

ROCKWALL, TX 75087

ROCKWALL, TX 75032

RAYSON

ROCKWALL, TX 75032

VAZQUEZ JORGE & AIDA 3054 DEER RIDGE DR ROCKWALL, TX 75087	TAN JUDY AND LAM KHANG DUY 3054 FALLBROOK DR ROCKWALL, TX 75087	CANO LORENZO E & BRENDA L 3055 FALLBROOK DR ROCKWALL, TX 75032
SCOTT GEORGE C	TOUOBOUN CHRISTOPHER	MCKERREGHAN ROBERT E
3055 RED RIDGE DR	3055 DEER RIDGE DR	3059 PINE RIDGE DRIVE
ROCKWALL, TX 75032	ROCKWALL, TX 75087	ROCKWALL, TX 75032
MCWHORTER RODNEY & VICKIE 3062 DEER RIDGE DR ROCKWALL, TX 75032	VILLA CORNELIO & ESTHER 3062 FALLBROOK DR ROCKWALL, TX 75032	W2 CATTLE INVESTMENTS LLC C/O RANDY PARDUE 3062 DUSTY RIDGE DR ROCKWALL, TX 75087
CALBOW SHAWN P	BIRDWELL GLENN R & BEVERLY J	TATE ERIN ELIZABETH
3062 RED RIDGE DR	3063 DEER RIDGE	3063 FALLBROOK DR
ROCKWALL, TX 75087	ROCKWALL, TX 75032	ROCKWALL, TX 75032
MILLER CLAUDIA J	ROMERO ANA L AND MARIO ROMERO CEDANO	TUGGLE JERRY R & KATHRYN M
3063 RED RIDGE DR	3067 DUSTY RIDGE DRIVE	3070 DUSTY RIDGE DRIVE
ROCKWALL, TX 75032	ROCKWALL, TX 75032	ROCKWALL, TX 75032
MADRID AYDEE E	SMITH LUCIOUS	EBRAHIMI-SOHI OMID NAVID
3070 FALLBROOK DR	3070 RED RIDGE DR	3070 DEER RIDGE DR
ROCKWALL, TX 75032	ROCKWALL, TX 75032	ROCKWALL, TX 75087
FORT PHILLIP D & TYRA W	HERNANDEZ MIGUEL & HILDA	AMH 2014-3 BORROWER LLC
3071 DEER RIDGE DR	3071 RED RIDGE DR	3071 FALLBROOK DR
ROCKWALL, TX 75032	ROCKWALL, TX 75032	ROCKWALL, TX 75087
STEWARD RUDOLPH & BETTY 3073 DUSTY RIDGE DR ROCKWALL, TX 75032	THOMPSON LISA 3078 DEER RIDGE DR ROCKWALL, TX 75032	CARRANZA GILBERTO E 3078 DUSTY RIDGE DR ROCKWALL, TX 75032
CRUZ ROLANDO SANTOS & CATHERINE CRUZ ESTEBAN 3078 RED RIDGE DR ROCKWALL, TX 75032	LAU VIVIAN SO FAN AND RUSSELL THETU LY 3078 FALLBROOK DR ROCKWALL, TX 75087	DAWSON LAURIE K 3079 DEER RIDGE DR ROCKWALL, TX 75032
POWERS JUSTIN D	BAYOUD JENNIFER	BROWN HOWARD E
3079 DUSTY RIDGE DR	3079 FALLBROOK DR	3085 DIAMOND WAY DR
ROCKWALL, TX 75087	ROCKWALL, TX 75087	ROCKWALL, TX 75032

CARRANZA LUCY ZENDEJAS JUAN & YOLANDA AYALA PALMA MAYRA A & YOVANI D 3087 DEER RIDGE DR 3087 DUSTY RIDGE DR 3087 FALLBROOK DR ROCKWALL, TX 75032 ROCKWALL, TX 75032 ROCKWALL, TX 75032 **COLE LAURA & OMODAMWEN** REIDLINGER CALEB R & SARA D 520 LAKESIDE LLC 3090 DUSTY RIDGE DR 3090 FALLBROOK DR 3105 CORNELL AVE ROCKWALL, TX 75032 ROCKWALL, TX 75032 **DALLAS, TX 75205 GODWIN JULIE AND BOBBY** SFR JV-2 PROPERTY LLC TURNER JOHN MICHAEL & PATRICIA SUE 3112 SAN MARCOS 3116 MISTY RIDGE LN 312 MYERS ROAD ROCKWALL, TX 75032 ROCKWALL, TX 75087 HEATH, TX 75032 WANDA S MITCHELL AND SHARON C JOHNSON REVOCABLE LIVING TRUST MAH JEFFERY WONG IU YAM IRENE WANDA S MITCHELL AND SHARON C JOHNSON-3124 MISTY RIDGE LN 36-38 GLENWOOD AVE **TRUSTEES** ROCKWALL, TX 75087 PITTSFIELD, MA 32563 3605 MERIDIAN DR ARGYLE, TX 76226 CITY OF ROCKWALL MAH JEFFERY **LUONG SIMON** ATTN:MARY SMITH 3816 HASKELL CT 4018 138TH ST SW 385 S GOLIAD ST DALLAS, TX 75204 LYNNWOOD, WA 98087 ROCKWALL, TX 75087 **DAVENPORT RENTAL PROPERTIES - SERIES 200** W2 CATTLE INVESTMENTS LLC EBRAHIMI-SOHI OMID NAVID DARRIN DRIVE C/O RANDY PARDUE 5018 BRYAN STREET APT 204 **508 TWLIGHT TRAIL SUITE 99 474 KEYSTONE BEND DALLAS, TX 75206** HEATH, TX 75032 RICHARDSON, TX 75080 THE ENTRUST GROUP INC WANG EILEEN HONGLIAN & **VAZQUEZ JORGE & AIDA** FBO JUSTIN C MONGER IRA #7230014001 HAWKINS HAOHAI YAO 6990 CHADBOURNE AVE 555 12TH ST SUITE 900 **5887 KILLARNEY CIR** RIVERSIDE, CA 92505 OAKLAND, CA 94607 SAN JOSE, CA 95138 HASTINGS OLLIE JEROME JR AND THIO JOHAN AND QIAN WANG FARNHAM DAVID WILLIAM **BOBBIE T HASTINGS**

THIO JOHAN AND QIAN WANG 7008 PORTCELLO DR PLANO, TX 75024

ML VENTURES, LLC 7908 BOULDER RIVER TRAIL MCKINNEY, TX 75070

BAYOUD JENNIFER 940 COTTON DEPOT LN APT 440 FT WORTH, TX 76102 USCMF SN TEXAS A LLC 8390 E VIA DE VENTURA F-110 #303

SCOTTSDALE, AZ 75032

703 W BOYDSTUN AVE

ROCKWALL, TX 75087

AMH 2014-3 BORROWER LLC
ATTN: PROPERTY TAX DEPARTMENT 23975
PARK SORRENTO SUITE 300
CALABASAS, CA 91302

FARNHAM DAVID WILLIAM 7522 CAMPBELL RD #113-227 DALLAS, TX 75248

> TAN JUDY AND LAM KHANG DUY 914 FALCON TRAIL MURPHY, TX 75094

HODGES GLORIA L PO BOX 1180 ROCKWALL, TX 75087 SFR JV-2 PROPERTY LLC PO BOX 15087 SANTA ANA, CA 75032 ARAUCO JESUS PO BOX 671124 DALLAS, TX 75367 POWERS JUSTIN D PO BOX 850 ROCKWALL, TX 75087 Property Owner and/or Resident of the City of Rockwall:

You are hereby notified that the City of Rockwall Planning and Zoning Commission and City Council will consider the following application:

Case No. Z2022-014: Zoning Change from AG to NS

Hold a public hearing to discuss and consider a request by Robert Howman of Glenn Engineering Corp. on behalf of William Salee of the Rockwall Independent School District (RISD) for the approval of a Zoning Change from an Agricultural (AG) District to Neighborhood Services (NS) District for a 173.00-acre tract of land identified as Tract 7-1 of the W. H. Baird Survey, Abstract No. 25 and Lot 1, Block A, Rockwall CCA Addition, City of Rockwall, Rockwall County, Texas, zoned Agricultural (AG) District, situated within the SH-205 By-Pass Overlay (SH-205 BY-OV) District, addressed as 2301 John King Boulevard, and take any action necessary.

For the purpose of considering the effects of such a request, the Planning and Zoning Commission will hold a public hearing on <u>Tuesday, April 12, 2022 at 6:00 PM</u>, and the City Council will hold a public hearing on <u>Monday, April 18, 2022 at 6:00 PM</u>. These hearings will be held in the City Council Chambers at City Hall, 385 S. Goliad Street.

As an interested property owner, you are invited to attend these meetings. If you prefer to express your thoughts in writing please return the form to:

Bethany Ross

Rockwall Planning and Zoning Dept. 385 S. Goliad Street Rockwall. TX 75087

You may also email your comments to the Planning Department at planning@rockwall.com. If you choose to email the Planning Department please include your name and address for identification purposes.

Your comments must be received by Monday, April 18, 2022 at 4:00 PM to ensure they are included in the information provided to the City Council.

Sincerely,

Ryan Miller, AICP

Director of Planning & Zoning





MORE INFORMATION ON THIS CASE CAN BE FOUND AT: https://sites.google.com/site/rockwallplanning/development/development-cases

MONE THE ONWERTOR ON THIS GAGE GAR BE I GOING AT. TREES, google, configuration occurrently development development ages
- · - PLEASE RETURN THE BELOW FORM - · - · - · - · - · - · - · - · - · -
Case No. Z2022-014: Zoning Change from AG to NS
Please place a check mark on the appropriate line below:
☐ I am in favor of the request for the reasons listed below.
☐ I am opposed to the request for the reasons listed below.
Name:
Address:

<u>Tex. Loc. Gov. Code, Sec. 211.006 (d)</u> If a proposed change to a regulation or boundary is protested in accordance with this subsection, the proposed change must receive, in order to take effect, the affirmative vote of at least three-fourths of all members of the governing body. The protest must be written and signed by the owners of at least 20 percent of either: (1) the area of the lots or land covered by the proposed change; or (2) the area of the lots or land immediately adjoining the area covered by the proposed change and extending 200 feet from that area.

PLEASE SEE LOCATION MAP OF SUBJECT PROPERTY ON THE BACK OF THIS NOTICE

Catherine & Gary Tedder 2291 Field Crest Dr Rock Wall 75032 Tex. Loc. Gov. Code, Sec. 211.006 (d) If a proposed change to a regulation or boundary is protested in accordance with this subsection, the proposed change must receive, in order to take effect, the affirmative vote of at least three-fourths of all members of the governing body. The protest must be written and signed by the owners of at least 20 percent of either: (1) the area of the lots or land covered by the proposed change; or (2) the area of the lots or land immediately adjoining the area covered by the proposed change and extending 200 feet from that area.

Name:

PLEASE SEE LOCATION MAP OF SUBJECT PROPERTY ON THE BACK OF THIS NOTICE

Zoning & Specific Use Permit Input Form

Case Number *	
Please provide the Case Reference Number of the Zoning or Specific Use Permit (SUP) request on (Example: Z2019-001).	that you are providing input
Z2022-014	
Places place a check mark on the appropriate line helow: *	
Please place a check mark on the appropriate line below: *	
I am in favor of the request.	
I am in opposition to the request.	
	position to the
	position to the
	position to the
request.	position to the
	position to the
	position to the
Respondent Information	position to the
Respondent Information	position to the

Last Name *	
Rinker	
	,,,,,,,,,,,,,,,,,,,,,,,,,,,,,,,,,,,,,,,
Address *	
2171 Paintcreek CT.	

City *	
Rockwall	
Charles *	
State *	
TX	
Zip Code *	
75032	
Email Address *	
jmrinker31@yahoo.com	
Phone Number	
469-847-3055	

Please check all that apply: *			
I live nearby the proposed Zoning or Specific Use Permit (SUP) request.			
I work nearby the proposed Zoning or Specific Use Permit (SUP) request.			
I own property nearby the proposed Zoning or Specific Use Permit (SUP) request.			
I own a business nearby the proposed Zoning or Specific Use Permit (SUP) request.			
Other:			
How did you hear about this Zoning or Specific Use Permit (SUP) request? *			
I received a property owner notification in the mail.			
I read about the request on the City's website.			
I saw a zoning sign on the property.			
I read about the request in the Rockwall Herald Banner.			
My neighbors told me about the request.			
Other:			

This content is neither created nor endorsed by Google.

Google Forms

Name: Name: Voca Address: Voca Address: Voca Address: Voca Address: Name: Voca Address: Name: Voca Address: Voca Address: Name: Voca Address: Name: Voca Address: Name: Voca Address: Name: Voca Address: Voca Address: Name: Voca Address: Name: Voca Address: Name: Voca Address: Voca Address: Name: Voca Address: Name: Voca Address: Name: Voca Address: Voca Address: Name: Voca Address: Name: Voca Address: Name: Voca Address: Voca Address: Name: Voca Address: Voca Address: Voca Address: Name: Voca Address: Voca Address:

change and extending 200 feet from that area.

PLEASE SEE LOCATION MAP OF SUBJECT PROPERTY ON THE BACK OF THIS NOTICE

16 SOUTH CENTRAL RESIDENTIAL DISTRICT

DISTRICT DESCRIPTION

The South Central Residential District contains a mixture of established medium and low density residential subdivisions along with several large vacant tracts of land designated for low density residential land uses. At the center of the district, the Rockwall Independent School District (RISD) acquired a large tract of land that is the home of the new Career Academy School, with potential plans to add a stadium, high school, and middle school to the property in the future. In addition, the realignment of SH-276 will create a major intersection at the corner of SH-205 and SH-276 that is anticipated to be a major commercial corner after the completion of the realignment. Having some of the largest tracts of undivided land, the South Central Residential District is an ideal place for low-density master planned communities that are highly amenitized.

POINTS OF REFERENCE

- A. Meadow Creek Estates Subdivision
- **B.** Hickory Ridge Subdivision
- C. Lofland Farms Subdivision
- D. RISD's Career Academy
- E. Somerset Park Subdivision
- F. Sterling Farms Subdivision
- G. Fontanna Ranch Subdivision
- H. Timber Creek Subdivision

LAND USE PALETTES

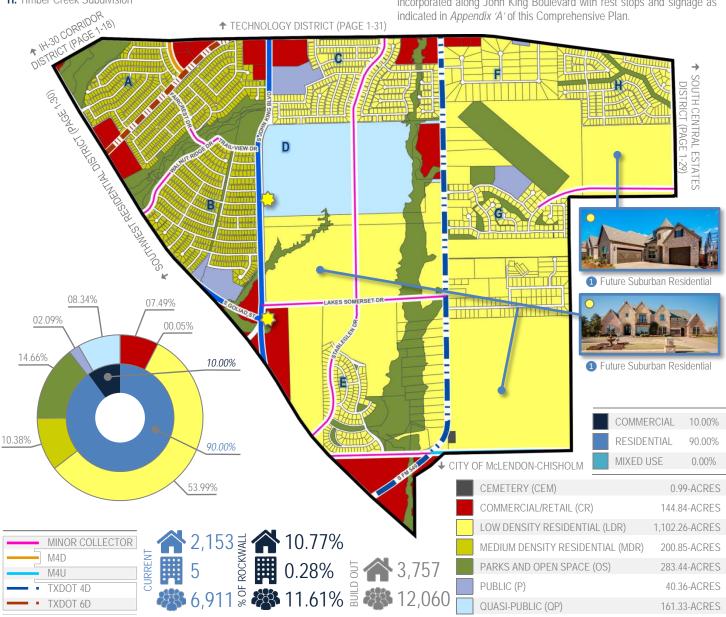
- Current Land Use
- Future Land Use

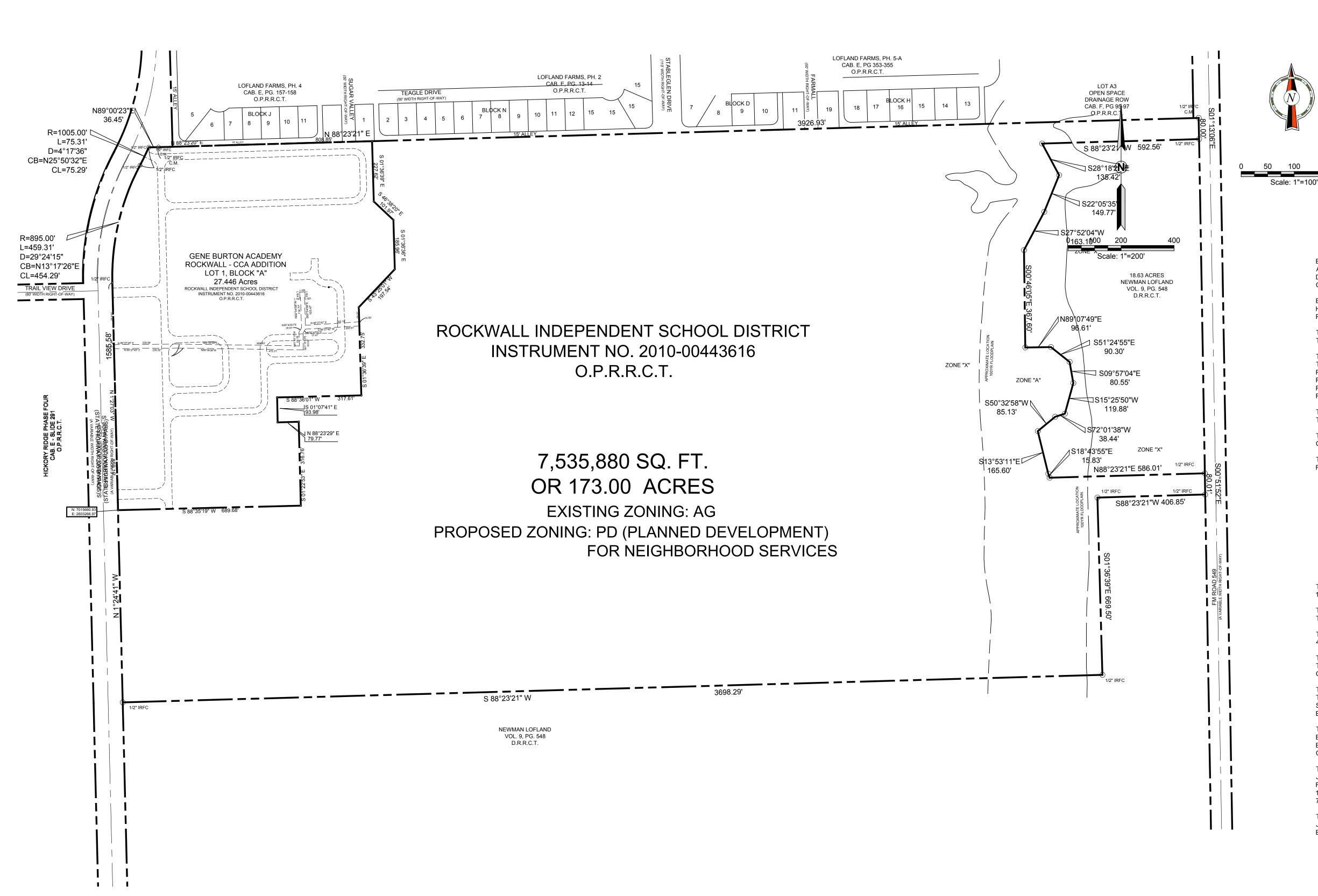
John King Boulevard Trail Plan Rest Stop/Trailblazer Pylon

DISTRICT STRATEGIES

The South Central Residential District is anticipated to add additional suburban developments in the western and southern areas of the district. Taking this into consideration the following are the strategies for this district:

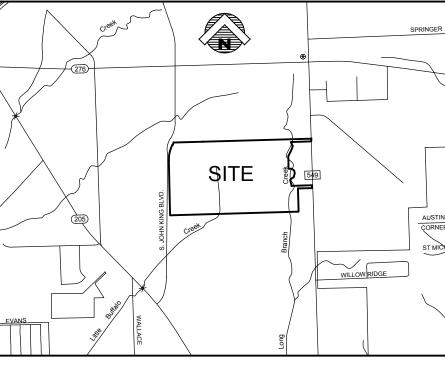
- Suburban Residential. This district has several large tracts of land that can support highly amenitized master planned communities. These developments should look to incorporate Traditional Neighborhood Design (TND) design principles to create unique developments from the more traditional suburban design prevalent in the northern districts. These developments should include a mix of larger to mid-sized lots.
- Commercial Land Uses. Commercial in the northern areas of this district are intended to support the existing and proposed residential developments and should be compatible in scale with the adjacent residential structures. Commercial areas along SH-205 can include supportive and larger commercial developments. Larger commercial developments and cluster development is anticipated at the intersection of S. Goliad Street [SH-205] and SH-276 and S. Goliad Street [SH-205] and John King Boulevard. All commercial development should use berms, landscaping and large buffers to transition to residential land uses
- 3 John King Boulevard Trail Plan. A ten (10) foot hike/bike trail should be incorporated along John King Boulevard with rest stops and signage as indicated in Appendix 'A' of this Comprehensive Plan







100



VICINITY MAP

LEGAL DESCRIPTION

AND ALL OF THAT CERTAIN 173.00 ACRE TRACT OF LAND CONVEYED TO ROCKWALL INDEPENDENT SCHOOL DISTRICT BY DEED AS RECORDED IN INSTRUMENT NO. 2010-00443616, OFFICIAL PUBLIC RECORDS, ROCKWALL COUNTY, TEXAS, AND BEING MORE PARTICULARLY DESCRIBED AS FOLLOWS

BEGINNING AT A 1/2" IRON ROD FOUND FOR CORNER IN THE EAST RIGHT-OF-WAY JOHN KING BOULEVARD (STATE HIGHWAY 205 BYPASS) (A VARIABLE WIDTH R.O.W.), SAME POINT BEING THE NORTHEAST CORNER OF SAID ROCKWALL INDEPENDENT SCHOOL DISTRICT TRACT;

THENCE NORTH 88° 49' 51" EAST, ALONG THE NORTH LINE OF SAID ROCKWALL INDEPENDENT SCHOOL DISTRICT

THENCE NORTH 88° 12' 49" EAST, ALONG THE NORTH LINE OF SAID ROCKWALL INDEPENDENT SCHOOL DISTRIC TRACT, PASSING THE SOUTHWEST CORNER OF LOFLAND FARMS, PHASE 4, AN ADDITION TO THE CITY OF ROCKWALL, ACCORDING TO THE PLAT THEREOF RECORDED IN CABINET E, PAGE 157-158, OFFICIAL PUBLIC RECORDS, ROCKWALL COUNTY, TEXAS, A CONTINUING FOR A TOTAL DISTANCE OF 3926.93 FEET TO A 1/2" IRON ROD FOUND FOR CORNER, SAID POINT BEING IN THE WEST RIGHT-OF-WAY LINE OF FM 549 (A VARIABLE WIDTH

THENCE SOUTH 01° 23' 38" EAST, ALONG THE WEST RIGHT-OF-WAY LINE OF SAID FM 549, A DISTANCE OF 80.00 FEE TO A 1/2" IRON ROD FOUND FOR CORNER;

THENCE SOUTH 88° 12' 49" WEST, A DISTANCE OF 592.56 FEET TO A POINT FOR CORNER IN THE CENTER LINE OF

THENCE GENERALLY IN A SOUTHERLY DIRECTION ALONG THE CENTER LINE OF SAID CREEK AS FOLLOWS THE FOLLOWING COURSES AND DISTANCES:

SOUTH 28° 29' 01" EAST, A DISTANCE OF 135.42 FEET TO A POINT FOR CORNER SOUTH 51° 35' 27" EAST, A DISTANCE OF 90.30 FEET TO A POINT FOR CORNER SOUTH 10° 07' 36" EAST, A DISTANCE OF 80.55 FEET TO A POINT FOR CORNER SOUTH 71° 51' 06" WEST, A DISTANCE OF 38.44 FEET TO A POINT FOR CORNER; SOUTH 50° 22' 26" WEST, A DISTANCE OF 85.13 FEET TO A POINT FOR CORNER: SOUTH 14° 03' 43" EAST, A DISTANCE OF 165.60 FEET TO A POINT FOR CORNER SOUTH 18° 54' 27" EAST, A DISTANCE OF 15.83 FEET TO A POINT FOR CORNER;

THENCE NORTH 88° 12' 49" EAST, DEPARTING THE CENTER LINE OF SAID CREEK, A DISTANCE OF 586.01 FEET TO A 1/2" IRON ROD FOUND FOR CORNER, SAID POINT BEING IN THE SAID WEST RIGHT-OF-WAY LINE OF FM 549

THENCE SOUTH 01° 02' 24" EAST, ALONG THE WEST RIGHT-OF-WAY LINE OF SAID FM 549, A DISTANCE OF 80,01 FEET TO A 1/2" IRON ROD FOUND FOR CORNER;

THENCE SOUTH 88° 12' 49" WEST, DEPARTING THE WEST RIGHT-OF-WAY LINE OF SAID FM 549, A DISTANCE OF 406.85 FEET TO A 1/2" IRON ROD FOUND FOR CORNER;

THENCE SOUTH 01° 47' 11" EAST, ALONG THE EAST LINE OF SAID ROCKWALL INDEPENDENT SCHOOL DISTRICT

TRACT, A DISTANCE OF 669.50 FEET TO A 1/2" IRON ROD FOUND FOR CORNER, SAID POINT BEING THE SOUTHEAST CORNER OF SAID ROCKWALL INDEPENDENT SCHOOL DISTRICT TRACT;

THENCE SOUTH 88° 12' 49" WEST, ALONG THE SOUTH LINE OF SAID ROCKWALL INDEPENDENT SCHOOL DISTRICT TRACT, A DISTANCE OF 3698.29 FEET TO A 1/2" IRON ROD FOUND FOR CORNER, SAID POINT BEING THE SOUTHWEST CORNER OF SAID ROCKWALL INDEPENDENT SCHOOL DISTRICT TRACT, SAME POINT BEING IN THE EAST LINE OF SAID JOHN KING BOULEVARD (STATE HIGHWAY 205 BYPASS):

THENCE NORTH 01° 35' 13" WEST, ALONG THE EAST LINE OF SAID JOHN KING BOULEVARD (STATE HIGHWAY 205 BYPASS), A DISTANCE OF 1585.58 FEET TO A 1/2" IRON ROD FOUND FOR CORNER, SAID POINT BEING THE BEGINNING OF A CURVE TO THE RIGHT HAVING A RADIUS OF 895.00 FEET, A DELTA ANGLE OF 29° 24' 14", AND A CHORD BEARING AND DISTANCE OF NORTH 13° 06' 54" EAST, 454.29 FEET;

THENCE IN A NORTHEASTERLY DIRECTION ALONG SAID CURVE TO THE RIGHT AND ALONG THE EAST LINE OF SAID JOHN KING BOULEVARD (STATE HIGHWAY 205 BYPASS), AN ARC DISTANCE OF 459.31 FEET TO A 1/2" IRON ROD FOUND FOR CORNER, SAID POINT BEING THE BEGINNING OF A REVERSE CURVE TO THE LEFT HAVING A RADIUS OF 1005.00 FEET, A DELTA ANGLE OF 04° 17' 37", AND A CHORD BEARING AND DISTANCE OF NORTH 25° 40' 12" EAST,

THENCE IN A NORTHEASTERLY DIRECTION ALONG SAID CURVE TO THE LEFT AND ALONG THE EAST LINE OF SAID JOHN KING BOULEVARD (STATE HIGHWAY 205 BYPASS), AN ARC DISTANCE OF 75.31 FEET TO THE PLACE OF BEGINNING AND CONTAINING 173.00 ACRES OF COMPUTED LAND.

> ROCKWALL-HEATH HIGH SCHOOL NINTH GRADE CENTER **ZONING CASE XX** JOHN M. GASS SURVEY, ABSTRACT NO. 88 ROCKWALL I.S.D. 76.068 ACRES

ARCHITECT:

CORGAN ASSOCIATES, INC. 401 NORTH HOUSTON STREET DALLAS, TEXAS 75202 CONTACT: BEVERLY FORNOF

OWNER:

ROCKWALL ISD 801 EAST WASHINGTON ST, ROCKWALL TEXAS, 75087 (469) 698-7031 CONTACT: WILLIAM SALEE

ENGINEER:

GLENN ENGINEERING CORP FIRM REG. NO. F-303 105 DECKER COURT, SUITE 910 IRVING, TEXAS 75062 TBPE FIRM NO. F-303 (972) 989-2174 CELL (972) 717-5151 OFFICE CONTACT: ROBERT HOWMAN

Z2022-014 SHEET 1 OF 1

MARCH 2022

CITY OF ROCKWALL

ORDINANCE NO. 22-XX

AN ORDINANCE OF THE CITY COUNCIL OF THE CITY OF ROCKWALL, TEXAS, AMENDING THE UNIFIED DEVELOPMENT CODE [ORDINANCE NO. 20-02] OF THE CITY OF ROCKWALL, AS HERETOFORE AMENDED, SO AS TO CHANGE THE ZONING FROM AGRICULTURAL (AG) DISTRICT TO A PLANNED DEVELOPMENT DISTRICT XX (PD-XX) FOR NEIGHBORHOOD SERVICES (NS) DISTRICT LAND USES ON THE SUBJECT PROPERTY, BEING A 173.00-ACRE TRACT OF LAND IDENTIFIED AS TRACT 7-1 OF THE W. H. BAIRD SURVEY, ABSTRACT NO. 25 AND LOT 1, BLOCK A, ROCKWALL CCA ADDITION, CITY OF ROCKWALL, ROCKWALL COUNTY, TEXAS AND MORE FULLY DESCRIBED HEREIN BY EXHIBIT 'A' AND DEPICTED HEREIN BY EXHIBIT 'B'; PROVIDING FOR SPECIAL CONDITIONS; PROVIDING FOR A PENALTY OF FINE NOT TO EXCEED THE SUM OF TWO THOUSAND DOLLARS (\$2,000.00) FOR EACH PROVIDING FOR A SEVERABILITY CLAUSE; PROVIDING FOR A REPEALER CLAUSE; PROVIDING FOR AN EFFECTIVE DATE.

WHEREAS, the City has received a request from Robert Howman of Glenn Engineering Corp. on behalf of William Salee of the Rockwall Independent School District (RISD) for a change in zoning from an Agricultural (AG) District to a Planned Development District for Neighborhood Services (NS) District land uses for a 173.00-acre tract of land identified as Tract 7-1 of the W. H. Baird Survey, Abstract No. 25 and Lot 1, Block A, Rockwall CCA Addition, City of Rockwall, Rockwall County, Texas, zoned Agricultural (AG) District, situated within the SH-205 By-Pass Overlay (SH-205 BY-OV) District, addressed as 2301 John King Boulevard, and more fully described in *Exhibit 'A'* and depicted in *Exhibit 'B'* of this ordinance, which hereinafter shall be referred to as the *Subject Property* and incorporated by reference herein; and

WHEREAS, the Planning and Zoning Commission of the City of Rockwall and the governing body of the City of Rockwall in compliance with the laws of the State of Texas and the ordinances of the City of Rockwall have given the requisite notices by publication and otherwise, and have held public hearings and afforded a full and fair hearing to all property owners generally and to all persons interested in and situated in the affected area, and in the vicinity thereof, and the governing body in the exercise of its legislative discretion, has concluded that the Unified Development Code [Ordinance No. 20-02] should be amended as follows:

NOW, THEREFORE, BE IT ORDAINED BY THE CITY COUNCIL OF THE CITY OF ROCKWALL, TEXAS:

SECTION 1. That the approval of this ordinance shall supersede all requirements stipulated in *Ordinance No. 16-62*;

SECTION 2. That the *Subject Property* shall be used only in the manner and for the purposes authorized by this Planned Development District Ordinance and the Unified Development Code [*Ordinance No. 20-02*] of the City of Rockwall as heretofore amended, as amended herein by granting this zoning change, and as may be amended in the future;

SECTION 3. That development of the *Subject Property* shall generally be in accordance with the *Development Standards*, outlined in *Exhibit 'C'* of this ordinance, attached hereto and

incorporated herein by reference as *Exhibit 'C'*, which is deemed hereby to be a condition of approval of the amended zoning classification for the *Subject Property*;

SECTION 4. That the official zoning map of the City be corrected to reflect the changes in the zoning described herein;

SECTION 5. That any person, firm, or corporation violating any of the provisions of this ordinance shall be deemed guilty of a misdemeanor and upon conviction shall be punished by a penalty of fine not to exceed the sum of *Two Thousand Dollars* (\$2,000.00) for each offense and each and every day such offense shall continue shall be deemed to constitute a separate offense;

SECTION 6. That if any section, paragraph, or provision of this ordinance or the application of that section, paragraph, or provision to any person, firm, corporation or situation is for any reason judged invalid, the adjudication shall not affect any other section, paragraph, or provision of this ordinance or the application of any other section, paragraph or provision to any other person, firm, corporation or situation, nor shall adjudication affect any other section, paragraph, or provision of the Unified Development Code, and the City Council declares that it would have adopted the valid portions and applications of the ordinance without the invalid parts and to this end the provisions for this ordinance are declared to be severable;

SECTION 7. The standards in this ordinance shall control in the event of a conflict between this ordinance and any provision of the Unified Development Code or any provision of the City Code, ordinance, resolution, rule, regulation, or procedure that provides a specific standard that is different from and inconsistent with this ordinance. References to zoning district regulations or other standards in the Unified Development Code (including references to the *Unified Development Code*), and references to overlay districts, in this ordinance or any of the Exhibits hereto are those in effect on the date this ordinance was passed and approved by the City Council of the City of Rockwall, Texas;

SECTION 8. That this ordinance shall take effect immediately from and after its passage;

PASSED AND APPROVED BY THE CITY COUNCIL OF THE CITY OF ROCKWALL, TEXAS, THIS THE 2nd DAY OF MAY, 2022.

ATTEST:	Kevin Fowler, <i>Mayor</i>
Kristy Teague, City Secretary	
APPROVED AS TO FORM:	
Frank J. Garza, City Attorney	
1 st Reading: <u>April 18, 2022</u>	

May 2, 2022

2nd Reading:

Exhibit 'A': Legal Description

BEING a tract of land situated in the W. H. BAIRD SURVEY, ABSTRACT NO. 25, Rockwall County, Texas and all of that certain 173.00-acre tract of land conveyed to Rockwall Independent School District by deed, as recorded in Instrument No. 2010-00443616, official public records, Rockwall County, Texas, and being more particularly described as follows;

BEGINNING at a ½" iron rod found for corner in the East right-of-way John King Boulevard (State Highway 205 Bypass) (a variable width R.O.W.), same point being the Northeast corner of said Rockwall Independent School District Tract;

THENCE North 88 degrees 49 minutes 51 seconds East, along the North line of said Rockwall Independent School District tract, a distance of 36.45 feet to a ½" iron rod found for corner;

THENCE North 88 degrees 12 minutes 49 seconds East, along the North line of said Rockwall Independent School District tract, passing the Southwest corner of Lofland Farms, Phase 4, an addition to the City of Rockwall, according to the plat thereof recorded in Cabinet E, Page 157-158, Official Public Records, Rockwall County, Texas, a continuing for a total distance of 3926.93 feet to a ½" iron rod found for corner, said point being in the West right-of-way line of F.M. 549 (a variable width right-of-way);

THENCE South 01 degrees 23 minutes 38 seconds East, along the West right-of-way line of said F.M. 549, a distance of 80.00 feet to a ½" iron rod found for corner;

THENCE South 88° 12' 49" West, a distance of 592.56 feet to a point for corner in the center line of creek;

THENCE generally in a Southerly direction along the center line of said creek as follows the following courses and distances:

South 28° 29' 01" East, a distance of 135.42 feet to a point for corner; South 21° 55' 03" West, a distance of 149.77 feet to a point for corner; South 27° 41' 32" West, a distance of 163.10 feet to a point for corner; South 00° 56' 37" East, a distance of 367.60 feet to a point for corner; North 88° 57' 17" East, a distance of 96.61 feet to a point for corner; South 51° 35' 27" East, a distance of 90.30 feet to a point for corner; South 10° 07' 36" East, a distance of 80.55 feet to a point for corner; South 15° 15' 18" West, a distance of 119.88 feet to a point for corner; South 71° 51' 06" West, a distance of 38.44 feet to a point for corner; South 50° 22' 26" West, a distance of 85.13 feet to a point for corner; South 14° 03' 43" East, a distance of 165.60 feet to a point for corner; South 18° 54' 27" East, a distance of 15.83 feet to a point for corner;

THENCE North 88° 12' 49" East, departing the center line of said creek, a distance of 586.01 feet to a ½" iron rod found for corner, said point being in the said West right-of-way line of F.M. 549

THENCE South 01° 02' 24" East, along the West right-of-way line of said F.M. 549, a distance of 80.01 feet to a ½" iron rod found for corner;

THENCE South 88° 12' 49" West, departing the West right-of-way line of said F.M. 549, a distance of 406.85 feet to a ½" iron rod found for corner;

Exhibit 'A': Legal Description

THENCE South 01° 47' 11" East, along the East line of said Rockwall Independent School District tract, a distance of 669.50 feet to a ½" iron rod found for corner, said point being the Southeast corner of said Rockwall Independent School District tract;


THENCE South 88° 12' 49" West, along the South line of said Rockwall Independent School district tract, a distance of 3698.29 feet to a ½" iron rod found for corner, said point being the Southwest corner of said Rockwall Independent School District tract, same point being in the East line of said John King Boulevard (State Highway 205 Bypass);

THENCE North 01° 35' 13" West, along the East line of said John King Boulevard (State Highway 205 Bypass), a distance of 1585.58 feet to a ½" iron rod found for corner, said point being the beginning of a curve to the right having a radius of 895.00 feet, a delta angle of 29° 24' 14", and a chord bearing and distance of North 13° 06' 54" East, 454.29 feet;

THENCE in a Northeasterly direction along said curve to the right and along the East line of said John King Boulevard (State Highway 205 Bypass), an arc distance of 459.31 feet to a ½" iron rod found for corner, said point being the beginning of a reverse curve to the left having a radius of 1005.00 feet, a delta angle of 04° 17' 37", and a chord bearing and distance of North 25° 40' 12" East, 75.29 feet;

THENCE in a Northeasterly direction along said curve to the left and along the East line of said John King Boulevard (State Highway 205 Bypass), an arc distance of 75.31 feet to the **PLACE OF BEGINNING** and containing 173.00 acres of computed land.

Exhibit 'B': Survey



Development Standards

All development occurring within the boundaries of the *Subject Property* shall conform to the development and land use standards contained in this Planned Development District ordinance. Development and land use standards not explicitly mentioned in this ordinance shall be governed by *Ordinance No. 20-02* and be subject to all pertinent development and land use standards for a Neighborhood Services (NS) District as specified by the Unified Development Code (UDC). All sections of the Unified Development Code (UDC) referenced in this section of the Planned Development District Ordinance shall be as is and as amended in the future.

C.1 PURPOSE.

The purpose of this Planned Development District is to provide provisions that control the development of a *Public or Private Primary School* or a *Public or Private Secondary School* with special conditions and requirements for ancillary land uses.

C.2 LAND USE AND DEVELOPMENT STANDARDS.

- (1) <u>Permitted Uses</u>. The permitted land uses for the <u>Subject Property</u> shall be as follows:
 - (a) Land Uses Permitted By-Right:
 - Public or Private Primary School (1) & (2)
 - Public or Private Secondary School (1) & (2)
 - Public Park or Playground
 - Track or Stadium (3)
 - (b) Land Uses Permitted by Specific Use Permit (SUP):
 - Temporary Education Building for a Public or Private School (4)
 - Accessory Building for Storage

Notes:

- (1): All ancillary land uses typically associated with the development of a <u>Public or Private Primary School</u> and/or <u>Public or Private Secondary School</u> -- as determined by the <u>Director of Planning and Zoning or his/her designee</u> -- shall be permitted on the <u>subject property</u> and be subject to approval through a site plan or amended site plan by the Planning and Zoning Commission. The Planning and Zoning Commission may require screening, wing walls, and/or other design elements to minimize the impacts of any ancillary land use.
- (2): Adequate pick-up and drop-off areas shall be provided to ensure that street traffic/neighborhood traffic is not impeded. This shall be determined by the Director of Planning and Zoning or his/her designee at the time of site plan.
- (3): For a *Track or Stadium* with a seating capacity of less than 1,000 people. For a *Tract or Stadium* with a seating capacity of 1,000 people or greater a Specific Use Permit (SUP) shall be required to be approved by the City Council pending a recommendation from the Planning and Zoning Commission.
- (4): This land uses shall be subject to the *Conditional Land Use Standards* contained in Article 04, *Permissible Uses*, of the Unified Development Code (UDC); however, special attention should be paid to the placement of any *Temporary Education Buildings* due to the residential adjacencies of the *Subject Property*. *Temporary Education Buildings* shall not be allowed in an established building setback or landscape buffer.
- (2) <u>Density and Dimensional Requirements</u>. Unless specifically provided by this Planned Development District ordinance, the density and dimensional standards

Z2022-014: Zoning Change (AG to PD) for RISD Page 6 Ordinance No. 22-XX; PD-XX

Development Standards

stipulated by the Neighborhood Services (NS) District and the SH-205 By-Pass Overlay (SH-205 BY OV) District, as specified by Article 05, *District Development Standards*, of the Unified Development Code (UDC) are applicable to all development of the *Subject Property*. All development shall also conform to the standards depicted in *Table 1*, which are as follows:

Table 1: Density and Dimensional Requirements

Minimum Lot Width	100'
Minimum Lot Depth	200'
Minimum Lot Area	1-Acre or 43,560 SF
Minimum Front Yard Setback (1), (2) & (3)	40'
Minimum Side Yard Setback	10'
Minimum Rear or Side Yard Setback (Adjacent to a Street)	40'
Minimum Rear or Side Yard Setback Adjacent to Residential	50'
Minimum Rear Yard Setback (4)	10'
Minimum Distance Between Buildings (5)	15'
Maximum Building Height ⁽⁶⁾	40'
Maximum Lot Coverage	40%
Minimum Required Landscaping	30%

General Notes:

- 1: No more than one (1) full row of parking (i.e. two [2] rows of parking with a drive aisle) shall be allowed between the primary building façade and the right-of-way of the adjacent street
- ²: The location of the *Front Yard Building Setback* as measured from the front property line.
- 3: The minimum front yard building setback shall be increased to 100-feet adjacent to John King Boulevard.
- 4: The location of the Rear Yard Building Setback as measured from the rear property line.
- 5: Zero (0) feet with a fire rated wall.
- 6: Building height may be increased up to 60-feet if approved through a Specific Use Permit (SUP) by the Planning and Zoning Commission and City Council.
- (3) <u>Architectural and Building Standards</u>. Unless specifically provided by this Planned Development District ordinance, the development standards stipulated by the Neighborhood Services (NS) District and the SH-205 By-Pass Overlay (SH-205 BY OV) District, as specified by Article 05, *District Development Standards*, of the Unified Development Code (UDC) are applicable to all development of the *Subject Property*. In addition, all buildings within the *Subject Property* shall incorporate complementary architectural styles, materials, and colors. Conformance to the intent of this requirement shall be reviewed by the Architectural Review Board (ARB) at the time of site plan.
- (4) <u>Landscaping and Hardscape Standards</u>. Unless specifically provided by this Planned Development District ordinance, the landscape and hardscape standards stipulated by the SH-205 By-Pass Overlay (SH-205 BY OV) District, as specified by Article 05, *District Development Standards*, and Article 08, *Landscape and Fence Standards*, of the Unified Development Code (UDC) are applicable to all development of the *Subject Property*. In addition, the landscape buffer requirements for the development of the *Subject Property* shall be as follows:
 - (a) <u>Landscape Buffer and Sidewalk (John King Boulevard)</u>. A minimum of a 50-foot landscape buffer shall be provided along John King Boulevard (*outside of and*

Z2022-014: Zoning Change (AG to PD) for RISD Page 7 Ordinance No. 22-XX; PD-XX

Exhibit 'C':Development Standards

beyond any required right-of-way dedication), and shall incorporate ground cover and shrubbery along the entire length of the frontage. Shrubbery shall have a minimum height of 30-inches. In addition, three (3) canopy trees and four (4) accent trees shall be planted per 100-feet of linear frontage. A meandering/curvilinear ten (10) foot trail shall be constructed within the 50-foot landscape buffer.

- (b) <u>Landscape Buffer and Sidewalk (FM-549)</u>. A minimum of a 30-foot landscape buffer shall be provided along FM-549 (outside of and beyond any required right-of-way dedication), and shall incorporate ground cover, a built-up berm and shrubbery along the entire length of the frontage. Berms and shrubbery shall have a minimum height of 30-inches. In addition, three (3) canopy trees and four (4) accent trees shall be planted per 100-feet of linear frontage. A six (6) foot trail shall be constructed within the 30-foot landscape buffer.
- (c) <u>Landscape Buffer for the Residential Adjacency Along the Northern Property Line</u>. The northern property line shall incorporate a minimum of a 20-foot landscape buffer that includes a berm and three (3) tiered screening (i.e. [1] a row of small to mid-sized shrubs, [2] a row of large shrubs or accent trees or a combination thereof, and [3] a row of canopy trees on a minimum of 20-foot centers) along the entire residential adjacency. Berms and shrubbery shall have a minimum height of 48-inches.
- (d) <u>Landscape Buffer for the Residential Adjacency Along the Southern Property Line</u>. The southern property line shall incorporate a minimum of a 20-foot landscape buffer that includes a berm and canopy trees planted on 20-foot centers along the entire residential adjacency.
- (5) <u>Variances</u>. The variance procedures and standards for approval that are set forth in the Unified Development Code (UDC) shall apply to any application for variances to this ordinance.

Z2022-014: Zoning Change (AG to PD) for RISD Page 8 Ordinance No. 22-XX; PD-XX



MEMORANDUM

TO: Mary Smith, City Manager

CC: Honorable Mayor and City Council

FROM: Ryan Miller, Director of Planning and Zoning

DATE: April 18, 2022

Z2022-015; ZONING CHANGE FROM AN AGRICULTURAL (AG) DISTRICT

SUBJECT: TO A PLANNED DEVELOPMENT FOR LIMITED NEIGHBORHOOD

SERVICES (NS) DISTRICT LAND USES

Attachments

Case Memo

Development Application

Location Map

HOA Notification Map

Neighborhood Notification Email

Property Owner Notification Map

Property Owner Notification List

Public Notice

Property Owner Notifications

Northeast Residential District

Zoning Exhibit

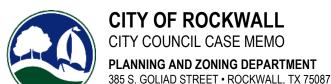
Draft Ordinance

Summary/Background Information

Hold a public hearing to discuss and consider a request by Robert Howman of Glenn Engineering Corp. on behalf of William Salee of the Rockwall Independent School District (RISD) for the approval of an ordinance for a *Zoning Change* from an Agricultural (AG) District to Planned Development District for limited Neighborhood Services (NS) District land uses for a 76.068-acre tract of land identified as Tracts 14-01 & 14-11 of the J. M. Glass Survey, Abstract No. 88, City of Rockwall, Rockwall County, Texas, zoned Agricultural (AG) District, generally located at the northwest corner of the intersection of FM-1141 and E. Quail Run Road, and take any action necessary (1st Reading).

Action Needed

The City Council is being asked to approve, approve with conditions or deny the requested Zoning Change.



PHONE: (972) 771-7745 • EMAIL: PLANNING@ROCKWALL.COM

TO: Mayor and City Council

DATE: April 18, 2022

APPLICANT: Robert Howman; Glenn Engineering Corp

CASE NUMBER: Z2022-015; Zoning Change Agricultural (AG) District to a Planned Development (PD) with

Neighborhood Services (NS) District

SUMMARY

Hold a public hearing to discuss and consider a request by Robert Howman of Glenn Engineering Corp. on behalf of William Salee of the Rockwall Independent School District (RISD) for the approval of a <u>Zoning Change</u> from an Agricultural (AG) District to a Planned Development (PD) District for Neighborhood Services (NS) District land uses for a 76.068-acre tract of land identified as Tracts 14-01 & 14-11 of the J. M. Glass Survey, Abstract No. 88, City of Rockwall, Rockwall County, Texas, zoned Agricultural (AG) District, generally located at the northwest corner of the intersection of FM-1141 and E. Quail Run Road, and take any action necessary.

BACKGROUND

On August 30, 1999, the subject property was annex by the City Council through *Ordinance No.* 99-33 [Case No. A1999-001]. At the time of annexation, the subject property was zoned Agricultural (AG) District. The subject property has been remained vacant since annexation.

PURPOSE

East:

On March 18, 2022, the applicant -- Robert Howman of Glenn Engineering Corp. -- submitted an application requesting to change the zoning of the subject property from an Agricultural (AG) District to a Planned Development District for Neighborhood Services (NS) District land uses and development standards. Specifically, the land uses and development standards were limited to only allow facilities for the Rockwall Independent School District (RISD).

ADJACENT LAND USES AND ACCESS

The subject property is located northwest corner of the intersection of FM-1141 and E. Quail Run Road. The land uses adjacent to the subject property are as follows:

North: Directly north of the subject property is the Dalton Ranch Subdivision, which consists of 151-lots on 62.33-acres and zoned Planned Development (PD-58) District. North of this subdivision is SH-276, which is identified as a TXDOT6D (i.e. Texas Department of Transportation, six [6] lane, divided roadway) on the City's Master Thoroughfare Plan contained in the OURHometown Vision 2040 Comprehensive Plan.

South: Directly south of the subject property is E Quail Run Road which is identified as a M4U (i.e. major collector, four [4] lane, undivided highway) on the City's Master Thoroughfare Plan contained in the OURHometown Vision 2040 Comprehensive Plan. Beyond this is the corporate limits of the City of Rockwall followed by several properties with single-family homes situated on them.

Directly east of the subject property is FM-1141 which is identified as a M4D (*i.e. major collector, four [4] lane, divided roadway*) on the City's Master Thoroughfare Plan contained in the OURHometown Vision 2040 Comprehensive Plan. East of this are two (2) tracts of land (*i.e. Tract 14 [48.267-acre] and Tract 4 [101.43-acre], Abstract No. A0088 of the JM Glass Survey*) which are zoned as Agriculture (AG) District.

West:

Directly west of the subject property is the Stoney Hollow Addition, which is zoned Single-Family 16 (SF-16). West of this is Gideon Grove which consists of 72-lots and zoned Planned Development 77 (PD-77). Beyond this is the Saddle Star Estates Subdivisions, which consists of 66-lots and zoned Planned Development 79 (PD-79). West of this is N. John King Boulevard, which is identified as a P6D (*i.e. principal arterial, six [6] lane, divided roadway*) on the City's Master Thoroughfare Plan contained in the OURHometown Vision 2040 Comprehensive Plan.

MAP 1: LOCATION MAP YELLOW: SUBJECT PROPERTY



CONFORMANCE TO CITY'S CODES

According to Subsection 04.03, of Article 05, *District Development Standards*, of the Unified Development Code (UDC), "(t)he Neighborhood Services (NS) District is a zoning district intended to provide limited retail land uses near neighborhoods for the purpose of supplying the day-to-day retail and personal service needs of residents." This section goes on to state that "(t)he Neighborhood Services (NS) District is typically located at limited corner locations on arterials in existing developments, and is intended to serve small service areas. Since these sites are typically... surrounded by residential development they can appear to be spot zones; however, the Comprehensive Plan acknowledges the need to create neighborhood units, which involve the need for limited retail and service uses in close proximity to neighborhoods. The Neighborhood Services (NS) District should not contain uses that create excessive amounts of traffic, noise, litter or that would not be conducive to residential adjacency. Due to the residential adjacency of this zoning district, increased landscaping and buffering requirements are necessary." In this case, the Neighborhood Services (NS) District is the base zoning district for the Planned Development District; however, the land uses will be limited to only allowing a: [1] *Public or Private Primary School*, [2] *Public or Private Secondary School*, [3] *Public Park or Playground*, and/or [4] *Track or Stadium*. In addition, the *Temporary Education Building for a Public or Private School* and *Accessory Building or Storage* land uses will be allowed through a Specific Use Permit (SUP). The purpose of selecting the Neighborhood Services (NS) District as the base zoning was because it is the lowest intensity non-residential

zoning district, but as stated previously staff has further restricted this district. A summary of the proposed density and dimensional requirements is as follows:

Table 1: Density and Dimensional Requirements

Minimum Lot Width	100'
Minimum Lot Depth	200'
Minimum Lot Area	1-Acre or 43,560 SF
Minimum Front Yard Setback (1) & (2)	30'
Minimum Side Yard Setback	10'
Minimum Rear or Side Yard Setback (Adjacent to a Street)	30'
Minimum Rear Yard Setback (3)	10'
Minimum Distance Between Buildings (4)	15'
Maximum Building Height (5)	40'
Maximum Lot Coverage	40%
Minimum Required Landscaping	30%

General Notes:

- 1: No more than one (1) full row of parking (i.e. two [2] rows of parking with a drive aisle) shall be allowed between the primary building façade and the right-of-way of FM-1141 and Quail Run Road.
- 2: The location of the *Front Yard Building Setback* as measured from the front property line.
- 3: The location of the *Rear Yard Building Setback* as measured from the rear property line.
- 4: Zero (0) feet with a fire rated wall.
- 5: Building height may be increased up to 60-feet if approved through a Specific Use Permit (SUP) by the Planning and Zoning Commission and City Council.

If this zoning change is approved and when the subject property is developed, the development will be required to conform to provide three (3) tiered screening adjacent to all residential properties and conform to all the requirements of the Unified Development Code (UDC), the International Building Code (IBC), the Rockwall Municipal Code of Ordinances, and any other applicable local, state or federal requirements.

CONFORMANCE WITH OURHOMETOWN VISION 2040 COMPREHENSIVE PLAN

According to the *Land Use Plan* contained in the OURHometown Vision 2040 Comprehensive Plan, the subject property is situated within *Northeast Residential District* and is designated for *Quasi-Public* land uses. The *Land Use Designations* section of the plan state that, "(t)he *Quasi-Public* land use is for land uses that are operated by a private non-profit educational, religious, recreational, charitable, or medical institution having the purpose primarily of serving the general public." For the Planning and Zoning Commission and City Council's review, staff has included excerpts from the Comprehensive Plan showing the *Land Use Plan* and *District Strategies* for the *Northeast Residential District*. In this case, the applicant's request would be better classified under the *Public* land use designation. According to the Comprehensive Plan "(t)he *Public* land use designation includes uses that are operated exclusively by a public body that serve the public's health, safety or general welfare." Staff should point out that while the Rockwall Independent School District (RISD) generally conforms with the *Quasi-Public* land use examples and the two land uses (*Public and Quasi-Public*) are very similar in nature, the *Public* land use designation is intended for public agencies. Based on this, the proposed zoning change will require the City Council to amend the Future Land Use Map from a *Quasi-Public* land use designation to a *Public* land use. This has been added to the *Conditions of Approval* for this case.

INFRASTRUCTURE

Based on the proposed request, the following infrastructure is required to be constructed to provide adequate public services for any development of the subject property:

(1) <u>Roadways</u>. A Traffic Impact Analysis (TIA) will be required at the time the civil engineering is submitted. At the time of development, the developer shall verify the right-of-way width of FM-1141 to ensure there is 65-feet of right-of-way from the centerline of the roadway. Depending on the Traffic Impact Analysis (TIA), FM-1141 could require turn lanes and acceleration/deceleration lanes to be constructed. In addition, the developer shall verify the right-of-way width of E. Quail Run Road to ensure that there is a 32.50-feet of right-of-way from the centerline of the roadway. A minimum of a 24-foot concrete roadway shall be constructed along E. Quail Run Road; however, this roadway may need to be expanded

depending on the Traffic Impact Analysis (TIA). The applicant is also responsible for constructing a 45-foot *back-of-curb to back-of-curb* concrete roadway in a 65-foot right-of-way for the extension of Panhandle Drive from its current dead end location to E. Quail Run Road. Any additional right-of-way necessary to establish a 65-foot right-of-way for North County Lane shall be dedicated, and this roadway must be expanded to be a 45-foot *back-of-curb to back-of-curb* concrete street.

- (2) <u>Water</u>. A twelve (12) inch water line will need to be constructed in the Panhandle Drive right-of-way to the south property line and along North Country Lane to connect to FM-1141.
- (3) <u>Wastewater</u>. The developer shall be required to pay all applicable pro-rata agreements at the time of site/civil approval.
- (4) Drainage. Detention will be required and sized per the required detention study.

STAFF ANALYSIS

The proposed zoning change is in conformance with the Planned Development District standards and with the underlying zoning of Neighborhood Services (NS) District as defined by the Unified Development Code (UDC). In addition, the change appears to conform to the policies and guidelines of the OURHometown Vision 2040 Comprehensive Plan; however, zoning is a discretionary decision for the City Council pending a recommendation from the Planning and Zoning Commission.

NOTIFICATIONS

On March 25, 2022, staff mailed 128 notices to property owners and occupants within 500-feet of the subject property. Staff also notified the Stoney Hollow and Dalton Ranch Homeowner's Associations (HOAs), which were the only Homeowner's Associations (HOAs) or Neighborhood Organizations within 1,500-feet of the subject property participating in the Neighborhood Notification Program. Additionally, staff posted a sign on the subject property, and advertised the public hearings in the Rockwall Herald Banner as required by the Unified Development Code (UDC). At the time this report was drafted, staff had received two (2) property owner notifications from two (2) property owners within the 500-foot notification buffer in opposition of the applicant's request and one (1) property owner notifications from one (1) property owner within the 500-foot notification buffer in favor of the applicants request.

CONDITIONS OF APPROVAL

If the City Council chooses to approve of the applicant's request to rezone the subject property from an Agricultural (AG) District to a Panned Development (PD) District for Neighborhood Services (NS) District land uses, then staff would propose the following conditions of approval:

- (1) All staff comments provided by the Planning, Engineering and Fire Department must be addressed prior to the submittal of engineering plans;
- (2) By approving this zoning change, the City Council will effectively be approving changes to the Comprehensive Plan and Future Land Use Map. Specifically, this will change the designation of the subject property from a *Quasi-Public* designation to a *Public* designation; and,
- (3) The applicant shall be responsible for maintaining compliance with the Planned Development District ordinance; and
- (4) Any construction resulting from the approval of this <u>Zoning Change</u> shall conform to the requirements set forth by the Unified Development Code (UDC), the International Building Code (IBC), the Rockwall Municipal Code of Ordinances, city adopted engineering and fire codes and with all other applicable regulatory requirements administered and/or enforced by the state and federal government.

PLANNING AND ZONING COMMISSION

On April 12, 2022, the Planning and Zoning Commission approved a motion to recommend approval of the <u>Zoning Change</u> by a vote of 6-0, with Commissioner Conway absent.



NOTARY PUBLIC IN AND FOR THE STATE OF TEXAS

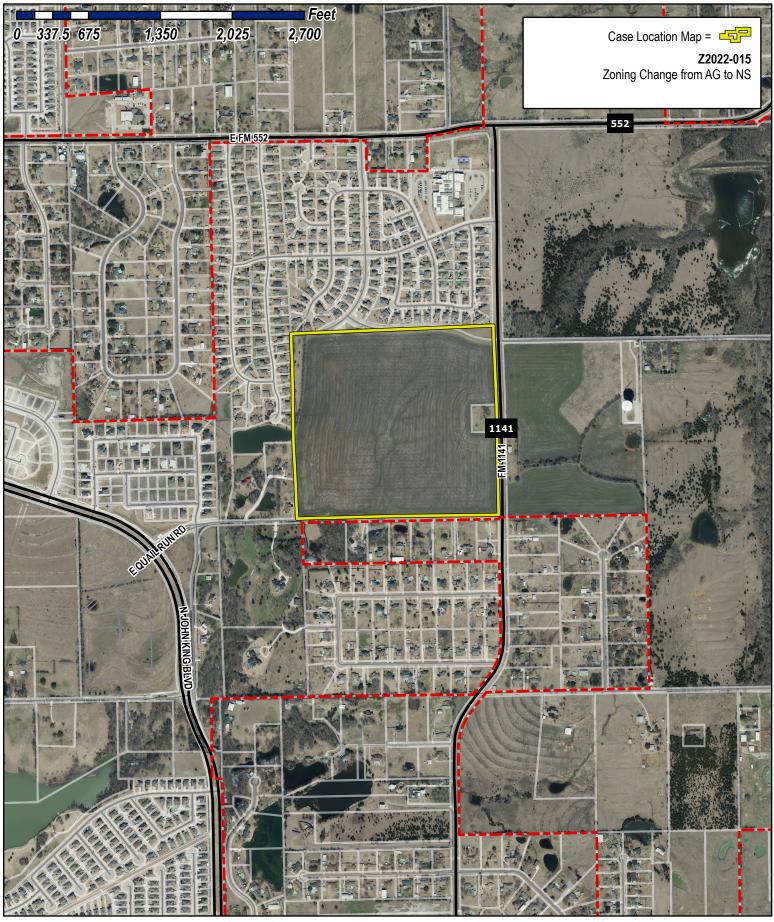
DEVELOPMENT APPLICATION

City of Rockwall
Planning and Zoning Department
385 S. Goliad Street
Rockwall, Texas 75087

	NG & ZONING CASE NO.	
CITY	THE APPLICATION IS NOT CONSIDERED ACCEPTED BY THE ITIL THE PLANNING DIRECTOR AND CITY ENGINEER HAVE BELOW.	
DIREC	OR OF PLANNING:	
CITY	GINEER:	

	rtookwan, roxao r	3001	CITY	ENGINEER:		
PLEASE CHECK THE A	PPROPRIATE BOX BELOW	TO INDICATE THE TYPE O	F DEVELOPMENT REC	QUEST [SELECT ONLY ONE I	30 <i>X]:</i>	
☐ PRELIMINARY P☐ FINAL PLAT (\$300.00 ☐ AMENDING OR N☐ PLAT REINSTAT SITE PLAN APPLIC ☐ SITE PLAN (\$250	\$100.00 + \$15.00 ACRE) 1 LAT (\$200.00 + \$15.00 ACR 00.00 + \$20.00 ACRE) 1 0 + \$20.00 ACRE) 1 MINOR PLAT (\$150.00) EMENT REQUEST (\$100.00)	☐ SPECIFIC US ☐ PD DEVELOF OTHER APPLIC. ☐ TREE REMO ☐ VARIANCE R NOTES: 1: IN DETERMINING T PER ACRE AMOUNT. 2: A \$1,000.00 FEE N	NGE (\$200.00 + \$15.00 ACR! E PERMIT (\$200.00 + \$15.00 PMENT PLANS (\$200.00 + \$1! ATION FEES:	ACRE) 1 & 2 5.00 ACRE) 1 ONS (\$100.00) 2 REAGE WHEN MULTIPLYING E ACRE, ROUND UP TO ONE (1) ON FEE FOR ANY REQUEST	ACRE. I THAT
PROPERTY INFO	RMATION [PLEASE PRIN	тј				
ADDRESS						
SUBDIVISION	Rockwall High	School 9th Grade	Center	LOT 1	BLOCK 1	
GENERAL LOCATION	at the northwest	corner of Quail R	un Road and F	M 1141		
ZONING, SITE PL	AN AND PLATTING	INFORMATION [PLEAS	E PRINT]			
CURRENT ZONING	AG		CURRENT USE	PUBLIC SCHOOL		
PROPOSED ZONING	NEIGHBORHOOD	SERVICES	PROPOSED USE	PUBLIC SCHOOL		
ACREAGE	76	LOTS [CURRENT]	1	LOTS [PROPOSI	ED] 1	
SITE PLANS AND PLATS: BY CHECKING THIS BOX YOU ACKNOWLEDGE THAT DUE TO THE PASSAGE OF HB3167 THE CITY NO LONGER HAS FLEXIBILITY WITH REGARD TO ITS APPROVAL PROCESS, AND FAILURE TO ADDRESS ANY OF STAFF'S COMMENTS BY THE DATE PROVIDED ON THE DEVELOPMENT CALENDAR WILL RESULT IN THE DENIAL OF YOUR CASE. OWNER/APPLICANT/AGENT INFORMATION [PLEASE PRINT/CHECK THE PRIMARY CONTACT/ORIGINAL SIGNATURES ARE REQUIRED]						
	Rockwall Independent School I	-	APPLICANT	Glenn Engineering Corp.	ARE REQUIRED	
CONTACT DEDOCAL	William Salee - Executive Direc		CONTACT PERSON	Robert Howman		
	1191 T.L. Townsend Drive	tor or operations	ADDRESS	4500 Fuller Drive		
	TTO T T.E. TOWNSONG BIVE			Suite 220		
CITY, STATE & ZIP	Rockwall, Texas 75087		CITY, STATE & ZIP	Irving, Texas 75038		
DHONE	469-698-7031		PHONE	972-989-2174 cell		
E MAII	will.salee@rockwallisd.org		E-MAIL	rahowman@glennengineering.c	com	
NOTARY VERIFICATION [REQUIRED] BEFORE ME, THE UNDERSIGNED AUTHORITY, ON THIS DAY PERSONALLY APPEARED [OWNER] THE UNDERSIGNED, WHO STATED THE INFORMATION ON THIS APPLICATION TO BE TRUE AND CERTIFIED THE FOLLOWING:						
"I HEREBY CERTIFY THAT I AM THE OWNER FOR THE PURPOSE OF THIS APPLICATION; ALL INFORMATION SUBMITTED HEREIN IS TRUE AND CORRECT; AND THE APPLICATION FEE OF \$						
GIVEN UNDER MY HAND	AND SEAL OF OFFICE ON THI	S THE DAY OF	, 20	<u>-</u>		
	OWNER'S SIGNATURE					

MY COMMISSION EXPIRES





City of Rockwall

Planning & Zoning Department 385 S. Goliad Street Rockwall, Texas 75032 (P): (972) 771-7745 (W): www.rockwall.com The City of Rockwall GIS maps are continually under development and therefore subject to change without notice. While we endeavor to provide timely and accurate information, we make no guarantees. The City of Rockwall makes no warranty, express or implied, including warranties of merchantability and fitness for a particular purpose. Use of the information is the sole responsibility of the user.

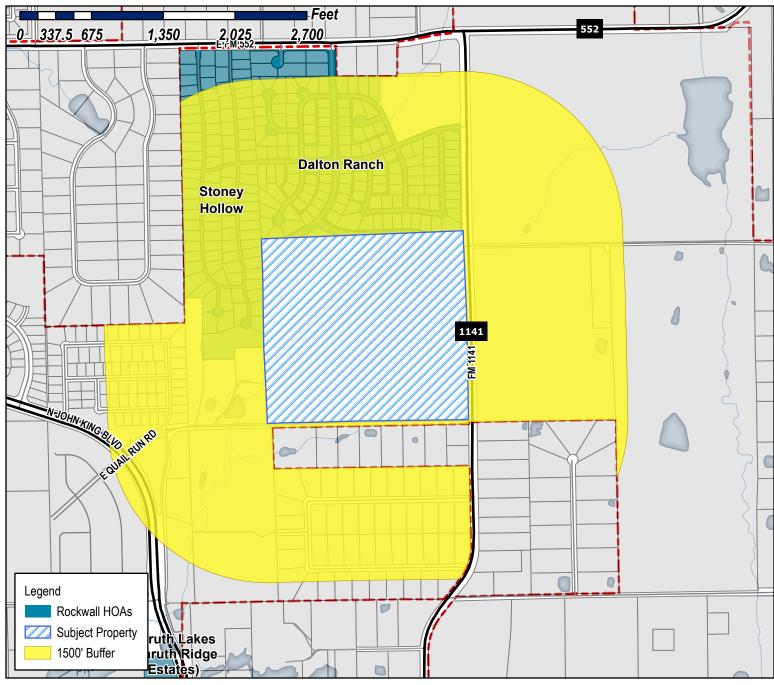




City of Rockwall

Planning & Zoning Department 385 S. Goliad Street Rockwall, Texas 75087 (P): (972) 771-7745 (W): www.rockwall.com The City of Rockwall GIS maps are continually under development and therefore subject to change without notice. While we endeavor to provide timely and accurate information, we make no guarantees. The City of Rockwall makes no warranty, express or implied, including warranties of merchantability and fitness for a particular purpose. Use of the information is the sole responsibility of the user.





Case Number: Z2022-015

Case Name: Zoning Change from AG to NS

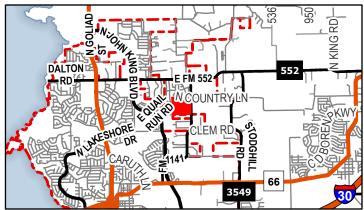
Case Type: Zoning

Zoning: Agricultural (AG) District

Case Address: NWC of Quail Run Road and FM 1141

Date Saved: 3/18/2022

For Questions on this Case Call (972) 771-7745



From: Gamez, Angelica

Cc: Miller, Ryan; Lee, Henry; Ross, Bethany

Subject: Neighborhood Notification Program [Z2022-015]

 Date:
 Friday, March 25, 2022 9:02:40 AM

 Attachments:
 Public Notice (03.23.2022).pdf HOA Map Z2022-015.pdf

HOA/Neighborhood Association Representative:

Per your participation in the <u>Neighborhood Notification Program</u>, you are receiving this notice to inform your organization that a zoning case has been filed with the City of Rockwall that is located within 1,500-feet of the boundaries of your neighborhood. As the contact listed for your organization, you are encouraged to share this information with the residents of your subdivision. Please find the attached map detailing the property requesting to be rezoned in relation to your subdivision boundaries. Additionally, below is the summary of the zoning case that will be published in the Rockwall Herald Banner on <u>March 25, 2022</u>. The Planning and Zoning Commission will hold a public hearing on <u>Tuesday</u>, <u>April 12, 2022 at 6:00 PM</u>, and the City Council will hold a public hearing on <u>Monday</u>, <u>April 18, 2022 at 6:00 PM</u>. Both hearings will take place at 6:00 PM at City Hall, 385 S. Goliad, Rockwall, TX 75087.

All interested parties are encouraged to submit public comments via email to Planning@rockwall.com at least 30 minutes in advance of the meeting. Please include your name, address, and the case number your comments are referring to. These comments will be read into the record during each of the public hearings. Additional information on all current development cases can be found on the City's website:

https://sites.google.com/site/rockwallplanning/development/development-cases.

Z2022-015: Zoning Change from AG to NS

Hold a public hearing to discuss and consider a request by Robert Howman of Glenn Engineering Corp. on behalf of William Salee of the Rockwall Independent School District (RISD) for the approval of a Zoning Change from an Agricultural (AG) District to Neighborhood Services (NS) District for a 76.068-acre tract of land identified as Tracts 14-01 & 14-11 of the J. M. Glass Survey, Abstract No. 88, City of Rockwall, Rockwall County, Texas, zoned Agricultural (AG) District, generally located at the northwest corner of the intersection of FM-1141 and E. Quail Run Road, and take any action necessary.

Thank you,

Angelica Gamez

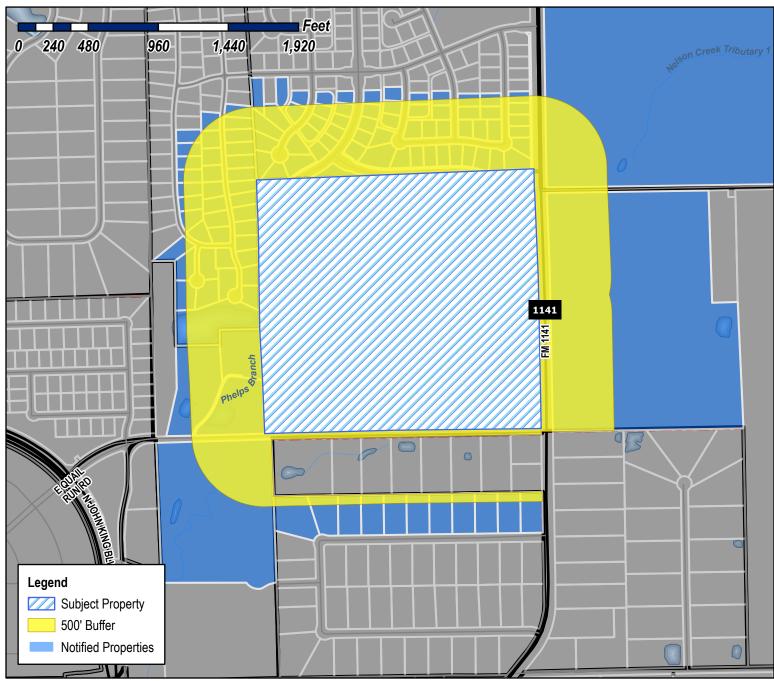
Planning & Zoning Coordinator City of Rockwall 972.771.7745 Office 972.772.6438 Direct http://www.rockwall.com/planning/



City of Rockwall

Planning & Zoning Department 385 S. Goliad Street Rockwall, Texas 75087 (P): (972) 771-7745 (W): www.rockwall.com The City of Rockwall GIS maps are continually under development and therefore subject to change without notice. While we endeavor to provide timely and accurate information, we make no guarantees. The City of Rockwall makes no warranty, express or implied, including warranties of merchantability and fitness for a particular purpose. Use of the information is the sole responsibility of the user.





Case Number: Z2022-015

Case Name: Zoning Change from AG to NS

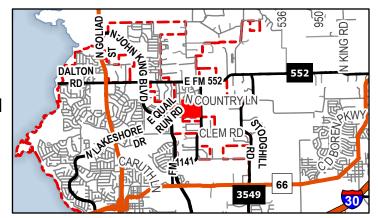
Case Type: Zoning

Zoning: Agricultural (AG) District

Case Address: NWC of Quail Run Road and FM 1141

Date Saved: 3/18/2022

For Questions on this Case Call (972) 771-7745



GERLACH CHRISS AND RON FAMILY TRUST RONALD ROBERT GERLACH SOLE TRUSTEE 13435 ROANE CIR NORTH TUSTIN, CA 92705

LARRIVIERE MICHAEL R & LISA J 1425 E QUAIL RUN RD ROCKWALL, TX 75087 TULLY DOYL C & VONETTE S 1435 E QUAIL RUN RD ROCKWALL, TX 75087

QUALICO DEVELOPMENTS (US), INC 14400 THE LAKES BLVD BUILDING C, SUITE 200 AUSTIN, TX 78660 NALLEY MICHAEL R & LORI D 1445 E QUAIL RUN RD ROCKWALL, TX 75087 BELL BRYAN & PRISCILLA 1660 E QUAIL RUN RD ROCKWALL, TX 75087

HUDDIN RYAN S AND JADA 1666 FM 1141 ROCKWALL, TX 75087 SPEER JOHN AND JULIE 1683 TANNERSON DR ROCKWALL, TX 75087

STEPHEN VALENTINE 1687 TANNERSON DR ROCKWALL, TX 75087

COX GERALD GLEN AND ROSALBA CARRASCO 1800 E QUAIL RUN RD ROCKWALL, TX 75087 LAWHORN DAVID AND STEPHANIE 1819 TRAIL DR ROCKWALL, TX 75087 CARLSON KELLY BRYAN 1821 TRAIL DR ROCKWALL, TX 75087

DE LAURA MELVIN ROY 1823 TRAIL DR ROCKWALL, TX 75087 GARTH AARON MICHAEL & MEGAN L 1824 TRAIL DRIVE ROCKWALL, TX 75087 OLIVER STEVEN AND CHRISTINE 1825 TRAIL DR ROCKWALL, TX 75087

HASS KELLY NEAL & AMANDA COURTNEY 1826 TRAIL DR ROCKWALL, TX 75087 HASS KELLY NEAL & COURTNEY DUNCAN HASS 1826 TRAIL DR ROCKWALL, TX 75087 HAURY JEFFREY H 1827 TRAIL DR ROCKWALL, TX 75087

WATLINGTON DAVID & SHERRY 1828 TRAIL DR ROCKWALL, TX 75087 HERNANDEZ JOHN E AND CECILE 1829 TRAIL DRIVE ROCKWALL, TX 75087 WEIR JAMES B & CRYSTAL 1831 TRAIL DR ROCKWALL, TX 75087

OLIVER MICHAEL 1832 TRAIL DRIVE ROCKWALL, TX 75087 MILLER ANGELA KAY & JOHN RAY 1833 TRAIL DRIVE ROCKWALL, TX 75087 FOSTER BRIAN AND DEIDRE 1834 TRAIL DRIVE ROCKWALL, TX 75087

ALLEN JAMES JR & BARBARA A 1835 TRAIL DRIVE ROCKWALL, TX 75087 SANTOSO HARDJO AND SENDYTIAWATI KURNIAWAN 1836 TRAIL DR ROCKWALL, TX 75087

REAMSBOTTOM DELAYNE 1837 TRAIL DRIVE ROCKWALL, TX 75087

FLANNERY SHEILA S & WILLIAM J III JOINT TENANTS W/RIGHT SURVIVORSHIP 2095 E QUAIL RUN RD ROCKWALL, TX 75087

FREDERICK CURTIS 2181 E QUAIL RUN RD ROCKWALL, TX 75087 SELF CRAIG & CHRISTINA 2249 E QUAIL RUN RD ROCKWALL, TX 75087

RICHARDSON FRANKLIN AND JENNIFER 2343 EAST QUAIL RUN ROAD ROCKWALL, TX 75087	COX ROBERT & BEVERLY 2356 SADDLEBROOK LN ROCKWALL, TX 75087
BERGER KEVIN M & DEBBIE R 2364 SADDLEBROOK LN ROCKWALL, TX 75087	STELZER WADE L & MISTY M 2368 SADDLEBROOK LN ROCKWALL, TX 75087
FINCH PATRICIA A 2374 SANDSTONE ROCKWALL, TX 75087	BASHAM ERIC B 2376 SADDLEBROOK LN ROCKWALL, TX 75087
DEFEBAUGH WALTER W & DAWN A 2380 SADDLEBROOK LN ROCKWALL, TX 75087	GRAY RYAN D AND MARISA C 2384 SADDLEBROOK LN ROCKWALL, TX 75087
THORMAHLEN KARL M SR & ETUX 2392 SADDLEBROOK LN ROCKWALL, TX 75087	MINNICH SHAWN C & WENDY A 2396 SADDLEBROOK LN ROCKWALL, TX 75087
STONEY HOLLOW OWNERS ASSOC C/O LONE STAR ASSOC MGMT 2500 LEGACY DR STE 220 FRISCO, TX 75034	GAERTNER BRIAN & DOLORES 2580 COBBLESTONE DRIVE ROCKWALL, TX 75087
2594COBBLESTONEDR ROCKWALL, TX 75087	NEWBAUER AARON M AND MONICA VALORIE 2605 COBBLESTONE ROCKWALL, TX 75087
	BERGER KEVIN M & DEBBIE R 2364 SADDLEBROOK LN ROCKWALL, TX 75087 FINCH PATRICIA A 2374 SANDSTONE ROCKWALL, TX 75087 DEFEBAUGH WALTER W & DAWN A 2380 SADDLEBROOK LN ROCKWALL, TX 75087 THORMAHLEN KARL M SR & ETUX 2392 SADDLEBROOK LN ROCKWALL, TX 75087 STONEY HOLLOW OWNERS ASSOC C/O LONE STAR ASSOC MGMT 2500 LEGACY DR STE 220 FRISCO, TX 75034

GREEN LINDA LAMINACK & TOMMY FAGAN 2731 STONEY HOLLOW LANE ROCKWALL, TX 75087

EDWARDS JUSTIN W & STEPHANIE A

2608 COBBLESTONE DRIVE

ROCKWALL, TX 75087

MARTINEZ ALFONSO & RITA 2732 COBBLESTONE DRIVE ROCKWALL, TX 75087

SIVINSKI JOSEPH & LUANNE

2685 STONEY HOLLOW LANE

ROCKWALL, TX 75087

KAYE MICHAEL & TRACY 2737 COBBLESTONE DR ROCKWALL, TX 75087

AVERY SCOT AND DENA

2730 STONEY HOLLOW LANE

ROCKWALL, TX 75087

TRIMPE KEITH A & DARLENE J 2744 COBBLESTONE DR ROCKWALL, TX 75087 JENNINGS CODY D 2744 STONEY HOLLOW LANE ROCKWALL, TX 75087 GERLACH CHRISS AND RON FAMILY TRUST RONALD ROBERT GERLACH SOLE TRUSTEE 2749 COBBLESTONE DR ROCKWALL, TX 75087

JABLONSKY JOSEPH GLOVER
2754 COBBLESTONE DR
ROCKWALL, TX 75087

ESTRADA CASSANDRA 2759 COBBLESTONE DRIVE ROCKWALL, TX 75087 HAI LE & KHANH T TO 2760 STONEY HOLLOW LN ROCKWALL, TX 75087

CARTER TERRY L & LAURA C
2764 COBBLESTONE DR
ROCKWALL, TX 75087

CRAIGWELL KIMBERLY A 2769 COBBLESTONE DRIVE ROCKWALL, TX 75087 MARTIN THOMAS AND MICHELLE 2770 STONEY HOLLOW LN ROCKWALL, TX 75087

HAMILL MICHAEL B AND JERRIE L 2774 COBBLESTONE DR ROCKWALL, TX 75087 SIMPSON RICHARD G 2780 STONEY HOLLOW LN ROCKWALL, TX 75087 MYERS JASON NICOLAS AND SHELLY COLLINS-SHOFFNER 2781 COBBLESTONE DRIVE ROCKWALL, TX 75087

GARRISON PHILIP B AND RUTH S 2784 COBBLESTONE DRIVE ROCKWALL, TX 75087 JOHNSON MARTHA 2790 STONEY HOLLOW LN ROCKWALL, TX 75087 HASS KELLY NEAL & COURTNEY DUNCAN HASS 2794COBBLESTONEDR ROCKWALL, TX 75087

GALBRAITH ANGELA J & CHRISTOPHER 2795 COBBLESTONE DR ROCKWALL, TX 75087 KNIGHT KLINTON AND LAUREN BUSHNELL 2800 STONEY HOLLOW LN ROCKWALL, TX 75087 GREEN KELLY AND
THOMAS F GREEN AND LINDA GREEN
2804 COBBLESTONE DRIVE
ROCKWALL, TX 75087

SYFERD DIXIE J 2809 COBBLESTONE DR ROCKWALL, TX 75087 REYNOLDS TRAVIS NEAL & WENDY B 2810 STONEY HOLLOW LN ROCKWALL, TX 75087 MORRILL MATTHEW L & JENNIFER M 2814 COBBLESTONE DR ROCKWALL, TX 75087

HODKINSON BRIAN AND LESLIE 2823 COBBLESTONE DR ROCKWALL, TX 75087 BARKER REX ALLEN 2824 COBBLESTONE DR ROCKWALL, TX 75087 HECTOR MURILLO AND BARBARA A MURILLO
REVOCABLE LIVING TRUST
HECTOR MURILLO AND BARBARA A MURILLOTRUSTEES
2834 COBBLESTONE DRIVE
ROCKWALL, TX 75087

ROCKWALL I S D 2852FM1141 ROCKWALL, TX 75087 WILLIE TIPHANNIE 2895 PANHANDLE DR ROCKWALL, TX 75087 ELLIS MICHAEL WILLIAM AND ANNIE 2905 PANHANDLE DRIVE ROCKWALL, TX 75087

PAYSON JEFFERY AND NOELLE 2906 PANHANDLE DR ROCKWALL, TX 75087 FLANERY DJUANA 2907 PANHANDLE DRIVE ROCKWALL, TX 75087 KIM BUNNA 2908 BROKEN SPOKE LN ROCKWALL, TX 75087

HURD ROBERT W & TAMARA L 2908 PANHANDLE DR ROCKWALL, TX 75087 SHINN LARRY GREGORY & DAWN RAE 2909 PAINTED PONY LN ROCKWALL, TX 75087 GRIFFITH DEAN A & STEPHEN 2909 PANHANDLE DRIVE ROCKWALL, TX 75087

LIPSEY RANDALL L AND KAREN	Μ
2910 BROKEN SPOKE LN	
ROCKWALL, TX 75087	

TARBET HOWARD F II AND JENNIFER L 2910 PANHANDLE DR ROCKWALL, TX 75087

HERNANDEZ JUSTIN 2911 PANHANDLE DRIVE ROCKWALL, TX 75087

RODRIQUEZ MONICA CANO & ISRAEL A JR
2912 BROKEN SPOKE LANE
ROCKWALL, TX 75087

BROCK MATTHEW M 2912 PANHANDLE DR ROCKWALL, TX 75087 FRANCIS SHELBY & KRISTI 2913 BROKEN SPOKE LANE ROCKWALL, TX 75087

BAILEY ROY A JR 2913 PAINTED PONY LN ROCKWALL, TX 75087 CAMPBELL JAKE C 2913 PANHANDLE DR ROCKWALL, TX 75087 KOZLOWSKI BRIAN STEPHEN & JULIE 2914 BROKEN SPOKE LANE ROCKWALL, TX 75087

BLOOMFIELD CORBEN P & MARCY A 2914 PAINTED PONY LN ROCKWALL, TX 75087 BURGETT BRENDA & LEE 2914 PANHANDLE DRIVE ROCKWALL, TX 75087 CONFIDENTIAL 2914 CHUCK WAGON DR ROCKWALL, TX 75087

MARTIN JEFFREY MICHAEL & ELIZABETH DIANE 2915 BROKEN SPOKE LANE ROCKWALL, TX 75087 OBUONG MIRIAM AKOTH AND REMIGUS IHEKWABA 2915 CHUCK WAGON DRIVE ROCKWALL, TX 75087

WHITLEY MICHAEL AND SANDRA 2915 PAINTED PONY LN ROCKWALL, TX 75087

CURRY JOANNA & SHAWN 2916 BROKEN SPOKE LN ROCKWALL, TX 75087 LOGWOOD DANA CELESTE 2916 CHUCK WAGON DR ROCKWALL, TX 75087 GOSS JOSEPH G JR & JENNIFER C 2916 PAINTED PONY LN ROCKWALL, TX 75087

HELMER BRAD C & JANA M 2917 CHUCK WAGON DR ROCKWALL, TX 75087 PAUL WILLIAM M & LINDA 2917 PAINTED PONY LANE ROCKWALL, TX 75087 STEGALL GENE & FRANCINE 2932 BARTON SPRINGS LN ROCKWALL, TX 75087

ALLEN TIM ROBERT JR & AMANDA LEIGH 2934 BARTON SPRINGS LN ROCKWALL, TX 75087 LEONARD SARA DIANA & MICHAEL KYLE 2935 BARTON SPRINGS LN ROCKWALL, TX 75087 SUKENIK JAMES H 2937 BARTON SPRINGS LANE ROCKWALL, TX 75087

ABRAHAM BRIAN P & VANESSA M 2938 BARTON SPRINGS LANE ROCKWALL, TX 75087 SIFUENTES TRACY AARON 2939 BARTON SPRINGS LANE ROCKWALL, TX 75087 COLE KRISTY 2941 BARTON SPRINGS LN ROCKWALL, TX 75087

JENNINGS JOSHUA AND JENNIFER 2942 BARTON SPRINGS LN ROCKWALL, TX 75087 ROBINS WAYNE & LORRAINE 2944 BARTON SPRINGS LN ROCKWALL, TX 75087 PARRISH RONALD BLANE & LINDA C 2945 BARTON SPRINGS LANE ROCKWALL, TX 75087 MILNER THOMAS & MICHELLE 2946 BARTON SPRINGS LN ROCKWALL, TX 75087 BOHN JEREMY ADAM & SHANNON 2947 BARTON SPRINGS LN ROCKWALL, TX 75087 BIETENDORF GUY ALAN & CYNTHIA KAYE 2948 BARTON SPRINGS LANE ROCKWALL, TX 75087

CITY OF ROCKWALL 385 S GOLIAD ST ROCKWALL, TX 75087 DALTON RANCH OWNERS ASSOC C/O VISION COMMUNITIES MANAGEMENT INC 5757 ALPHA RD STE 680 DALLAS, TX 75240

ROCKWALL I S D 801 E WASHINGTON ST ROCKWALL, TX 75087

COX GERALD GLEN AND ROSALBA CARRASCO 815 T.L. TOWNSEND SUITE 101 ROCKWALL, TX 75087 DE LAURA MELVIN ROY P. O. BOX 1974 ROCKWALL, TX 75087 Property Owner and/or Resident of the City of Rockwall:

You are hereby notified that the City of Rockwall Planning and Zoning Commission and City Council will consider the following application:

Case No. Z2022-015: Zoning Change from AG to NS

Hold a public hearing to discuss and consider a request by Robert Howman of Glenn Engineering Corp. on behalf of William Salee of the Rockwall Independent School District (RISD) for the approval of a Zoning Change from an Agricultural (AG) District to Neighborhood Services (NS) District for a 76.068-acre tract of land identified as Tracts 14-01 & 14-11 of the J. M. Glass Survey, Abstract No. 88, City of Rockwall, Rockwall County, Texas, zoned Agricultural (AG) District, generally located at the northwest corner of the intersection of FM-1141 and E. Quail Run Road, and take any action necessary.

For the purpose of considering the effects of such a request, the Planning and Zoning Commission will hold a public hearing on <u>Tuesday, April 12, 2022 at 6:00 PM</u>, and the City Council will hold a public hearing on <u>Monday, April 18, 2022 at 6:00 PM</u>. These hearings will be held in the City Council Chambers at City Hall, 385 S. Goliad Street.

As an interested property owner, you are invited to attend these meetings. If you prefer to express your thoughts in writing please return the form to:

Bethany Ross

Rockwall Planning and Zoning Dept. 385 S. Goliad Street Rockwall, TX 75087

You may also email your comments to the Planning Department at planning@rockwall.com. If you choose to email the Planning Department please include your name and address for identification purposes.

Your comments must be received by Monday, April 18, 2022 at 4:00 PM to ensure they are included in the information provided to the City Council.

Sincerely,

Ryan Miller, AICP

Director of Planning & Zoning





Director of Flatilling & Zoning	TO THE WEBSITE	
MORE INFORMATION ON THIS CASE CAN BE FOUND AT: https://sites.google.com/site/rockwallplanning/developm	ent/development-ca	ases
- · - PLEASE RETURN THE BELOW FORM - · - · - · - · - · - · - · - · - · -		
Case No. Z2022-015: Zoning Change from AG to NS		
Please place a check mark on the appropriate line below:		
☐ I am in favor of the request for the reasons listed below.		
☐ I am opposed to the request for the reasons listed below.		
Name:		
Address:		

Tex. Loc. Gov. Code, Sec. 211.006 (d) If a proposed change to a regulation or boundary is protested in accordance with this subsection, the proposed change must receive, in order to take effect, the affirmative vote of at least three-fourths of all members of the governing body. The protest must be written and signed by the owners of at least 20 percent of either: (1) the area of the lots or land covered by the proposed change; or (2) the area of the lots or land immediately adjoining the area covered by the proposed change and extending 200 feet from that area.

Case No. Z2022-015: Zoning Change from AG to NS

Please place a check mark on the appropriate line below:

☐ I am in favor of the request for the reasons listed below.

I am opposed to the request for the reasons listed below.

I am not in favor of NS zone that could include retail such as car wash, pet shop, dry cleaning etc. A school is being built on this land of I don't see how a retail space would sit in. 2 lane road can not handle traffic.

Name: Jake Campbell

Address: 2913 Panhandle Dr. Rockwall, TX 75087

Tex. Loc. Gov. Code, Sec. 211.006 (d) If a proposed change to a regulation or boundary is protested in accordance with this subsection, the proposed change must receive, in order to take effect, the affirmative vote of at least three-fourths of all members of the governing body. The protest must be written and signed by the owners of at least 20 percent of either: (1) the area of the lots or land covered by the proposed change; or (2) the area of the lots or land immediately adjoining the area covered by the proposed change and extending 200 feet from that area.

Please place a check mark on the appropriate line below:

| I am in favor of the request for the reasons listed below.

| I am opposed to the request for the reasons listed below.

| THE EXISTING ROADS CAN NOT SURFERT THE INCREASED
| TRAFFIC IN THE AREA AS IT IS: PLACENA A SUBJUCT
| I ASSET WITHOUT THE INCRESSORY OF GREADES WILL
| CAUSE ENVIRONMENT THE PROPRENT FOR THE ADJACONET NORMANDELLEUDS
| Name: JOHN SPEER

Case No. Z2022-015: Zoning Change from AG to NS

Tex. Loc. Gov. Code, Sec. 211.006 (d) If a proposed change to a regulation or boundary is protested in accordance with this subsection, the proposed change must receive, in order to take effect, the affirmative vote of at least three-fourths of all members of the governing body. The protest must be written and signed by the owners of at least 20 percent of either: (1) the area of the lots or land covered by the proposed change; or (2) the area of the lots or land immediately adjoining the area covered by the proposed change and extending 200 feet from that area.

Address: 1683 TANNERSON DRIVE, ROCKUM.

Case No. 22022-015: Zoning Change from AG to No
Please place a check mark on the appropriate line below:
am in favor of the request for the reasons listed below.
☐ I am opposed to the request for the reasons listed below.
WE KNEW They were building A school there before we bought the house.
Name: Royald B Purush / Linda C Parvish Address: 2945 BIANDER Springs 600

Tex. Loc. Gov. Code, Sec. 211.006 (d) If a proposed change to a regulation or boundary is protested in accordance with this subsection, the proposed change must receive, in order to take effect, the affirmative vote of at least three-fourths of all members of the governing body. The protest must be written and signed by the owners of at least 20 percent of either: (1) the area of the lots or land covered by the proposed change; or (2) the area of the lots or land immediately adjoining the area covered by the proposed change and extending 200 feet from that area.

11 NORTHEAST RESIDENTIAL DISTRICT

DISTRICT DESCRIPTION

The Northeast Residential District is characterized by its established lowdensity residential subdivisions and rural/estate style lots. This district is anticipated to be a future growth center for the City, having several large vacant tracts of land suitable for low-density, residential development. In addition, the City currently owns a large tract of land that will be a northern community park and serve this district in the future.

DISTRICT STRATEGIES

The Northeast Residential District being mostly an established residential district, is not anticipated to change or transition. The strategies for this district are:

- Estate and Rural Residential. The maintenance of the Estate and Rural Residential housing types are important to balancing the diversity of suburban lots to large lot housing within the City. These areas also provide rural reserves for the City and create a natural transition zone to the east, towards FM-3549.
- Suburban Residential. Any new Suburban Residential developments should include a mix of larger to mid-sized lots. Lots in these developments should not be smaller than existing Suburban Residential in this district.
- Infill Development. Residential infill development within this district should be compatible with the surrounding structures and should generally follow the guidelines for low density, suburban housing or rural/estate housing.
- 4 Neighborhood/Convenience Centers. The commercial in this district is intended to support the existing residential subdivisions and should be compatible in scale with the adjacent residential structures.
- John King Boulevard Trail Plan. A ten (10) foot hike/bike trail should be incorporated along John King Boulevard with rest stops and signage as indicated in Appendix 'B' of this Comprehensive Plan.


POINTS OF REFERENCE

- A. Stoney Hollow Subdivision
- B. Celia Hays Elementary School
- C. North Country Lane Park
- D. Saddlebrook Estates Subdivision
- E. Resthaven Funeral Home

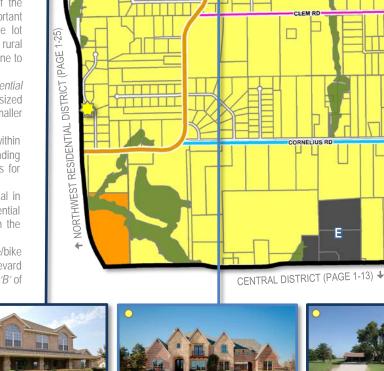
LAND USE PALETTES

- Current Land Use
- Future Land Use











↑ NORTHERN ESTATES DISTRICT (PAGE 1-24)

C





COMMERCIAL

RESIDENTIAL

MIXED USE

0.09%

99.91%

0.00%

1 Current Rural Residential

E

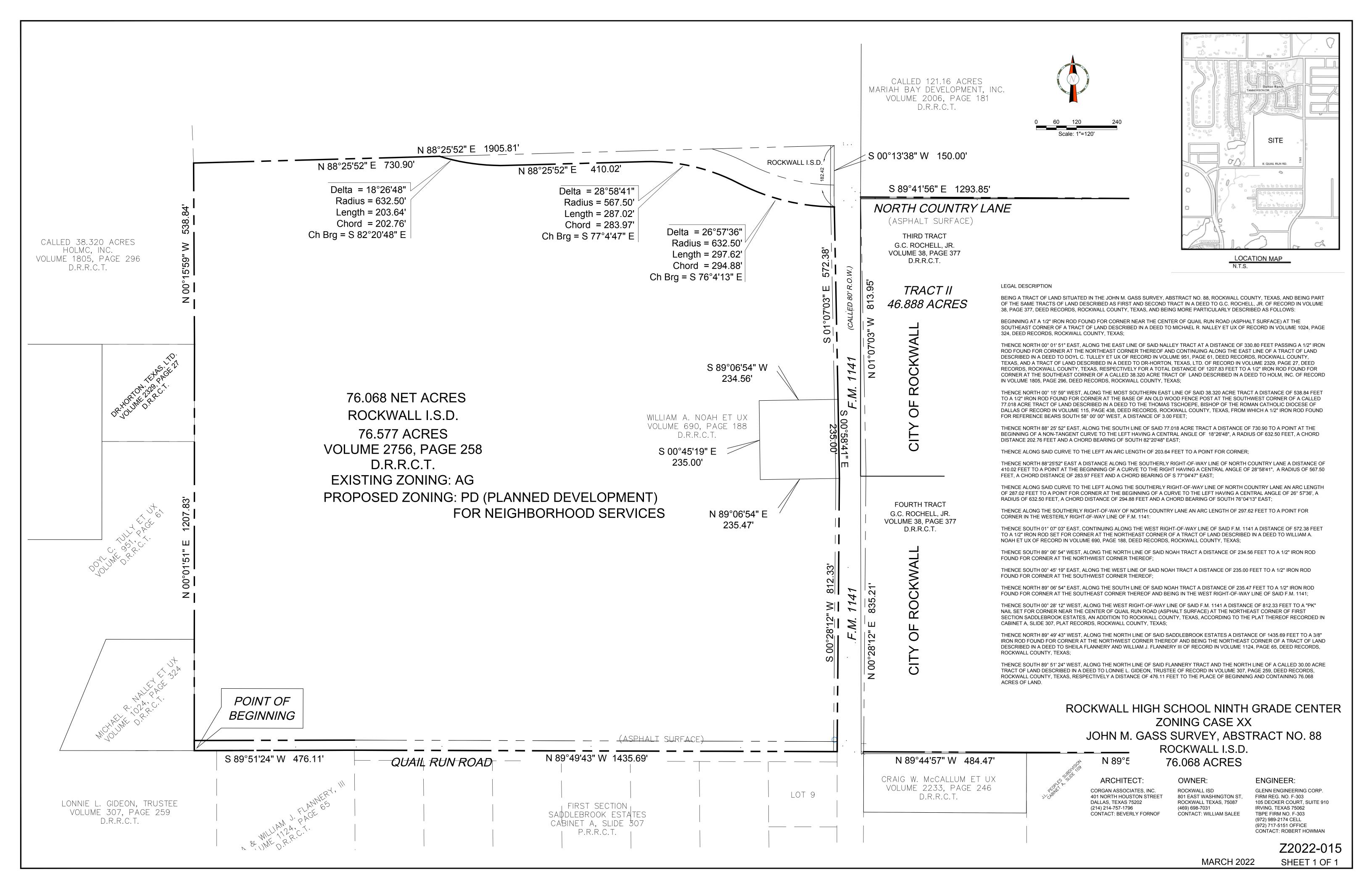
4.70% 00.08% 9.08% MINOR COLLECTOR M4U M4D 00.09% 99.91%

84.33%

2 Current Suburban Residential

00.17%

01.64%



CITY OF ROCKWALL

ORDINANCE NO. 22-XX

AN ORDINANCE OF THE CITY COUNCIL OF THE CITY OF ROCKWALL, TEXAS, AMENDING THE UNIFIED DEVELOPMENT CODE [ORDINANCE NO. 20-02] OF THE CITY OF ROCKWALL, AS HERETOFORE AMENDED, SO AS TO CHANGE THE ZONING FROM AGRICULTURAL DISTRICT TO (AG) A PLANNED DEVELOPMENT DISTRICT XX (PD-XX) FOR NEIGHBORHOOD SERVICES (NS) DISTRICT LAND USES ON THE SUBJECT PROPERTY, BEING A 76.068-ACRE TRACT OF LAND IDENTIFIED AS TRACTS 14-01 & 14-11 OF THE J. M. GLASS SURVEY, ABSTRACT NO. 88, CITY OF ROCKWALL, ROCKWALL COUNTY, TEXAS AND MORE FULLY DESCRIBED HEREIN BY EXHIBIT 'A' AND DEPICTED HEREIN BY EXHIBIT 'B'; PROVIDING FOR SPECIAL CONDITIONS; PROVIDING FOR A PENALTY OF FINE NOT TO EXCEED THE SUM OF TWO THOUSAND DOLLARS (\$2.000.00) FOR EACH OFFENSE; PROVIDING FOR A SEVERABILITY CLAUSE; PROVIDING FOR A REPEALER CLAUSE; PROVIDING FOR AN EFFECTIVE DATE.

WHEREAS, the City has received a request from Robert Howman of Glenn Engineering Corp. on behalf of William Salee of the Rockwall Independent School District (RISD) for a change in zoning from an Agricultural (AG) District to a Planned Development District for Neighborhood Services (NS) District land uses for a 76.068-acre tract of land identified as Tracts 14-01 & 14-11 of the J. M. Glass Survey, Abstract No. 88, City of Rockwall, Rockwall County, Texas, zoned Agricultural (AG) District, and more fully described in *Exhibit 'A'* and depicted in *Exhibit 'B'* of this ordinance, which hereinafter shall be referred to as the *Subject Property* and incorporated by reference herein; and

WHEREAS, the Planning and Zoning Commission of the City of Rockwall and the governing body of the City of Rockwall in compliance with the laws of the State of Texas and the ordinances of the City of Rockwall have given the requisite notices by publication and otherwise, and have held public hearings and afforded a full and fair hearing to all property owners generally and to all persons interested in and situated in the affected area, and in the vicinity thereof, and the governing body in the exercise of its legislative discretion, has concluded that the Unified Development Code [*Ordinance No. 20-02*] should be amended as follows:

NOW, THEREFORE, BE IT ORDAINED BY THE CITY COUNCIL OF THE CITY OF ROCKWALL, TEXAS:

SECTION 1. That the *Subject Property* shall be used only in the manner and for the purposes authorized by this Planned Development District Ordinance and the Unified Development Code [*Ordinance No. 20-02*] of the City of Rockwall as heretofore amended, as amended herein by granting this zoning change, and as may be amended in the future;

SECTION 2. That development of the *Subject Property* shall generally be in accordance with the *Development Standards*, outlined in *Exhibit 'C'* of this ordinance, attached hereto and incorporated herein by reference as *Exhibit 'C'*, which is deemed hereby to be a condition of approval of the amended zoning classification for the *Subject Property*;

SECTION 3. That the official zoning map of the City be corrected to reflect the changes in the

zoning described herein;

SECTION 4. That any person, firm, or corporation violating any of the provisions of this ordinance shall be deemed guilty of a misdemeanor and upon conviction shall be punished by a penalty of fine not to exceed the sum of *Two Thousand Dollars* (\$2,000.00) for each offense and each and every day such offense shall continue shall be deemed to constitute a separate offense;

SECTION 5. That if any section, paragraph, or provision of this ordinance or the application of that section, paragraph, or provision to any person, firm, corporation or situation is for any reason judged invalid, the adjudication shall not affect any other section, paragraph, or provision of this ordinance or the application of any other section, paragraph or provision to any other person, firm, corporation or situation, nor shall adjudication affect any other section, paragraph, or provision of the Unified Development Code, and the City Council declares that it would have adopted the valid portions and applications of the ordinance without the invalid parts and to this end the provisions for this ordinance are declared to be severable;

SECTION 6. The standards in this ordinance shall control in the event of a conflict between this ordinance and any provision of the Unified Development Code or any provision of the City Code, ordinance, resolution, rule, regulation, or procedure that provides a specific standard that is different from and inconsistent with this ordinance. References to zoning district regulations or other standards in the Unified Development Code (including references to the *Unified Development Code*), and references to overlay districts, in this ordinance or any of the Exhibits hereto are those in effect on the date this ordinance was passed and approved by the City Council of the City of Rockwall, Texas;

SECTION 7. That this ordinance shall take effect immediately from and after its passage;

PASSED AND APPROVED BY THE CITY COUNCIL OF THE CITY OF ROCKWALL, TEXAS, THIS THE 2nd DAY OF MAY, 2022.

ATTEST:	Kevin Fowler, <i>Mayor</i>
Kristy Teague, City Secretary	
APPROVED AS TO FORM:	
Frank J. Garza, <i>City Attorney</i>	
1 st Reading: <u>April 18, 2022</u>	

2nd Reading: May 2, 2022

Exhibit 'A' Legal Description

Being a tract of land situated in the JOHN M. GLASS SURVEY, ABSTRACT NO. 88, Rockwall County, Texas, and being part of the same tracts of land described as first and second tract in a deed to G.C. Rochell, Jr. of record in Volume 38, Page 377, Deed Records, Rockwall County, Texas, and being more particularly described as follows:

BEGINNING at a 1/2" iron rod found for corner near the center of Quail Run Road (asphalt surface) at the Southeast corner of a tract of land described in a deed to Michael R. Nalley et ux of record in Volume 1024, Page 324, deed Records, Rockwall County, Texas;

THENCE North 00° 01' 51" East, along the East line of said Nalley tract at a distance of 330.80 feet passing a 1/2" iron rod found for corner at the Northeast corner thereof and continuing along the East line of a tract of land described in a deed to Doyl C. Tulley et ux of record in Volume 951, Page 61, Deed Records, Rockwall County, Texas, and a tract of land described in a deed to DR-Horton, Texas, Ltd. of record in Volume 2329, Page 27, Deed Records, Rockwall County, Texas, respectively for a total distance of 1207.83 feet to a 1/2" iron rod found for corner at the Southeast corner of a called 38.320 acre tract of land described in a deed to Holm, Inc. of record in Volume 1805, Page 296, Deed Records, Rockwall County, Texas;

THENCE North 00° 15' 59" West, along the most Southern East line of said 38.320 acre tract a distance of 538.84 feet to a 1/2" iron rod found for corner at the base of an old wood fence post at the Southwest corner of a called 77.018 acre tract of land described in a deed to the Thomas Tschoepe, Bishop of the Roman Catholic Diocese of Dallas of record in Volume 115, Page 438, Deed Records, Rockwall County, Texas, from which a 1/2" iron rod found for reference bears South 58° 00' 00" West, a distance of 3.00 feet;

THENCE North 88° 25' 52" East, along the South line of said 77.018-acre tract a distance of 730.90 to a point at the beginning of a non-tangent curve to the left having a central angle of 18°26'48", a radius of 632.50 feet, a chord distance 202.76 feet and a chord bearing of South 82°20'48" East;

THENCE along said curve to the left an arc length of 203.64 feet to a point for corner;

THENCE North 88°25'52" East a distance along the Southerly right-of-way line of North Country Lane a distance of 410.02 feet to a point at the beginning of a curve to the right having a central angle of 28°58'41", a radius of 567.50 feet, a chord distance of 283.97 feet and a chord bearing of South 77°04'47" East;

THENCE along said curve to the left along the Southerly right-of-way line of North country lane an arc length of 287.02 feet to a point for corner at the beginning of a curve to the left having a central angle of 26° 57'36', a radius of 632.50 feet, a chord distance of 294.88 feet and a chord bearing of South 76°04'13" East;

THENCE along the Southerly right-of-way of North Country Lane an arc length of 297.62 feet to a point for

Corner in the Westerly right-0f-way line of F.M. 1141:

THENCE South 01° 07' 03" East, continuing along the West right-of-way line of said F.M. 1141 a distance of 572.38 feet to a 1/2" iron rod set for corner at the Northeast corner of a tract of land described in a deed to William A. Noah et ux of record in Volume 690, Page 188, Deed Records, Rockwall County, Texas;

Exhibit 'A' Legal Description

THENCE South 89° 06' 54" West, along the North line of said Noah tract a distance of 234.56 feet to a 1/2" iron rod found for corner at the Northwest corner thereof;

THENCE South 00° 45' 19" East, along the West line of said Noah tract a distance of 235.00 feet to a 1/2" iron rod found for corner at the Southwest corner thereof;


THENCE North 89° 06' 54" East, along the South line of said Noah tract a distance of 235.47 feet to a 1/2" iron rod found for corner at the Southeast corner thereof and being in the West right-of-way line of said F.M. 1141;

THENCE South 00° 28' 12" West, along the West right-of-way line of said F.M. 1141 a distance of 812.33 feet to a "PK" nail set for corner near the center of Quail Run Road (asphalt surface) at the Northeast corner of first section Saddlebrook Estates, an addition to Rockwall County, Texas, according to the plat thereof recorded in Cabinet A, Slide 307, Plat Records, Rockwall County, Texas;

THENCE North 89° 49' 43" West, along the North line of said Saddlebrook Estates a distance of 1435.69 feet to a 3/8" iron rod found for corner at the Northwest corner thereof and being the Northeast corner of a tract of land described in a deed to Sheila Flannery and William J. Flannery III of record in Volume 1124, Page 65, Deed Records, Rockwall County, Texas;

THENCE South 89° 51' 24" West, along the North line of said Flannery tract and the North line of a called 30.00-acre tract of land described in a deed to Lonnie L. Gideon, trustee of record in Volume 307, Page 259, Deed Records, Rockwall County, Texas, respectively a distance of 476.11 feet to the place of beginning and containing 76.068 acres of land.

Exhibit 'B': Survey



Development Standards

All development occurring within the boundaries of the *Subject Property* shall conform to the development and land use standards contained in this Planned Development District ordinance. Development and land use standards not explicitly mentioned in this ordinance shall be governed by *Ordinance No. 20-02* and be subject to all pertinent development and land use standards for a Neighborhood Services (NS) District as specified by the Unified Development Code (UDC). All sections of the Unified Development Code (UDC) referenced in this section of the Planned Development District Ordinance shall be as is and as amended in the future.

C.1 PURPOSE.

The purpose of this Planned Development District is to provide provisions that control the development of a *Public or Private Primary School* or a *Public or Private Secondary School* with special conditions and requirements for ancillary land uses.

C.2 LAND USE AND DEVELOPMENT STANDARDS.

- (1) <u>Permitted Uses</u>. The permitted land uses for the <u>Subject Property</u> shall be as follows:
 - (a) Land Uses Permitted By-Right:
 - Public or Private Primary School (1) & (2)
 - Public or Private Secondary School (1) & (2)
 - Public Park or Playground
 - Track or Stadium (3)
 - (b) Land Uses Permitted by Specific Use Permit (SUP):
 - Temporary Education Building for a Public or Private School (4)
 - Accessory Building for Storage

Notes:

- (1): All ancillary land uses typically associated with the development of a <u>Public or Private Primary School</u> and/or <u>Public or Private Secondary School</u> -- as determined by the <u>Director of Planning and Zoning or his/her designee</u> -- shall be permitted on the <u>subject property</u> and be subject to approval through a site plan or amended site plan by the Planning and Zoning Commission. The Planning and Zoning Commission may require screening, wing walls, and/or other design elements to minimize the impacts of any ancillary land use.
- (2): Adequate pick-up and drop-off areas shall be provided to ensure that street traffic/neighborhood traffic is not impeded. This shall be determined by the Director of Planning and Zoning or his/her designee at the time of site plan.
- (3): For a *Track or Stadium* with a seating capacity of less than 1,000 people. For a *Tract or Stadium* with a seating capacity of 1,000 people or greater a Specific Use Permit (SUP) shall be required to be approved by the City Council pending a recommendation from the Planning and Zoning Commission.
- (4): This land uses shall be subject to the *Conditional Land Use Standards* contained in Article 04, *Permissible Uses*, of the Unified Development Code (UDC); however, special attention should be paid to the placement of any *Temporary Education Buildings* due to the residential adjacencies of the *Subject Property*. *Temporary Education Buildings* shall not be allowed in an established building setback or landscape buffer.

Development Standards

<u>Density and Dimensional Requirements.</u> Unless specifically provided by this Planned Development District ordinance, the density and dimensional standards stipulated by the Neighborhood Services (NS) District, as specified by Article 05, *District Development Standards*, of the Unified Development Code (UDC) are applicable to all development of the *Subject Property*. All development shall also conform to the standards depicted in *Table 1*, which are as follows:

Table 1: Density and Dimensional Requirements

Minimum Lot Width	100'
Minimum Lot Depth	200'
Minimum Lot Area	1-Acre or 43,560 SF
Minimum Front Yard Setback (1) & (2)	30'
Minimum Side Yard Setback	10'
Minimum Rear or Side Yard Setback (Adjacent to a Street)	30'
Minimum Rear Yard Setback (3)	10'
Minimum Distance Between Buildings (4)	15'
Maximum Building Height ⁽⁵⁾	40'
Maximum Lot Coverage	40%
Minimum Required Landscaping	30%

General Notes:

- 1: No more than one (1) full row of parking (i.e. two [2] rows of parking with a drive aisle) shall be allowed between the primary building façade and the right-of-way of FM-1141 and Quail Run Road.
- 2: The location of the Front Yard Building Setback as measured from the front property line.
- 3: The location of the Rear Yard Building Setback as measured from the rear property line.
- 4: Zero (0) feet with a fire rated wall.
- 5: Building height may be increased up to 60-feet if approved through a Specific Use Permit (SUP) by the Planning and Zoning Commission and City Council.
- (2) <u>Architectural and Building Standards</u>. Unless specifically provided by this Planned Development District ordinance, the development standards stipulated by the Neighborhood Services (NS) District, as specified by Article 05, *District Development Standards*, of the Unified Development Code (UDC) are applicable to all development of the Subject Property.
- (3) <u>Landscaping and Hardscape Standards</u>. Unless specifically provided by this Planned Development District ordinance, the landscape and hardscape standards stipulated by Article 05, *District Development Standards*, and Article 08, *Landscape and Fence Standards*, of the Unified Development Code (UDC) are applicable to all development of the *Subject Property*. In addition, the landscape buffer requirements for the development of the *Subject Property* shall be as follows:
 - (a) Landscape Buffer and Sidewalk (FM-1141 and Quail Run Road). A minimum of a 30-foot landscape buffer shall be provided along FM-1141 and Quail Run Road (outside of and beyond any required right-of-way dedication), and shall incorporate ground cover, a built-up undulating berm and shrubbery along the entire length of the frontage. Berms and shrubbery shall have a minimum height of 30-inches. In addition, three (3) canopy trees and four (4) accent trees shall be planted per 100-feet of linear frontage. A meandering/curvilinear six (6) foot trail shall be constructed within the 30-foot landscape buffer.

Z2022-015: Zoning Change (AG to PD) for RISD Page 7 Ordinance No. 22-XX; PD-XX

Development Standards

- (b) Landscape Buffer and Sidewalk (North Country Lane and Panhandle Drive). A minimum of a ten (10) foot landscape buffer shall be provided along North Country Lane and Panhandle Drive (outside of and beyond any required right-of-way dedication), and shall incorporate ground cover, a built-up berm and shrubbery along the entire length of the frontage. Berms and shrubbery shall have a minimum height of 30-inches. In addition, one (1) canopy tree and one (1) accent tree shall be planted per 50-feet of linear frontage. A five (5) foot trail shall be constructed within the ten (10) foot landscape buffer.
- (c) Landscape Areas for the Remainder Lots on the Westside of Panhandle Drive and the Northside of N. Country Lane. The remainder lots that will exist on the westside of Panhandle Drive and northside of N. Country Lane shall incorporate heavy landscaping adjacent to the residential properties to the north and west of these properties. At a minimum a berm and three (3) tiered screening (i.e. [1] a row of small to mid-sized shrubs, [2] a row of large shrubs or accent trees or a combination thereof, and [3] a row of canopy trees on a minimum of 20-foot centers) shall be provided in these areas.
- (4) <u>Variances</u>. The variance procedures and standards for approval that are set forth in the Unified Development Code (UDC) shall apply to any application for variances to this ordinance.



MEMORANDUM

TO: Honorable Mayor and City Council Members

FROM: Mary Smith, City Manager

DATE: April 14, 2022

SUBJECT: Extension of Sewer Services in Lake Rockwall Estates (LRE)

In 2009, the City annexed the Lake Rockwall Estates (LRE) neighborhood into the City. For many years, a private water and sewer provider, Aqua America, served LRE residents. Aqua operated a package sewer plant on Horizon Road near County Line Road. We spent several years after annexation attempting to acquire the right to serve water and sewer to LRE. This included legislative efforts as well as direct negotiations, which ultimately led to our purchasing their systems in 2013. Aqua had to remove the Sewer Plant as a condition of the agreement and that was done shortly after the agreement was finalized.

The utilities in LRE are a hodge-podge of water and sewer mains that were built to a rural standard. Most of the water and sewer connections are to the back of the property in an easement unlike other neighborhoods with services to the street. There are several streets either completely or partially un-sewered. On those streets, septic systems are the norm. The lots are generally too small for the systems to function well and many lots are vacant and cannot get a permit for a system. These streets appear on the attached map and include all of Renee, Nicole, Russell, and parts of Wayne, Yvonne, and Evans. In all 261 lots, either has a septic system or are vacant.

County standards require 1.5 acres per building lot to support an on-site septic system. The City has worked with a few developments to lower that standard to about 1 acre. Other counties require .5 acre for the system. In the case of the LRE neighborhood, there are lots as small as 5,000 - 7,000 square feet with a septic system. Many of the systems are aged and failing resulting in complaints of odor and undesirable materials on the ground. There are also buildable lots in this part of the neighborhood that would support a stick-built home if they were on the City's sewer system.

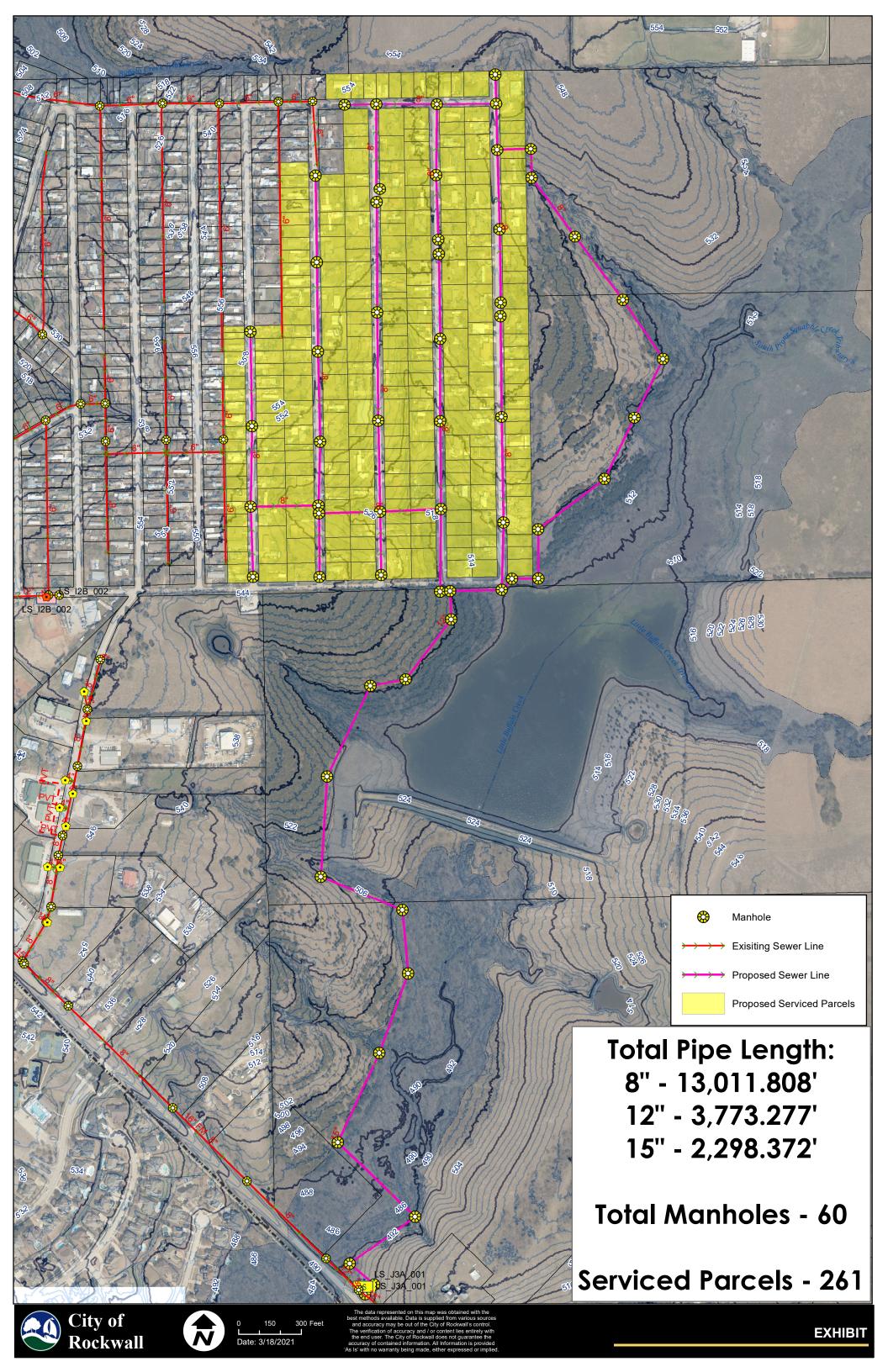
In 2021, the American Rescue Plan became law creating a program to provide infrastructure funds, which would allow us to remedy this situation. The Coronavirus State and Local Fiscal Recovery Funds (SLFRF) program provides funding to municipalities and counties based on population. Expenditure of the funds are limited to four areas, which include replacing lost revenues, responding to Covid 19, premium pay for certain employees, and most significantly "to invest in water, sewer, and broadband infrastructure".

The funds were sent automatically – all we had to do was say we wanted them rather than the more typical reimbursement basis. Treasury released the first tranche late last year and the second tranche will be released twelve months after the first. Entities receiving more than \$10 million must make quarterly reports of progress in expending the funds. The City of Rockwall is slated to receive \$11,370,401.64 in total. Funds must be obligated by December 31, 2024 and expended by December 31, 2026.

Staff and our consulting engineers have done a study to evaluate the sewer infrastructure in LRE and determined that installing sanitary sewer mains tied to the city's sewer system in this neighborhood would provide service to 223 lots and remove 159 active septic systems. The estimated project cost is \$9,500,000 based on the engineer's review of the scope of the project. We would propose to plan to use the federal funds to move forward with engineering plans for this project. The construction project would be subject to public bid and bid award by City Council later.

We are in the process of studying other areas of the City with septic systems to determine if we can use the remaining funds for this same purpose.

Staff requests Council consider approval of the engineering contract with Birkhoff, Hendricks, and Carter in the amount of \$744,920 to design the sanitary sewer system in the unserved area of Lake Rockwall Estates from the State and Local Fiscal Recovery Funds.



BIRKHOFF, HENDRICKS & CARTER, L.L.P. PROFESSIONAL ENGINEERS

Client: CITY OF ROCKWALL, TEXAS

Date: 29-Sep-21

Project: Little Buffalo Creek Trunk Sewer & LRE Sanitary Sewer

Conceptual Project Budget By: DBC

Project No. CntDev-Rockwall

ENGINEER'S OPINION OF CONSTRUCTION COST

Item No.	Description	Quantity	Unit		Price	Amount
General Project Description: - Proposed Little Buffalo Creek Trunk Sewer (approximately 4,700 linear feet (LF) 15-inch sanitary sewer) - Proposed Lake Rockwall Estates Sanitary Sewer Improvements (approximately 12,250 LF 8-inch sanitary sewer) - Proposed FM 3097 Lift Station No. 1 Improvements (upgrade to buildout capacity and expansion of site) - Proposed FM 3097 Lift Station No. 2 Improvements (upgrade to buildout capacity)						
1	Site/ROW Preparation, Clearing/Grubbing, Mobilization, Bonds & Insurance (5% Max)	1	L.S.	\$	150,000.00	\$ 150,000.00
LITTLE	BUFFALO CREEK TRUNK SEWER					
LBC1	Furnish & Install 15-inch PVC Sanitary Sewer by Open Cut	4,100	L.F.	\$	116.00	\$ 475,600.00
LBC2	Furnish & Install 15-inch PVC Sanitary Sewer by Other Than Open Cut in 24-inch Steel Encasement Pipe (Creek Crossing)	600	L.F.	\$	490.00	\$ 294,000.00
LBC3	Furnish & Install 5-foot Sanitary Sewer Manhole	14	Ea.	\$	12,500.00	\$ 175,000.00
LBC4	Furnish & Install Extra Depth of 5-foot Sanitary Sewer Manhole	30	V.F.	\$	380.00	\$ 11,400.00
LBC5	Furnish & Install Vent for Sanitary Sewer Manhole	5	Ea.	\$	1,250.00	\$ 6,250.00
LBC6	Connection to Existing Wet Well	1	L.S.	\$	3,000.00	\$ 3,000.00
LAKE R	OCKWALL ESTATES (LRE) SANITARY SEWER					
LRE1	Furnish & Install 8-inch PVC Sanitary Sewer by Open Cut	11,000	L.F.	\$	88.00	\$ 968,000.00
LRE2	Furnish & Install 8-inch PVC Sanitary Sewer by Other Than Open Cut in 16-inch Steel Encasement Pipe (Boring between Parcels, ROW to ROW)	1,250	L.F.	\$	390.00	\$ 487,500.00
LRE3	Furnish & Install 4-foot Sanitary Sewer Manhole	24	Ea.	\$	10,200.00	\$ 244,800.00
LRE4	Furnish & Install 5-foot Sanitary Sewer Manhole	10	Ea.	\$	12,500.00	\$ 125,000.00
LRE5	Furnish & Install Extra Depth of 5-foot Sanitary Sewer Manhole	50	V.F.	\$	380.00	\$ 19,000.00
LRE6	Abandonment of Existing Septic System Tank in-place	280	Ea.	\$	1,300.00	\$ 364,000.00
LRE7	Transfer and Reconnect Existing Sewer Service from on-site (septic) system to new Sanitary Sewer, including 4-inch PVC pipe, two-way cleanout, permits and connections (by liscensed plumber)	280	Ea.	\$	1,700.00	\$ 476,000.00
LRE8	Remove & Replace Asphalt Pavement, including Cement-Stabilized Subgrade Preparation, GlasPave25, and two 1-1/2-inch layers of HMAC (Full-Width Street, 20-foot)	24,500	S.Y.	\$	74.00	\$ 1,813,000.00
F.M. 309	77 LIFT STATION NO. 1 IMPROVEMENTS					
LS1-01	Furnish & Install New Submersible Wastewater Pumps, including rails, brackets, discharge piping and appurtenances	2	Ea.	\$	55,000.00	\$ 110,000.00
LS1-02	Furnish & Install New Duplex Pump Control Panel w/ SS Enclosure and SCADA modifications	1	L.S.	\$	60,000.00	\$ 60,000.00

BIRKHOFF, HENDRICKS & CARTER, L.L.P. PROFESSIONAL ENGINEERS

Client: CITY OF ROCKWALL, TEXAS

Date: 29-Sep-21

Project: Little Buffalo Creek Trunk Sewer & LRE Sanitary Sewer

Conceptual Project Budget By: DBC

Project No. CntDev-Rockwall

ENGINEER'S OPINION OF CONSTRUCTION COST

Item No.	Description	Quantity	Unit		Price		Amount
General Project Description: - Proposed Little Buffalo Creek Trunk Sewer (approximately 4,700 linear feet (LF) 15-inch sanitary sewer) - Proposed Lake Rockwall Estates Sanitary Sewer Improvements (approximately 12,250 LF 8-inch sanitary sewer) - Proposed FM 3097 Lift Station No. 1 Improvements (upgrade to buildout capacity and expansion of site) - Proposed FM 3097 Lift Station No. 2 Improvements (upgrade to buildout capacity)							
LS1-03	Proposed Electrical Improvements to accommodate new pumps, including new starters, lighted weather shield, grounding, surge protection, conduit, and wiring	1	L.S.	\$	80,000.00	\$	80,000.00
	Temporary Sewage Bypass Pumping	1	L.S.	\$	20,000.00	\$	20,000.00
LS1-05	Remove & Replace Existing Security Fence w/ New 8-foot height Tubular Streel Fencing, including 12-foot wide double swing gate	130	L.F.	\$	170.00	\$	22,100.00
LS1-06	Allowance for Standby Generator Upgrades (Assumes 250 kW size)	1	L.S.	\$	300,000.00	\$	300,000.00
	Furnish & Install 8-inch thick Reinforced Concrete Pavement for Expanded Lift Station Site Area	100	S.Y	\$	106.00	\$	10,600.00
F.M. 309	7 LIFT STATION NO. 2 IMPROVEMENTS						
	Furnish & Install New Submersible Wastewater Pumps, including rails, brackets, discharge piping and appurtenances	1	Ea.	\$	45,000.00	\$	45,000.00
LS2-02	Furnish & Install New Duplex Pump Control Panel w/ SS Enclosure and SCADA modifications	1	L.S.	\$	50,000.00	\$	50,000.00
LS2-03	Proposed Electrical Improvements to accommodate new pumps, including new starters, lighted weather shield, grounding, surge protection, conduit, and wiring	1	L.S.	\$	60,000.00	\$	60,000.00
LS2-04	Allowance for Standby Generator Upgrades (Assumes 120 kW size)	1	L.S.	\$	225,000.00	\$	225,000.00
LS2-05	Temporary Sewage Bypass Pumping	1	L.S.	\$	20,000.00	\$	20,000.00
CENED	AL PROJECT ITEMS						
	Furnish Trench Safety Plan	1	L.S.	\$	3,000.00	\$	3,000.00
	Furnish, Install, Maintain and Remove Trench Safety Systems	15,100	L.F.	\$	2.00	\$	30,200.00
	Surface Restoration (Solid Sod or Hydromulch)	16,600	S.Y.	\$	12.00		199,200.00
	Furnish Erosion Control Plan	1	L.S.	\$	4,500.00	\$	4,500.00
GEN-05	Furnish, Install, Maintain & Remove Erosion Control Devices	9	Mo.	\$	3,500.00	\$	31,500.00
GEN-06	Furnish Traffic Control Plan	1	L.S.	\$	2,500.00	\$	2,500.00
GEN-07	Furnish, Install, Maintain and Remove Traffic Control Devices	9	Mo.	\$	4,500.00	\$	40,500.00
	Construction Subtotal:					\$	6,926,650
	Construction Contingency	20%				\$	1,385,330
	Construction Total:					\$	8,311,980

BIRKHOFF, HENDRICKS & CARTER, L.L.P. PROFESSIONAL ENGINEERS

Client: CITY OF ROCKWALL, TEXAS

Date: 29-Sep-21

Project: <u>Little Buffalo Creek Trunk Sewer & LRE Sanitary Sewer</u>

Conceptual Project Budget By: DBC

Project No. CntDev-Rockwall

ENGINEER'S OPINION OF CONSTRUCTION COST

Item No.	Description	Quantity	Unit		Price		Amount
General Project Description: - Proposed Little Buffalo Creek Trunk Sewer (approximately 4,700 linear feet (LF) 15-inch sanitary sewer) - Proposed Lake Rockwall Estates Sanitary Sewer Improvements (approximately 12,250 LF 8-inch sanitary sewer) - Proposed FM 3097 Lift Station No. 1 Improvements (upgrade to buildout capacity and expansion of site) - Proposed FM 3097 Lift Station No. 2 Improvements (upgrade to buildout capacity)							
	Professional Fees including: Engineering, Surveying, Bidding, Construction Admin, Geotech Evaluation, SUE, Land Rights Agent, Easement Document Preparation, & Record Drawings	9.0%					\$744,920
	Quality Control and Material Testing	2.5%				\$	207,800
	Land Rights Acquisition (20-ft Permanent Utility Easement)	3.0	Acres	\$	60,000.00	\$	180,000
	Project Total:					\$	9,444,700
					USE:	\$	9,500,000

STATE OF TEXAS

COUNTY OF ROCKWALL

PROFESSIONAL ENGINEERING SERVICES CONTRACT

This Agreement is made and entered into in Rockwall County, Texas, between City of Rockwall, Texas ("CITY"), a municipal corporation and political subdivision of the State of Texas, acting by and through its City Manager and Birkhoff, Hendricks and Carter, L.L.P., ("ENGINEER"), located at 11910 Greenville Avenue, Suite 600, Dallas, Texas, Engineers duly licensed and practicing under the laws of the State of Texas.

WHEREAS, CITY desires to engage Engineer as an independent contractor to render certain technical and professional services necessary for performing:

PROFESSIONAL ENGINEERING SERVICES for the <u>Little Buffalo Creek Trunk Sewer and Lake Rockwall Estates Sanitary Sewer Improvements</u> project.

NOW, THEREFORE, for and in consideration of the mutual covenants and agreements contained herein, the Parties hereby agree as follows:

1. Scope of Work

Engineer agrees to perform professional engineering services as specifically defined in this Contract as Attachment "A" and as authorized by CITY. Specifically, Engineer shall perform Professional services as requested by CITY and defined in Attachment "A".

The Parties by mutual agreement through contract amendments may provide for additional technical and professional services to be performed under the basic general terms and conditions of this Contract. CITY reserves the right to enter into another agreement with other engineering firms to provide the same or similar professional services during the term of this Contract for different projects.

2. <u>Compensation & Term of Agreement</u>

Cost for such services will be an amount not to exceed Seven Hundred Forty-Four Thousand Nine Hundred Twenty dollars and zero cents (\$744,920.00) and billed in accordance with the payment schedule provided in Attachment "B". Engineer is not authorized to perform any work beyond the limited not to exceed amount without authorized written approval by CITY.

The term of this Agreement shall commence upon execution of this agreement and follow the schedule described in Attachment "C". In the event of termination, Engineer will assist the CITY in arranging a smooth transition process. However, Engineer's obligation to provide services to the CITY will cease upon the effective date of termination, unless otherwise agreed in writing.

3. Method of Payment

CITY shall pay Engineer its fees based on the presentation by Engineer to CITY of a correct monthly statement for all the amounts earned under the Contract together with reasonable supporting documentation verifying the accuracy of the fees and expenses. CITY shall then pay Engineer its fee within thirty (30) days after presentation of the accurate monthly statement by Engineer to CITY. CITY is a State sales and use tax exempt political subdivision of the State of Texas. All records supporting payment shall be kept in the offices of Engineer for a period of not less than three (3) years and shall be made available to CITY for inspection, audit or copying upon reasonable request.

4. Engineer's Standard of Care

Engineer shall provide its services under this Contract with the same degree of care, skill and diligence as is ordinarily provided by a professional Engineer under similar circumstances for a similar project. Engineer represents that it has the capability, experience, available personnel, and means required to perform the services contemplated by this Contract. Services will be performed using personnel and equipment qualified and/or suitable to perform the work requested by the CITY. CITY retains the right to report to Engineer any unsatisfactory performance of Engineer personnel for appropriate corrective action. Engineer shall comply with applicable federal, state, and local laws in connection with any work performed hereunder.

Engineer will seek written CITY approval to accept any contract or perform any services for any person, entity, or business working on this project. CITY may waive this potential conflict, but such waiver is at CITY's sole discretion and its decision shall be final.

5. Ownership of Documents

As part of the total compensation which CITY has agreed to pay Engineer for the professional services to be rendered under this Contract, Engineer agrees that hard copies of all finished and unfinished documents, data, studies, surveys, drawings, specifications, field notes, maps, models, photographs, preliminary reports, reports, bid packet/construction contract documents/advertisement for bids incorporating any CITY standard provisions provided by Engineer, will remain the property of the CITY. Engineer will furnish CITY with paper and electronic copies, to the extent they are available, of all of the foregoing to facilitate coordination, however, ownership of the underlying work product shall remain the intellectual property of the Engineer. Engineer shall have the right to use such work products for Engineer's purposes. However, such documents are not intended to be suitable for reuse by CITY or others on extension of the Project or on any other project. Any reuse without the express written consent of the Engineer will be at reuser's sole risk and without liability or legal exposure to the Engineer, and CITY to the extent allowed by law, shall hold harmless the Engineer from all claims, damages, losses, expenses, and costs, including attorneys' fees arising out of or resulting from the reuse of said documents without the Engineer's consent. The granting of such consent will entitle the Engineer to further compensation at rates to be agreed upon by CITY and the Engineer. The above notwithstanding, Engineer shall retain all rights in its standard drawing details, designs, specifications, databases, computer software and any other proprietary and intellectual property information provided pursuant to this Contract, whether or not such proprietary information was modified during the course of providing the services.

6. Insurance

A. Engineer agrees to maintain Worker's Compensation and Employer's Liability Insurance to cover all of its own personnel engaged in performing services for CITY under this Contract in at least the following amounts:

Workmen's Compensation – Statutory Employer's Liability – \$100,000 Bodily Injury by Disease - \$500,000 (policy limits) Bodily Injury by Disease - \$100,000 (each employee)

B. Engineer also agrees to maintain Commercial General Liability, Business Automobile Liability, and Umbrella Liability Insurance covering claims against Engineer for damages resulting from bodily injury, death or property damages from accidents arising in the course of work performed under this Contract in not less than the following amounts:

\$2,000,000 General aggregate limit

\$1,000,000 each occurrence sub-limit for all bodily injury or property damage incurred all in one occurrence

\$1,000,000 each occurrence sub-limit for Personal Injury and Advertising

- C. Engineer shall add CITY, its City Council members and employees, as additional insureds on all required insurance policies, except worker's compensation, employer's liability and errors and omissions insurance. The Commercial General Liability Policy and Umbrella Liability Policy shall be of an "occurrence" type policy.
- D. Engineer shall furnish CITY with an Insurance Certificate on the date this Contract is executed and accepted by CITY, which confirms that all above required insurance policies are in full force and effect.
- E. Engineer agrees to maintain errors and omissions professional liability insurance in the amount of not less than one million dollars (\$1,000,000) annual aggregate, on a claims made basis, as long as reasonably available under standard policies.

7. INDEMNIFICATION

ENGINEER SHALL INDEMNIFY AND SAVE HARMLESS THE CITY AND ITS CITY COUNCIL MEMBERS AND EMPLOYEES FROM SUITS, ACTIONS, LOSSES, DAMAGES, CLAIMS, OR LIABILITY, INCLUDING WITHOUT LIMITING THE GENERALITY OF THE FOREGOING, ALL EXPENSES OF LITIGATION, COURT COSTS, AND REASONABLE ATTORNEY'S FEES FOR INJURY OR DEATH TO ANY PERSON, OR INJURY TO ANY PROPERTY, RECEIVED OR SUSTAINED BY ANY PERSON OR PERSONS OR PROPERTY, TO THE EXTENT CAUSED BY THE NEGLIGENT ACTS OF ENGINEER OR ITS AGENTS OR EMPLOYEES, IN THE EXECUTION OF PERFORMANCE OF THIS CONTRACT.

ENGINEER'S TOTAL LIABILITY TO CITY FOR ANY LOSS OR DAMAGES FROM CLAIMS ARISING OUT OF, OR IN CONNECTION WITH, THIS CONTRACT FROM ANY CAUSE INCLUDING ENGINEER'S STRICT LIABILITY, BREACH OF CONTRACT, OR PROFESSIONAL NEGLIGENCE, ERRORS AND OMISSIONS SHALL-NOT EXCEED ONE MILLION DOLLARS (\$1,000,000). NEITHER PARTY TO THIS AGREEMENT SHALL BE LIABLE TO THE OTHER PARTY OR ANY THIRD PARTY CLAIMING THROUGH THE OTHER RESPECTIVE PARTY, FOR ANY SPECIAL, INCIDENTAL, INDIRECT, PUNITIVE, LIQUIDATED, DELAY OR CONSEQUENTIAL DAMAGES OF ANY KIND INCLUDING BUT NOT LIMITED TO LOST PROFITS OR USE OF PROPERTY, FACILITIES OR RESOURCES, THAT MAY RESULT FROM THIS AGREEMENT, OR OUT OF ANY GOODS OR SERVICES FURNISHED HEREUNDER.

8. Addresses for Notices and Communications

CITY
Amy Williams, P.E.
Director of Public Works/City Engineer
City of Rockwall
385 S. Goliad Street
Rockwall, Texas 75087

ENGINEER
Derek B. Chaney, P.E., R.P.L.S.
Partner
Birkhoff, Hendricks & Carter, L.L.P.
11910 Greenville Ave., #600
Dallas, Texas 75243

All notices and communications under this Contract shall be mailed or delivered to **CITY** and **Engineer** at the above addresses.

9. Successors and Assigns

CITY and Engineer each binds itself and its successors, executors, administrators and assigns to the other parties of this Contract and to the successors, executors, administrators and assigns of such other parties, in respect to all covenants of this Contract. Except as noted in the first part of this Paragraph, neither CITY nor Engineer shall assign, sublet or transfer its interest in this Contract without the written consent of the other. Nothing herein shall be construed as creating any personal liability on the part of any officer, council member, employee or agent of any public body which is a party hereto.

10. Termination for Convenience of the Parties

Engineer and CITY may terminate this Contract for their convenience at any time by giving at least thirty (30) days notice in writing to each other. If the Contract is terminated by CITY and/or Engineer as provided herein, Engineer will be paid for the Work provided and expenses incurred up to the termination date, if such final compensation is approved by CITY, in its sole discretion. If this Contract is terminated due to the fault of Engineer, Paragraph 10 hereof, relative to Termination for Cause, shall apply.

11. Changes

CITY may, from time to time, request changes in the Scope of Work of Engineer to be performed hereunder. Such changes, including any increase or decrease in the amount of Engineer's compensation, or time for performance, which are mutually agreed upon by and between CITY and Engineer, shall be incorporated in written amendments to this Contract. Any subsequent contract amendments shall be executed by the City Manager or other authorized representative as designated by the City Manager or City Council.

Any alterations, additions or deletions to the terms of this Contract, including the scope of work, shall be by amendment **in writing** executed by both CITY and Engineer.

13. Reports and Information

Engineer, at such times and in such forms as **CITY** may reasonably require, and as specified in the Scope of Work or in additional Contract Amendments shall furnish **CITY** periodic reports pertaining to the Work or services undertaken pursuant to this Contract, the cost and obligations incurred, or to be incurred in connection therewith, and any other matter covered by this Contract.

14. Entire Agreement

This Contract and its Attachments and any future Contract Amendments constitute the entire agreement, and supersede all prior agreements and understandings between the parties concerning the subject matter of this Contract.

15. Waiver

The failure on the part of either party herein at any time to require the performance by the other party, of any portion of this Contract, shall not be deemed a waiver of, or in any way affect that party's rights to enforce such provision, or any other provision. Any waiver by any party herein of any provision hereof, shall not be taken or held to be a waiver of any other provision hereof, or any other breach hereof.

16. Severability

The invalidity or unenforceability of any provision of this Contract shall not affect the validity or enforceability of any other provision of this Contract.

17. Survival

Any and all representations, conditions and warranties made by Engineer under this Contract are of the essence of this Contract and shall survive the execution, delivery and termination of it.

18. Governing Powers and Law

Both Parties agree and understand that the City does not waive or surrender any of its governmental powers by execution of this Agreement. To that end, the parties further understand that this agreement shall not be considered a contract for goods or services under Texas Local Government Code, Section 271.151 and Contractor waives any right or entitlement granted said provisions. This Contract is governed by the laws of the State of Texas and all obligations of the parties under this Contract are performable in Rockwall County, Texas.

19. Attorney's Fees

If it is necessary for either Party herein to file a cause of action at law or in equity against the other Party due to: (a) a breach of this Contract by the other Party and/or (b) any intentional and/or negligent act or omission by the other Party arising out of this Contract, the non-breaching or non-negligent Party shall be entitled to reasonable attorney's fees and costs, and any necessary disbursements, in addition to any other relief to which it is legally entitled.

20. State or Federal Laws

This Contract is subject to all applicable federal and state laws, statutes, codes, and any applicable permits, ordinances, rules, orders and regulations of any local, state or federal government authority having or asserting jurisdiction, but nothing contained herein shall be construed as a waiver of any right to question or contest any such law, ordinance, order, rule or regulation in any forum having jurisdiction.

	EXECUTED in triplicate originals on this day of 2021	•
	BIRKHOFF, HENDRICKS & CARTER, L.L.P A Texas Limited Liability Partnership TPBE Firm No. 526 TBPLS Firm No. 100318-00	
	By: Name: Derek B. Chaney, P.E., R.P.L.S. Title: Partner	
	EXECUTED in triplicate originals on this day of 2	021.
ATTE	ST: City of Rockwall, Texas	
	Mary Smith City Manager	

ATTACHMENT "A"

Scope of Services

Little Buffalo Creek Trunk Sewer and Lake Rockwall Estates Sanitary Sewer Improvements

Project Description:

The City of Rockwall (City) desires to engage the services of Birkhoff, Hendricks and Carter, L.L.P. (Consultant) to provide engineering design, bidding, construction administration, surveying for easements and design, land rights acquisition, and geotechnical services for the following projects:

Little Buffalo Creek Trunk Sewer Improvements

The Little Buffalo Creek Trunk Sewer as shown by the City of Rockwall's 2018 Wastewater System Master Plan, is proposed to begin at the outfall of the proposed Lake Rockwall Estates (LRE) Sanitary Sewer Improvements, near the intersection of County Line Road and Renee Drive. The proposed improvements include approximately 4,700 linear feet (LF) of 15-inch diameter sanitary sewer, discharging into the City's existing F.M. 3097 No. 1 Lift Station.

Lake Rockwall Estates (LRE) Sanitary Sewer Improvements

The eastern portion of the Lake Rockwall Estates (LRE) subdivision is currently served by on-site sanitary sewer septic systems. The proposed LRE Sanitary Sewer Improvements include gravity sanitary sewers within the subdivision, allowing the existing services to be transferred from on-site septic systems to the City's wastewater collection system. The proposed sanitary sewer improvements are expected to be placed under the existing asphalt streets where feasible. The improvements include approximately 12,250 LF of proposed 8-inch diameter sanitary sewer, two hundred eighty (280) sanitary sewer service connections, including abandonment of septic tanks in-place on private property, and rehabilitation of the existing asphalt pavement.

F.M. 3097 No. 1 Lift Station Improvements

The Little Buffalo Creek Trunk Sewer is proposed to discharge into the existing F.M. 3097 No. 1 Lift Station. The existing lift station will be expanded to its buildout capacity of 4.3 million gallons per day (MGD) as shown by the City's 2019 Wastewater Master Plan. The scope of the design phase includes replacement of two existing submersible pumps, associated electrical and standby generator improvements, and site improvements. The site improvements are proposed to expand the footprint of the existing site to improve accessibility for operation and maintenance, including replacement of the perimeter fencing, widening of the existing concrete site pad, and acquisition of additional easement.

F.M. 3097 No. 2 Lift Station Improvements

The existing F.M. 3097 No. 2 Lift Station is located downstream of the F.M. 3097 No. 1 Lift Station. The existing lift station will be expanded to its buildout capacity of 5.6 million gallons per day (MGD) as shown by the City's 2019 Wastewater Master Plan. One of the pumps was upgraded to buildout capacity in 2020, and the scope of the design includes replacement of the second existing submersible pump and associated electrical and standby generator improvements.

A project location map identifying each project is attached at the end of this Exhibit A.

BASIC SERVICES

1. Preliminary Engineering

- 1.1. Project Management
 - 1.1.1. Conduct project kickoff meeting with Consultant's Project Manager and City Staff.
 - 1.1.2. Prepare and send Project Status Update (PSU) to City's Project Manager on monthly basis. PSU will summarize work completed in previous period, work in process and/or anticipated to be completed in next period, actions or information needed from City, and a Project schedule update. PSU will be attached to the monthly invoice.
 - 1.1.3. Prepare and submit project schedule to city staff.

1.2. Preliminary Engineering

- 1.2.1. Obtain available construction record drawings for the LRE subdivision from the City. Research and obtain additional construction record drawings if needed.
- 1.2.2. Prepare a preliminary base map for using the Rockwall Central Appraisal District Parcels, the City's ArcGIS Utility Maps, Aerial Imagery (to be provided by the City), and 2-foot LIDAR Contours (to be provided by the City). The preliminary base map will be the basis for the route studies and preliminary engineering evaluations further described in this section. No topographic field surveying will be completed during the Preliminary Engineering phase.
- 1.2.3. Review the most current update to the City of Rockwall Wastewater System Master Plan and associated hydraulic model (maintained by the Consultant) to confirm required conveyance capacity for proposed Little Buffalo Creek Trunk Sewer.
- 1.2.4. Conduct review of TCEQ requirements and procedures for removal of existing septic system tanks and equipment. Develop scope of work required to meet the TCEQ requirements and estimate the associated cost to complete the work.
- 1.2.5. Conduct route study for the proposed Little Buffalo Creek Trunk Sewer.
 - a) Establish preliminary horizontal alignments for up to two route options for the proposed trunk sewer improvements.
 - b) Considerations to include existing topography (contours), the proximity of the Soil Conservation Lake, and comparison of options for proposed crossing of Little Buffalo Creek, including replacement of the existing 12-inch sanitary sewer located along F.M. 3097 with a new 15-inch sanitary sewer or crossing of Little Buffalo Creek with a new 15-inch sanitary sewer adjacent to and north of the existing F.M. 3097 No. 1 Lift Station site.
 - c) Identify and address major challenges associated with each route.
 - d) Determine expected easement acquisition requirements for each route.
 - e) Prepare route study exhibits plotted at a scale of not less than 1" = 100' showing parcel lines, preliminary trunk sewer alignments, existing utilities, and expected easement requirements.
 - f) Formulate conceptual project budgets for each route.
- 1.2.6. Conduct conceptual cost-comparison analysis for the proposed LRE Sanitary Sewer Improvements. Two options for general layout/configuration of the improvements will be considered.

- a) Options are expected to include placement of sanitary sewer system under the existing asphalt street pavement and placement within the existing parkway (between edge of street and right-of-way (ROW).
- b) Conceptual layout of proposed sanitary sewer system will consider existing topography (contours), available ROW and easements, and potential conflicts with existing above ground (e.g., buildings) and below ground (e.g., existing water line) improvements.
- c) Identify and address major challenges associated with each option.
- d) Determine expected easement acquisition requirements.
- e) Prepare exhibits plotted at a scale of not less than 1" = 100' showing parcel lines, preliminary sanitary sewer alignments, existing utilities, and expected easement requirements.
- f) Formulate conceptual project budgets for each option.
- 1.2.7. Conduct preliminary engineering evaluation for the F.M. 3097 No. 1 Lift Station Improvements
 - a) Review existing and future land use within lift station service area and confirm projected buildout design flow to be used in sizing of proposed firm pumping design capacity.
 - b) Conduct one site visit to observe existing conditions.
 - c) Finalize selection of two new pumps and determine any associated modifications needed to the existing electrical and standby generator systems.
 - d) Prepare preliminary layout exhibit showing proposed site improvements including expansion for existing concrete pavement, driveway, and perimeter fencing.
 - e) Determine expected easement acquisition requirements.
 - f) Formulate conceptual project budget.
- 1.2.8. Conduct preliminary engineering evaluation for the F.M. 3097 No. 2 Lift Station Improvements
 - a) Review existing and future land use within lift station service area and confirm projected buildout design flow to be used in sizing of proposed firm pumping design capacity.
 - b) Conduct one site visit to observe existing conditions (to be combined with site visit for FM 3097 No. 1 Lift Station).
 - c) Finalize selection of one new pump and determine any associated modifications needed to the existing electrical and standby generator systems.
 - d) Formulate conceptual project budget.
- 1.2.9. Prepare preliminary engineering report summarizing the findings from Little Buffalo Creek Trunk Sewer route study, LRE Sanitary Sewer System cost-comparison analysis and preliminary evaluation of FM. 3097 Lift Station No. 1 and No. 2 improvements. The letter report will include route and lift station layout exhibits, project budgets, and recommendations for proposed improvements.
- 1.2.10. Submit the preliminary engineering report to the City for review in electronic PDF format.
- 1.2.11. Meet with the City virtually or in-person to review and discuss the preliminary engineering report.
- 1.2.12. Incorporate the City comments, finalize and submit the preliminary engineering report to the City in electronic PDF format.

- 1.2.13. Coordinate with the City staff to have public works pothole the existing water lines in the LRE subdivision. If necessary, coordinate SUE/Potholing at key utility crossings to be performed by the Consultant's sub-contractor.
- 1.2.14. Establish preliminary horizontal alignments (no vertical profiles) for the proposed trunk sewer and sanitary sewer improvements. Efforts will be made to utilize existing City of Rockwall permanent utility easements, or ROW. For areas where use of existing easements or ROW is not feasible, a proposed permanent utility easement will be recommended.
- 1.2.15. Prepare preliminary plans showing proposed preliminary alignments (no profiles) for each project location. Plans will be prepared at a scale of no less than 1"=40'.
- 1.2.16. Prepare proposed site plans for the F.M. 3097 No. 1 and No. 2 Lift Station improvements.
- 1.2.17. Update necessary land rights acquisition based on preliminary alignments for proposed improvements.
- 1.2.18. Coordinate layout of the proposed LRE sanitary sewer improvements with the alignment for proposed 16-inch water line improvements along Renee Drive, which is included in the design scope of the Mims Elevated Storage Tank and Offsite Water Line project (by BHC).
- 1.2.19. Update the engineer's opinion of probable construction cost based on the preliminary alignments and lift station improvements.
- 1.2.20. Update the project schedule, including design phase, land rights acquisition (by City), bidding and construction phases.
- 1.2.21. Submit preliminary plans and engineer's opinion of probable construction cost to the City for review. The submittal shall include two (2) half size copies and an electronic PDF copy.
- 1.2.22. Attend a meeting with City staff to review preliminary plans.
- 1.2.23. Address or provide response to comments from the City's review of preliminary plans.
- 1.2.24. If necessary, assist with City with coordination of the proposed improvements and necessary land rights in vicinity of Wallace Lake, which is part of the NRCS Lakes Kaufman Van Zandt Soil Water Conservation District #505. Including preparation of permit application for proposed improvements in vicinity of the NRCS property (if required).
- 1.2.25. If necessary, attend one meeting with the city and USACE Staff to review the City's proposed improvements.

2. Final Design

- 2.1. Project Management
- 2.1.1. Conduct progress meetings at 60% and 90% completion to monitor the development of the project regarding project status, coordination issues and discuss City review comments of the plans.
- 2.1.2. Prepare and send PSU to City's Project Manager on monthly basis via progress report attached to monthly invoices. PSU will summarize work completed in previous period, work in progress and/or anticipated to be completed in next period, actions or information needed from City, and a project schedule update.
- 2.1.3. Conduct up to two (2) project site visits.

2.2. Submittals

- 2.2.1. Submit 60%, 90% and 100% progress submittals to the City for review and comment. The following will be required for each submittal:
 - (a) Construction Plans
 - i. Two (2) Full Size copies 22-inch x 34-inch on bond paper
 - ii. Two (2) Half Size copies 11-inch x 17-inch on bond paper
 - iii. Electronic PDF copy
 - iv. Electronic PDF copy- Scanned City comments previous submittal
 - (b) Engineer's Opinion of Probable Construction Cost
 - i. Two (2) Copies and electronic PDF copy
 - (c) 90% and 100% Project Specifications and Bidding Documents
 - i. Two (2) Copies and electronic PDF copy (PDF only for 100%)

2.3. Construction Plans

- (a) Each plan sheet in the construction plans set will conform to the Engineering Drawing Requirements set forth in the City of Rockwall's Standards of Design and Construction.
- (b) Two separate construction plan sets will be prepared. One plan set will include the Little Buffalo Creek Trunk Sewer and LRE Sanitary Sewer Improvements, and the second plan set will include the FM 3097 Lift Station No. 1 and No. 2 Improvements.
- (c) Plan sheets will include additional documentation, notation, and clarification required by the City's Project Manager.
- (d) Each stage of the construction plan review process will address City comments from previous submittals.
- (e) Following is a table of the required construction plan sheets and at which submittals they are required.

Plan Sheets	60%	90%	100%
Cover Sheet w/ Location Map and Sheet Index	X	X	X
General Notes Sheet	X	X	X
Horizontal/Vertical Coordinate Control Sheets (1"=40' scale)	X	X	X
Erosion Control Plans (1"=40' scale)		X	X
Trunk Sewer Plan/Profiles (1"=20"H, 1'=5"V scale)	X	X	X
Sanitary Sewer Plan/Profiles (1"=20"H, 1'=5"V scale)	X	X	X
Lift Station Site Plans	X	X	X
Lift Station Sections (Wet Well/Pumps)		X	X
Lift Station Electrical/Generator Plans and Electrical Details		X	X
Surface Restoration Plan (1"=40' scale)		X	X
Construction Sequencing & Access Plan (no greater than 1"=100'scale)		X	X
Construction Details		X	X

- (f) Prepare plan-profile sheets for the Little Buffalo Creek Trunk Sewer improvements at a scale of not less than 1"= 40' on 11"x17" sheet size.
- (g) Prepare plan-profile sheets for the LRE Sanitary Sewer improvements at a scale of not less than 1"= 40' on 11"x17" sheet size.
- (h) Show approximate horizontal and vertical location of utility crossings along the proposed alignment from record drawings and field surveys of manholes.
- (i) Identify existing sanitary sewer cleanouts and service lines to be transferred to proposed sanitary sewer.
- (j) Develop and prepare temporary sewage bypass plan and requirements for bypassing of lift station flows during construction of proposed lift station improvements. Provide conceptual layout of proposed bypass plan, including determination of bypass flow amounts, suction, and discharge locations. Bypass plan will be shown at a scale of not less than 1"=100' on 11"x17" sheet size.
- (k) Review FEMA flood plain mapping to determine approximate elevation of 100-year floodplain along the route. If necessary, design improvements to set proposed manhole rim elevations above flood plain elevation and/or provide sealed manholes with venting at TCEQ required spacing.
- (l) Design vertical profile of proposed trunk sewer and sanitary sewer improvements.
- (m) Design connections of proposed sanitary sewer to the existing wastewater collection system.
- (n) Prepare existing and proposed site plans for F.M. 3097 No. 1 and No. 2 Lift Station improvements.
- (o) Prepare proposed plan and section views of wet well showing proposed pumps, rails, floats and associated improvements for the F.M. 3097 No. 1 and No. 2 Lift Stations.
- (p) Prepare electrical and generator improvement drawings for the proposed F.M. 3097 No. 1 and No. 2 Lift Stations improvements. Electrical drawings shall include:
 - i. One Line Diagrams
 - ii. Motor Control Center Sections
 - iii. Electrical Schedules
 - iv. Control Schematics
 - v. Lift Station Electrical Room Plan
 - vi. Control Block Diagram

vii. Electrical Standard Details Related to Project

- (q) Prepare construction sequencing and access plans.
- (r) Prepare erosion control plans.
- (s) Prepare surface restoration plan to identify required replacement limits of pavement, sidewalk, driveway, and revegetation.
- (t) Prepare typical section for proposed asphalt street full-depth reclamation improvements for LRE sanitary sewer improvements. Asphalt rehabilitation work to be full-width of street (approximately 20-feet), and will include cement stabilized subgrade preparation, a 1-½"HMAC base layer, GlasPave25 paving mat, and a 1-½" HMAC surface course.
- (u) Select applicable City standard construction details and incorporate into the plans. Prepare additional details as required.
- (v) Complete internal QA/QC review of the 60%, 90% and 100% plans, and provide response or address internal and city review comments.

2.3 Franchise Utility Coordination

- (a) Obtain list of franchise utility contacts from the city. (60%)
- (b) Provide electronic PDF set of preliminary construction plans adequate for franchise utility relocation via email to each franchise utility for their review. Request each franchise utility to mark up the plans to show the size, type and location of their existing and proposed utilities. (60%)
- (c) If required, attend up to two (2) franchise utility coordination meetings hosted by the city.
- (d) Notify the city if franchise utility relocations are required. (90%)
- (e) Conduct coordination with the franchise utilities if any relocations are required. (90%)

2.4 Specifications/Construction Contracts (90%)

Two separate sets of project specifications and contract documents will be prepared. One set will include the Little Buffalo Creek Trunk Sewer and LRE Sanitary Sewer Improvements, and the second set will include the FM 3097 Lift Station No. 1 and No. 2 Improvements.

Prepare general notes, specifications, and bidding documents in accordance with City of Rockwall requirements. Identify and prepare special specifications and/or special provisions applicable to the project. Prepare proposal and bid schedule of applicable items.

2.4.1 Contract documents will include the following:

- (a) City of Rockwall standard construction contract forms
- (b) Notice to bidders
- (c) Special instructions to bidders
- (d) Bid Schedule (Bid-Tab) Electronic for Bidding
- (e) Standard construction contract
- (f) Performance bond
- (g) Payment bond
- (h) Maintenance bond
- (i) Certificate of insurance
- (j) General conditions
- (k) Special conditions
- (1) Technical specifications
- (m) Bid Item Descriptions
- (n) Permits for work as may be required from the USACE

- 2.6 Engineer's Opinion of Probable Construction Cost (60%, 90% and 100%)
 Generate tabulation of proposed quantities of work and formulate an engineer's opinion of probable construction cost based on historic bidding data of similar projects.
- 2.7 Consultant to coordinate with NRCS on items related to the project crossing or being adjacent to the NRCS Wallace Lake facilities or property. If necessary, provide one construction plan submittal at 60% completion and assist city with one permit submittal if required.

3. Bidding Phase

Two separate bid packages will be assembled, one will include the Little Buffalo Creek Trunk Sewer and LRE Sanitary Sewer Improvements, and the other will include the FM 3097 Lift Station No. 1 and No. 2 Improvements. The two bid packages are expected to be advertised, opened, and awarded in succession.

- 3.1. Furnish the City with one 11-inch x 17-inch set of final construction plans, and one set of final Bidding Documents and Specifications for use during the bidding phase. Documents shall also be provided to the City in electronic PDF format.
- 3.2. City will be responsible for advertisement of the project in the local newspaper.
- 3.3. Consultant will upload a PDF version of the plans and specifications to the project bidding distribution site CivCast. Consultant will manage the project for the City on CivCast, which will include setting up project, payment of fees, document upload, and issuing of addendum(s).
- 3.4. Attend the pre-bid meeting at City Hall.
- 3.5. Consultant will respond to contractor questions submitted via phone call and email correspondence only. Consultant will provide design clarifications in addenda format, sealed, signed, and dated. The Consultant will upload the addenda to CivCast. All addenda will be posted a minimum of 48-hours before the bid opening.
- 3.6. Attend the Bid Opening at City Hall.
- 3.7. Consultant shall complete tabulation of bids, checking for mathematical errors and unbalanced bids. Original bid documents to be returned to the City after tabulation.
- 3.8. Provide bid tabulation, in PDF format, to City via email and to Contractors who submitted bids via CivCast.
- 3.9. Obtain experience record and references from the apparent low bidder. Check references of apparent low bidder. Formulate opinion from information received and provide a letter of recommendation to the City for award of a construction contract.
- 3.10. After award of contract by the City, Return Bid Bonds to their respective bidders.
- 3.11. Assemble and prepare five (5) sets of construction contract documents between the City and the contractor and facilitate execution of all sets by both parties.

4. Construction Administration Phase

- 4.1 Conform construction plans and project specifications to addendums.
- 4.2 Pre-Construction Meeting: Prepare for and attend the Pre-Construction Meeting prior to commencement of Work at the Site. Consultant to provide the following quantities of plans and specifications for distribution at the Pre-Construction Meeting.
 - a) Half-size plans (11-inch x 17-inch) plans (15 Total)
 - 7 City (File, Engr. Dept. PM, Inspector, Sub-Inspector, Water, Wastewater, Streets/Drainage)
 - 4 Franchise Utility Company Reps. (AT&T, Atmos, TXU/ONCOR, Charter)
 - 3 Contractor/Sub-contractors
 - 1 Geotech/Materials Testing Lab
 - b) Full-size plans (24-inch x 36-inch) plans (5 Total)
 - 2 City (File and Inspector)
 - 3 Contractor/Subcontractors
 - c) Specification Books (7 Total)
 - 3 City (Engr. PM, Inspector, Sub Inspector)
 - 3 Contractor/Subcontractors
 - 1 Geotech/Materials Testing Lab
 - d) Plan Set "Approved for Construction" on CD.
- 4.3 Attend on-site construction observation meetings to observe progress, clarify design concepts and/or assist with solutions needed to overcome obstacles in construction (as applicable to scope of work) or to study and evaluate possible practical alternative solutions. Six (6) site visits are included in the budget.
- 4.4 When requested by the city, provide a memo of the site visit observations to the city.
- 4.5 Clarifications and Interpretations. Issue clarifications and interpretations of the Contract documents to City as appropriate. Field Orders authorizing variations from the requirements of the Contract Documents will be made by City from clarifications and interpretations made by the Consultant.
- 4.6 Shop Drawings and Samples. Review and take appropriate action in respect to Shop Drawings and Samples and other data which Contractor is required to Submit. Review of shop drawings will be completed by review of electronic PDF files provided by the Contractor. Consultant review and appropriate action will not extend to means, methods, techniques, equipment choice and usage, sequences, schedules, or procedures of construction or to related safety precautions and programs. Such appropriate action of the Consultant is limited to the following:
 - (a) No exceptions taken,
 - (b) Revise and resubmit,
 - (c) Make corrections noted, and
 - (d) Rejected.
- 4.7 Substitutes and "or-equal". Evaluate and determine the acceptability of substitute or "or-equal" materials and equipment proposed by Contractor in accordance with the Contract documents, but subject to the provisions of applicable standards of state or local government entities. "Or-equal" acceptance by the Consultant will only be provided if the Consultant has experience with the substitution.
- 4.8 Limitation of Responsibilities. The Consultant shall not be responsible for the acts or omissions of any Contractor, or of any of their subcontractors, suppliers, or of any other individual or entity performing or furnishing the Work.
- 4.9 Construction Walk Through. Consultant shall be present at the City's construction walk through and will prepare a "punch/checklist" for the contractor to use to achieve final project acceptance.

ADDITIONAL SERVICES

The following scope items defined as additional services are those anticipated to be necessary to facilitate design of the project. These services will be performed on an as-need basis and invoiced based on effort and expenses incurred.

5. Design and Property Surveys

- 5.1 Consultant will prepare and send a "Request for Right of Entry for Surveying" and "Start of Engineering Design Notice" documents to property owners immediately adjacent to the proposed project route or improvements via regular U.S. Postal Service or Lonestar Overnight delivery service. Right of Entry for Surveying to be sent at time of acquiring easements. Templates for documents and information for property owners will be provided by the City.
 - 5.2 Consultant will submit request to Texas 811 for location of franchise utilities.
 - 5.3 Consultant shall submit request for location of City Utilities by calling City Service Center at 972-771-7730.
 - 5.4 Design and Property Surveys
 - 5.4.1 Establish horizontal control points and temporary vertical control benchmarks in the vicinity of the proposed improvements.
 - 5.4.2 Perform field survey to identify and tie the horizontal and vertical location of relevant topographic elements. The field survey shall include, but is not limited to the following:
 - (a) Property boundary corner monumentation (that can be located)
 - (b) Limited survey of Wallace Lake, including the Dam and Spillway, if accessible.
 - (c) Sanitary sewer manholes (including measurement to pipe flow line)
 - (d) Pavement, driveways, curbs, sidewalks, barrier free ramps, and signs.
 - (e) Storm sewer inlets, culverts, manholes, junction boxes and headwalls (including culvert sizes and flow line elevations)
 - (f) Top of bank, toe of bank and flow line of drainage channels/tributary.
 - (g) Utility vaults, water valves, water meters, wastewater cleanouts, sprinkler heads, utility poles, utility markers, and City and franchise utilities and markings
 - (h) Trees, including species and caliper (2-inch caliper and larger)
 - (i) Landscape features, including planters, shrubs, rocks and borders
 - (i) Buildings and permanent structures
 - (k) Retaining walls, fences and screening walls (including material type)
 - 5.5 Perform up to one site visit for the purposes of reviewing the results of field survey and determining the need for additional surveys.

6. Easement Plat and Field Note Description Preparation

- 6.1 Conduct Property Research using Rockwall County records
 - a) Determine ownership and deed filing information for parcels along the proposed menopausal alignments using Rockwall County Appraisal District records.
 - b) Obtain plat information from County records or as provided by the City.
 - c) Gather existing deeds, right-of-way (ROW) and easement information from Rockwall County records, and other records provided by the city.
- 6.2 Prepare easement documents (metes and bounds description and graphic exhibits) for proposed permanent utility easements and temporary construction easements as required by the project. The temporary construction easements shall be included on the same easement documents as the permanent utility easement. A budget for preparation of eighteen (18) easement plat and field notes is included.

- 6.3 Consultant shall obtain an Abstract of Title report from a land title company and provide the City with the report for each property requiring a permanent easement. This report will be needed to verify ownership and any encumbrances (e.g., deeds of trust, unpaid tax liens, mechanic's liens, etc.) on the property that might affect the landowner's rights to grant the proposed easement to the City. A budget is included to secure and provide title reports for eighteen (18) parcels. The City Attorney will draft the front-end language of easement documents. The easement will be filed by the City at the County.
- 6.4 Individual parcel easement documents shall be prepared on 8.5-inch x 11-inch paper size, and both an electronic PDF copy and two (2) set of originals sealed, dated, and signed by a Registered Professional Land Surveyor shall be provided to the City.
 - 6.4.1 Graphic exhibits shall contain the following:
 - (a) Parcel number
 - (b) Area required
 - (c) Area remaining
 - (d) Legal description
 - (e) Current owner
 - (f) Any existing platted easements or easements filed by separate instrument including easements provided by utility companies.
 - (g) All physical features
 - 6.4.2 Metes and bounds descriptions of the easement parcel will be prepared and provided on a separate sheet from the graphic exhibit, and each type of easement shall be described separately.
- 6.5 The Consultant shall provide easement plat and field notes to the City and the assigned Land Rights Acquisition Agent.

7. Land Rights Acquisition Agent Services

- 7.1. Land Rights Acquisition Services shall be provided by a sub-consultant to be named later and approved by the City of Rockwall prior to commencing. General scope of services includes required contact and correspondence with property owners in which land rights are to be secured; appraisals as required, and acquisition of land rights necessary to support the projects herein including obtaining final signatures and filing documents for record with the County. The scope of services includes land rights acquisition from eighteen (18) separate parcels of land for permanent and temporary construction easements.
- 7.2. This scope of service specifically excludes legal consultation and legal fees; and testimony at condemnation hearings and/or any further testimony as be required by the legal process.

8. Subsurface Utility Exploration (SUE) – Level A

8.1. If the project requirements dictate, SUE Quality Level A will be performed to identify the horizontal location and depth of the existing utilities. A budget for six (6) SUE locates is included.

9. Geotechnical Evaluation

9.1. The Consultant shall coordinate with a geotechnical services sub-consultant to provide a geotechnical evaluation. The evaluation will include four (4) soil borings collected from the project site, which will be analyzed to provide soil profile logs summarizing the subsurface soil properties. Results to be provided via written report prepared by the sub-consultant and including in the project specifications for consideration of prospective bidders.

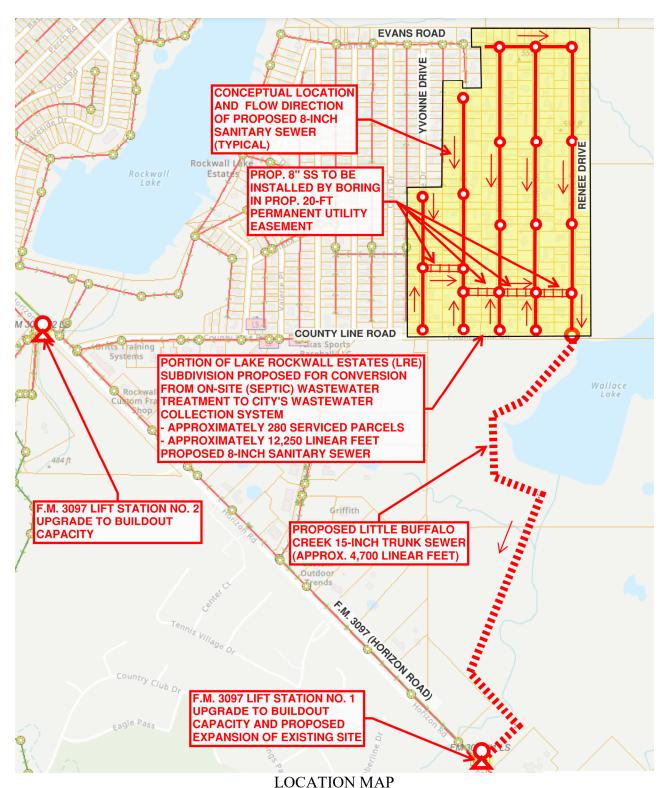
10. Design for Standby Generator Upgrades

Design allowance for upgrade of the existing standby generator for the FM 3097 Lift Station No. 1 and FM 3097 Lift Station No. 2 if required to support increased buildout pump and motor requirements. Determination of need for generator upgrades, if necessary, will be completed during preliminary engineering phase. If needed, the scope of work for design of standby generator upgrades will include:

- 10.1. Size standby generator to operate electrical loads during a power outage. Work with generator manufacturers to confirm sizing and operation with automatic transfer switch.
- 10.2. Size generator day tank to provide for 8 hours of fuel supply.
- 10.3. Based on the City's Sound Ordinance requirement and input from City Staff, specify sound attenuating enclosure.
- 10.4. Size automatic transfer switch, load bank, utility disconnect, generator controls, raceways, and cable system.
- 10.5. Design reinforced concrete foundation pads for generator and load bank.
- 10.6. Layout location for standby generator, load bank and electrical improvements. Design site improvements as required to facilitate the generator and load bank.

11. Construction Record Drawing Preparation

- 11.1. Consultant shall prepare project "Record Drawings" based on information provided by the Contractor, and/or City as to the actual field placement of the work, including any changes or deletions. All documented field changes and revisions provided shall be shown and noted in the revision block. Revisions shall be drawn using accepted drafting standards and shall be clear and legible. Line work and notes related to work deleted or changed shall be omitted from the Record Drawing. Record drawings shall be sealed, dated and signed by the Engineer of Record in accordance with the Texas Board of Professional Engineers Policy Advisory Opinion Regarding Record Drawings.
- 11.2. Consultant shall provide the following deliverables:
 - (a) Electronic copy of the record drawings shall be submitted on CD/DVD or flash drive in the following formats.
 - i. AutoCAD (.dwg) format
 - ii. Portable Document File (PDF) 400 dpi (min) (22-inch x 34-inch paper size)
 - (b) If applicable, an electronic copy of geotechnical reports, survey data, photographs, and exhibits used for the project, in .PDF or jpg format.
 - (c) Electronic copy of project specifications in Microsoft Word (.doc) and PDF format.



ATTACHMENT "B"

Payment Schedule

Compensation for Basic Services in Tasks 1-4 shall be on a lump sum basis. The tabulation below establishes the not to exceed amount for each category of contract service:

	<u>Task</u>	Fee Amount
	BASIC SERVICES	
1	Preliminary Engineering	\$85,300.00
2	Final Design Phase	\$272,300.00
3	Bidding Phase	\$16,600.00
4	Construction Administration Phase	\$58,600.00
	Basic Services Subtotal:	\$432,800.00
basis Field equi	appensation for additional services under Tasks 5-11 shall be on an hourly sof salary cost times a multiplier of 2.45 for time expended on the task. It survey crew shall be based on \$175.00 per hour, inclusive of all pment rentals and software licensing; plus, mileage charge at the IRS plished rate. Expenses shall be at invoice cost times a multiplier of 1.15.	
	ADDITIONAL SERVICES	
5	Design and Property Surveys	\$49,300.00
6	Easement Plat and Field Note Preparation	\$66,400.00
7	Land Rights Acquisition Agent Services	\$62,900.00
8	Subsurface Utility Exploration (SUE)	\$9,100.00
9	Geotechnical Evaluation	\$9,900.00
10	Design for Standby Generator Upgrades	\$40,000.00
11	Construction Record Drawing Preparation	\$6,800.00
	Additional Services Subtotal:	\$244,400.00
	ENGINEERING SERVICES CONTINGENCY**(To be 10% of Services)	\$67,720.00
	**(This service is a miscellaneous amount to be used at the discretion of the City for additional Services outside of the scope of the contract. This item will be controlled by the City and will only be used if the City chooses. The Engineer has no right or guarantee to the use of this Contingency)	
	Project Total:	\$744,920.00

Fees that are Lump Sum for each task and will be invoiced monthly based upon the overall percentage of services performed.

ATTACHMENT "C"

Project Schedule

Notice to Proceed (NTP)	November 2021
Submit Preliminary Engineering Report	February 2022
Complete Field Surveys	March 2022
Submit Prelim Alignment/Site Plans	April 2022
Submit 60% Preliminary Plans	August 2022
Submit 90% Preliminary Plans & Specifications	November 2022
Submit 100% Final Plans & Specifications	January 2023
Advertise Project for Bids	January 2023
Construction Contract Award	February 2023
Construction (Assumes 365 Calendar Days)	March 2023 – March 2024

ATTACHMENT "D"

Sub-Consultants

The Sub-Consultants anticipated for the work included in the scope of services for this project are as follows.

Land Rights Acquisition Agent: Whitman Land Group, LLC

Matthew Whitman, President

1910 Pacific Avenue, Suite 2000, Dallas, TX 75201

Direct: 972-979-2350 Office: 972-318-9688

matthew@whitmanlandgroup.com

Subsurface Utility Exploration: To be Determined

Geotechnical Evaluation: Henley-Johnson and Associates, Inc.

James F. Phipps, P.E. 1 Vice President 235 Morgan Avenue Dallas, Texas 75203 Office: 214-941-3808 l, Cell: 214-536-0212

jphipps@hja-eng.com



MEMORANDUM

TO: Mary Smith, City Manager

Joey Boyd, Assistant City Manager

FROM: Travis Sales, Parks, Recreation and Animal Services Director

DATE: April 18, 2022

SUBJECT: 2022 Founders Day Festival

The 2022 City of Rockwall Founders Day will be held at Harry Myers Park on Saturday, May 21st beginning at 10:00am and concluding around 9:00pm.

This year our main stage entertainment will open with Chris Colston from 4:00 – 5:30pm, and then supporting our headliner we have Jason Boland and the Stragglers from 6:00 – 7:30pm, and we finish the evening with our headliner Kevin Fowler from 8:00 – 9:30pm. These talented artists are sure to provide high quality entertainment and performances to our Rockwall residents.

In 2014, the City Council amended sec. 30-2, Regulated Activities in Parks which permitted the possession and consumption of alcohol in Harry Myers Park for City-sponsored events as designated by the City Council. Since Founders Day Festival was held on the Square for eight years prior to the 2014 festival, patrons have been permitted to bring their own alcoholic beverages to the festival. When the venue location changed in 2014, the City Council has considered this matter each year as to whether or not to allow alcohol in Myers Park on the day of the festival.

With the 2022 festival just a few weeks away, the City Council has the discretion to designate the event as a City-sponsored event where the possession and consumption of alcohol would be permitted. The designation must be granted annually and expires at the conclusion of the event and can be limited to all or a portion of Harry Myers Park. As with all previous Founders Day Festivals, coordination and planning is already underway with the Rockwall Police Department and the Rockwall Fire Department.

Discuss and consider granting permission for an alcohol waiver associated with the city's May 21, 2022 Founders Day Festival at Harry Myers Park in accordance with Chapter 30, Article I, Sec. 30-2, "Regulated Activities in Parks" of the Code of Ordinances, and take any action necessary.



MEMORANDUM

TO: Honorable Mayor and City Council Members

FROM: Kristy Teague, City Secretary/Asst. to the City Manager

DATE: April 14, 2022

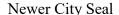
SUBJECT: Adoption of an Official "City Seal"

At the February 22, 2022 meeting, Council authorized the City Manager to enter into a contract with a vendor (Kofile) who is working on a large project to preserve and scan in old, historic, city documents (prior to 1950, with some dating back as far as the 1800's). As part of this project, the vendor has asked the City to identify what it would like 'inscribed' (in 'gold foil lettering') on the front of each new book.

Staff has discussed this internally and does not believe it would be appropriate or make sense to affix the current (or past) city 'logo' to the front of the books, since Lake Ray Hubbard (symbolic within the sailboat contained as part of the city's logo) did not even exist in Rockwall back in 'historic' times. In lieu of the city logo, we feel it will be most appropriate to affix the "official city seal" to the front of the newly preserved, historic books.

In looking into this possibility, staff discovered that two different city seals have been utilized on past official records (i.e. resolutions, minutes, ordinances, etc.) of the City. The one that has been utilized in more recent years is shown on the left below. This one has been identified on documents from about 1990's to present. The one that has been found on much older, city documents is shown on the right below. This one (with star in the center) has been identified on much older documents (1970's and prior).







Older City Seal

I have searched old city records but have been unable to locate any indication that the Rockwall City Council has ever formally adopted an 'official city seal.' In addition, City Attorney Frank Garza has checked with the TX Secretary of State's

Office and has confirmed that the City of Rockwall does not have an official city seal on file with the state either.

Therefore, staff is asking Council to consider formally adopting one of the 'seals' above as the official seal for our City. Thereafter, if the Council so desires, staff will work with Mr. Garza's office to get our official city seal formally designated and filed with the TX Secretary of State's Office.

Staff is available to answer any questions you may have.